

BROWNFIELD CLEANUP PROGRAM (BCP) APPLICATION TO AMEND BROWNFIELD CLEANUP AGREEMENT AND AMENDMENT

PART I. BROWNFIELD CLEANUP AGREEMENT AMENDMENT APPLICATION

1. Check the appropriate box(es) below based on the nature of the amendment modification requested:
Amendment to modify the existing BCA: [check one or more boxes below]
 ✓ Add applicant(s) ☐ Substitute applicant(s) ☐ Remove applicant(s) ☐ Change in Name of applicant(s)
Amendment to reflect a transfer of title to all or part of the brownfield site
1a. A copy of the recorded deed must be provided. Is this attached? ☑ Yes ☐ No1b. ☑ Change in ownership ☑ Additional owner (such as a beneficial owner)
If yes, pursuant to 6 NYCRR Part 375-1.11(d), a Change of Use form should have been previously submitted. If not, please submit this form with this Amendment. See http://www.dec.ny.gov/chemical/76250.html
Amendment to modify description of the property(ies) listed in the existing Brownfield Cleanup Agreement [Complete Sections I and V below and Part II]
Amendment to Expand or Reduce property boundaries of the property(ies) listed in the existing Brownfield Cleanup Agreement [Complete Section I and V below and Part II]
Sites in Bronx, Kings, New York, Queens, or Richmond counties ONLY: Amendment to request determination that the site is eligible for the tangible property credit component of the brownfield redevelopment tax credit. Please answer questions on the supplement at the end of the form.
Other (explain in detail below)
2. Required: Please provide a brief narrative on the nature of the amendment:
Please see Attachment A for the BCA Amendment narrative.

February 2022

^{*}Please refer to the attached instructions for guidance on filling out this application*

^{*}Submission of a full BCP application will be required should this application be determined to be a major amendment. If the amendment involves more than an insignificant change in acreage, applicants are encouraged to consult with the DEC project team prior to submitting this application.*

Section I. Current Agreement Information			
BCP SITE NAME: 13-12 Beach	Channel Drive	BCP SITE NUMBER: C241254	
NAME OF CURRENT APPLICAN	T(S): BCD Owner	LLC	
INDEX NUMBER OF AGREEMEN	_{IT:} C241254-06	-21 DATE OF ORIGINAL AGREEMENT: 7/14/2021	
Section II. New Requestor Inform	nation (complete on	ly if adding new requestor or name has changed)	
NAME BCD Shelter Owner LI	_C		
ADDRESS 116 East 27th Street	, 11th Floor		
CITY/TOWN New York, NY		ZIP CODE 10016	
PHONE 914-384-2478	FAX	E-MAIL jweisstuch@camberpg.com	
 Is the requestor authorized to conduct business in New York State (NYS)? Yes No If the requestor is a Corporation, LLC, LLP or other entity requiring authorization from the NYS Department of State to conduct business in NYS, the requestor's name must appear, exactly as given above, in the NYS Department of State's (DOS) Corporation & Business Entity Database. A print-out of entity information from the DOS database must be submitted to DEC with the application, to document that the applicant is authorized to do business in NYS. 			
NAME OF NEW REQUESTOR'S	REPRESENTATIVE	Rick Gropper, BCD Shelter Owner LLC	
ADDRESS 116 East 27th Str	eet, 11th Floor		
CITY/TOWN New York, NY		ZIP CODE 10016	
PHONE 914-384-2478	FAX	E-MAIL jweisstuch@camberpg.com	
NAME OF NEW REQUESTOR'S CONSULTANT (if applicable) Kevin Kleaka, Impact Environmental Closures, Inc.			
ADDRESS 170 Keyland Court			
CITY/TOWN Bohemia, NY ZIP CODE 11716			
PHONE 516-805-8892	FAX	E-MAIL kkleaka@impactenvironmental.com	
NAME OF NEW REQUESTOR'S ATTORNEY (if applicable) Michael Bogin, Sive, Paget & Riesel, P.C.			
ADDRESS 560 Lexington Avenue, 15th Floor			
CITY/TOWN New York, NY ZIP CODE 10022			
PHONE 646-378-7210	FAX	E-MAIL mbogin@sprlaw.com	
2. Requestor must submit proof that the party signing this Application and Amendment has the authority to bind the Requestor. This would be documentation from corporate organizational papers, which are updated, showing the authority to bind the corporation, or a Corporate Resolution showing the same, or an Operating Agreement or Resolution for an LLC. Is this proof attached? See Attachment B ✓ Yes ☐ No			
Describe Requestor's Relationship to Existing Applicant:			
The new Requestor, "BCD Shelter Owner LLC", is an affiliate of the Existing Applicant, "BCD Owner LLC", and is within the same organizational family.			

Section III. Current Property Owner/Operator Information (only include if new owner/operator) Owner below is: Existing Applicant New Applicant Von-Applicant			
OWNER'S NAME (if different from requestor) BCD Housing Development Fund Corporation [Fee Owner]			
ADDRESS C/O Bowery Residents	s' Committee, Inc., 131 West 25th Street,	12th Floor	
CITY/TOWN New York, NY		ZIP CC	DE 10001
PHONE 212-803-5700	FAX	E-MAIL	
OPERATOR'S NAME (if differen	t from requestor or owner)		
ADDRESS			
CITY/TOWN		ZIP CC	DDE
PHONE	FAX	E-MAIL	
	See Attachment C fo		
Section IV. Eligibility Information	on for New Requestor (Please refer to	ECL § 27-1407 fo	r more detail)
If answering "yes" to any of the fo	ollowing questions, please provide an ex	planation as an atta	achment.
1. Are any enforcement actions	pending against the requestor regarding	g this site?	∐Yes √ No
2. Is the requestor presently sub- relating to contamination at the	oject to an existing order for the investigate site?	ation, removal or re	mediation ∐Yes √ No
3. Is the requestor subject to an outstanding claim by the Spill Fund for this site? ☐Yes ✓No Any questions regarding whether a party is subject to a spill claim should be discussed with the Spill Fund Administrator.			
4. Has the requestor been determined in an administrative, civil or criminal proceeding to be in violation of i) any provision of the subject law; ii) any order or determination; iii) any regulation implementing ECL Article 27 Title 14; or iv) any similar statute, regulation of the state or federal government? If so, provide an explanation on a separate attachment. ☐ Yes ✓ No			
5. Has the requestor previously been denied entry to the BCP? If so, include information relative to the application, such as name, address, Department assigned site number, the reason for denial, and other relevant information. ☐ Yes ✓ No			
6. Has the requestor been found in a civil proceeding to have committed a negligent or intentionally tortious act involving the handling, storing, treating, disposing or transporting of contaminants? ☐ Yes ✓ No			
7. Has the requestor been convicted of a criminal offense i) involving the handling, storing, treating, disposing or transporting of contaminants; or ii) that involves a violent felony, fraud, bribery, perjury, theft, or offense against public administration (as that term is used in Article 195 of the Penal Law) under federal law or the laws of any state? ☐ Yes ✓ No			
jurisdiction of the Department,	alsified statements or concealed materia or submitted a false statement or made ent or application submitted to the Depa	use of or made a f	
or failed to act, and such act o	or entity of the type set forth in ECL 27- or failure to act could be the basis for de tion in any remedial program under DEC	nial of a BCP applic	ation? ∐Yes √ No
by a court for failure to substa	antially comply with an agreement or orculus storage tanks on-site which require re	ler?	☐Yes ✓No
THE CHECK ALLY WHICH SICION DI	an storage tarins orr-site Willell reduile it	sylolialiUH!	

Site Code: C241254 3

Section III. Current Property Owner/Operator Information (only include if new owner/operator) Owner below is: ✓ Existing Applicant New Applicant Non-Applicant				
OWNER'S NAME (if different from requestor) BCD Owner LLC [Beneficial Owner]				
ADDRESS 116 East 27th Street,	- 11th Floor	-		
CITY/TOWN New York, NY		ZIP CO	DE 10016	
PHONE 914-384-2478	FAX	E-MAIL jweisstuch	@camberpg.com	
OPERATOR'S NAME (if differen	t from requestor or owner)			
ADDRESS	·			
CITY/TOWN		ZIP CC	DDE	
PHONE	FAX	E-MAIL		
	See Attachment C for execute	d Nominee Agree	ment	
Section IV. Eligibility Information	on for New Requestor (Please refer to	ECL § 27-1407 fo	r more detail)	
If answering "yes" to any of the fo	ollowing questions, please provide an ex	planation as an atta	achment.	
1. Are any enforcement actions	pending against the requestor regarding	g this site?	∐Yes √ No	
2. Is the requestor presently sub- relating to contamination at the	oject to an existing order for the investigate site?	ation, removal or re	mediation ☐Yes	
3. Is the requestor subject to an outstanding claim by the Spill Fund for this site? ☐Yes ✓No Any questions regarding whether a party is subject to a spill claim should be discussed with the Spill Fund Administrator.				
4. Has the requestor been determined in an administrative, civil or criminal proceeding to be in violation of i) any provision of the subject law; ii) any order or determination; iii) any regulation implementing ECL Article 27 Title 14; or iv) any similar statute, regulation of the state or federal government? If so, provide an explanation on a separate attachment. ☐ Yes ✓ No				
5. Has the requestor previously been denied entry to the BCP? If so, include information relative to the application, such as name, address, Department assigned site number, the reason for denial, and other relevant information. ☐ Yes ✓ No				
6. Has the requestor been found in a civil proceeding to have committed a negligent or intentionally tortious act involving the handling, storing, treating, disposing or transporting of contaminants? ☐Yes ✓No				
7. Has the requestor been convicted of a criminal offense i) involving the handling, storing, treating, disposing or transporting of contaminants; or ii) that involves a violent felony, fraud, bribery, perjury, theft, or offense against public administration (as that term is used in Article 195 of the Penal Law) under federal law or the laws of any state? ☐ Yes ✓ No				
jurisdiction of the Department,	alsified statements or concealed materia or submitted a false statement or made ent or application submitted to the Depa	use of or made a f		
	or entity of the type set forth in ECL 27- or failure to act could be the basis for de			
•	tion in any remedial program under DE0 antially comply with an agreement or ord	•	ated by DEC or ☐Yes ☑No	
11 Are there any unregistered by	ılk storage tanks on-site which require re	egistration?	□Yes ☑No	

THE NEW REQUESTOR MUST CERTIFY THAT IT IS EITHER A PARTICIPANT OR VOLUNTEER IN ACCORDANCE WITH ECL §27-1405 (1) BY CHECKING ONE OF THE BOXES BELOW:			
PARTICIPANT A requestor who either 1) was the owner of the site at the time of the disposal of contamination or 2) is otherwise a person responsible for the contamination, unless the liability arises solely as a result of ownership, operation of, or involvement with the site subsequent to the disposal of contamination.	VOLUNTEER A requestor other than a participant, including a requestor whose liability arises solely as a result of ownership, operation of or involvement with the site subsequent to the disposal of hazardous waste or discharge of petroleum.		
	NOTE: By checking this box, a requestor whose liability arises solely as a result of ownership, operation of or involvement with the site certifies that he/she has exercised appropriate care with respect to the hazardous waste found at the facility by taking reasonable steps to: i) stop any continuing discharge; ii) prevent any threatened future release; iii) prevent or limit human, environmental, or natural resource exposure to any previously released hazardous waste. See Attachment B If a requestor whose liability arises solely as a result of ownership, operation of or involvement with the site, submit a statement describing why		
	you should be considered a volunteer – be specific as to the appropriate care taken.		
12. Requestor's Relationship to Property (check one):			
☐ Prior Owner ☐ Current Owner ☐ Potential /Future Purchaser ✓ Other Beneficial Master Lessee			
13. If requestor is not the current site owner, proof of site access sufficient to complete the remediation must be submitted . Proof must show that the requestor will have access to the property before signing the BCA and throughout the BCP project, including the ability to place an easement on the site. Is this proof attached? Yes No See Attachment B Note: a purchase contract does not suffice as proof of access.			

Section V. Property description and description of changes/additions/reductions (if applicable)				
Property information on current agreement:				
ADDRESS 13-12 Beach Channel Drive				
CITY/TOWN Far Rockaway, Queens, NY		ZIP C	ODE 116	91
TAX BLOCK AND LOT (SBL)	TAL ACREA	AGE OF CU	IRRENT SIT	E: 0.760
Parcel Address	Section No.	Block No.	Lot No.	Acreage
13-12 Beach Channel Drive	Queens	15528	5	Approx. 0.220
13-16 Beach Channel Drive	Queens	15528	6	Approx. 0.255
13-24 Beach Channel Drive	Queens	15528	7	Approx. 0.265
Check appropriate boxes below: Addition of property (may require additional citizen participation depending on the nature of the expansion – see attached instructions)				
2a. PARCELS ADDED: Parcel Address	Section No.	Block No.	Lot No.	Acreage Added by Parcel
	То	tal acreage	to be added	l:
Reduction of property 2b. PARCELS REMOVED: Parcel Address	Section No.	Block No.	Lot No.	Acreage Removed by Parcel
				.,
Change to SBL (e.g. merge, subdivision, address change)	Total ac	reage to be	removed:	
2c. NEW SBL INFORMATION: Parcel Address	Section No	o. Block No	. Lot No.	Acreage
If requesting to modify a metes and bounds description or requesting changes to the boundaries of a site, please attach a revised metes and bounds description, survey, or acceptable site map to this application.				
	e Attachme or survey	ent		

Supplement to the Application To Amend Brownfield Cleanup Agreement And Amendment - Questions for Sites Seeking Tangible Property Credits in New York City ONLY.

Property is in Bronx, Kings, New York, Queens, or Richmond counties.	☐Yes ☐ No	
Requestor seeks a determination that the site is eligible for the tangible property credit cobrownfield redevelopment tax credit.	mponent of the Yes No	
Please answer questions below and provide documentation necessary to support ans	swers.	
 Is at least 50% of the site area located within an environmental zone pursuant to Tax Please see <u>DEC's website</u> for more information. 	Law 21(6)?	
2. Is the property upside down as defined below?	Yes No	
From ECL 27-1405(31):		
"Upside down" shall mean a property where the projected and incurred cost of the investment of the property equals or exceeds set of its independent appraised value, as of the date of submission of the application for particle brownfield cleanup program, developed under the hypothetical condition that the property contaminated.	eventy-five percent cipation in the	
3. Is the project an affordable housing project as defined below?	Yes No	
From 6 NYCRR 375- 3.2(a) as of August 12, 2016:		
(a) "Affordable housing project" means, for purposes of this part, title fourteen of artic seven of the environmental conservation law and section twenty-one of the tax law of that is developed for residential use or mixed residential use that must include afford residential rental units and/or affordable home ownership units.	nly, a project	
(1) Affordable residential rental projects under this subdivision must be subject to a federal, state, or local government housing agency's affordable housing program, or a local government's regulatory agreement or legally binding restriction, which defines (i) a percentage of the residential rental units in the affordable housing project to be dedicated to (ii) tenants at a defined maximum percentage of the area median income based on the occupants' households annual gross income.		
(2) Affordable home ownership projects under this subdivision must be subject to a federal, state, or local government housing agency's affordable housing program, or a local government's regulatory agreement or legally binding restriction, which sets affordable units aside for home owners at a defined maximum percentage of the area median income.		
(3) "Area median income" means, for purposes of this subdivision, the area media for the primary metropolitan statistical area, or for the county if located outside a met statistical area, as determined by the United States department of housing and urbar development, or its successor, for a family of four, as adjusted for family size.	ropolitan	

PART II. BROWNFIELD CLEANUP PROGRAM AMENDMENT

Existing Agreement Information	
BCP SITE NAME: 13-12 Beach Channel Drive	BCP SITE NUMBER: C241254
NAME OF CURRENT APPLICANT(S): BCD Owner LLC	
INDEX NUMBER OF AGREEMENT: C241254-06-21	
EFFECTIVE DATE OF ORIGINAL AGREEMENT: 7/14/2021	

Declaration of Amendment:

By the Requestor(s) and/or Applicant(s) signatures below, and subsequent signature by the Department, the above application to amend the Brownfield Cleanup Agreement described above is hereby approved. This Amendment is made in accordance with and subject to all of the BCA and all applicable guidance, regulations and state laws applicable thereto. All other substantive and procedural terms of the Agreement will remain unchanged and in full force and effect regarding the parties to the Agreement.

Nothing contained herein constitutes a waiver by the Department or the State of New York of any rights held in accordance with the Agreement or any applicable state and/or federal law or a release for any party from any obligations held under the Agreement or those same laws.

Statement of Certification and Signatures: New Requestor(s) (if applicable)		
(Individual)		
I hereby affirm that information provided on this form and its attachments is true and complete to the best of my knowledge and belief. I am aware that any false statement made herein is punishable as a Class A misdemeanor pursuant to section 210.45 of the Penal Law. My signature below constitutes the requisite approval for the amendment to the BCA Application, which will be effective upon signature by the Department.		
Date:Signature:		
Print Name:		
(Entity)		
I hereby affirm that I am (title Authorized Signatory of (entity BCD Shelter Owner LLC); that I am authorized by that entity to make this application; that this application was prepared by me or under my supervision and direction; and that information provided on this form and its attachments is true and complete to the best of my knowledge and belief. I am aware that any false statement made herein is punishable as a Class A misdemeanor pursuant to Section 210.45 of the Penal Law. Rick Gropper's signature below constitutes the requisite approval for the amendment to the BCA Application, which will be effective upon signature by the Department. Date: 9/14/2022 Signature:		
Print Name: Rick Gropper / BCD Shelter Owner LLC		

Statement of Certification and Signatures: Existing Applicant(s) (an authorized representative of each applicant must sign)			
(Individual)			
I hereby affirm that I am a party to the Brownfield Cleanup Agreement and/or Application referenced in Section I above and that I am aware of this Application for an Amendment to that Agreement and/or Application. My signature below constitutes the requisite approval for the amendment to the BCA Application, which will be effective upon signature by the Department.			
Date:Signature:			
Print Name:			
(Entity)			
I hereby affirm that I am Authorized Signatory (title) of BCD Owner LLC (entity) which is a party to the Brownfield Cleanup Agreement and/or Application referenced in Section I above and that I am aware of this Application for an Amendment to that Agreement and/or Application. Rick Gropper's signature below constitutes the requisite approval for the amendment to the BCA Application, which will be effective upon signature by the Department.			
Date: 9/14/2022 Signature:	<u></u>		
Print Name: Rick Gropper / BCD Ow			
REMAINDER OF THIS AMENDMENT WIL	L BE COMPLETED SOLELY BY THE DEPARTMENT		
Please see the following page for submittal instructions. NOTE: Applications submitted in fillable format will be rejected.			
Status of Agreement:			
PARTICIPANT A requestor who either 1) was the owner of the site at the time of the disposal of contamination or 2) is otherwise a person responsible for the contamination, unless the liability arises solely as a result of ownership, operation of, or involvement with the site subsequent to the disposal of contamination.	VOLUNTEER A requestor other than a participant, including a requestor whose liability arises solely as a result of ownership, operation of or involvement with the site subsequent to the contamination.		
Effective Date of the Original Agreement: 7/14/2021			
Signature by the Department:			
DATED:12/23/2022	NEW YORK STATE DEPARTMENT OF ENVIRONMENTAL CONSERVATION		

By: Andrew Guglislmi

Cusan Edwards, P.E., Acting Director Andrew Guglielmi Division of Environmental Remediation

SUBMITTAL REQUIREMENTS:

• **Two (2)** copies, one hard copy with original signatures and one electronic copy in final, non-fillable Portable Document Format (PDF) must be sent to:

Chief, Site Control Section
New York State Department of Environmental Conservation
Division of Environmental Remediation
625 Broadway
Albany, NY 12233-7020

NOTE: Applications submitted in fillable format will be rejected.

FOR DEPARTMENT USE ONLY	
BCP SITE T&A CODE:	LEAD OFFICE:
PROJECT MANAGER:	

BROWNFIELD CLEANUP PROGRAM (BCP) INSTRUCTIONS FOR COMPLETING A BCP AMENDMENT APPLICATION

This form must be used to add a party, modify a property description, or reduce/expand property boundaries for an existing BCP Agreement. NOTE: DEC requires a standard application to request major changes to the description of the property set forth in the BCA (e.g., adding a significant amount of new property, or adding property that could affect an eligibility determination due to contamination levels or intended land use). The application must be submitted to DEC in the same manner as the original application to participate.

COVER PAGE

Please select all options that apply. Provide a brief narrative of the nature of the amendment requested. At the bottom of the page, please enter the site code. This filed will auto-populate in the bottom left corner of the subsequent pages.

SECTION I CURRENT AGREEMENT INFORMATION

Provide the site name, site code and current requestor exactly as it appears on the existing agreement. Provide the agreement index number and the date of the initial BCA, regardless of any executed amendments.

SECTION II NEW REQUESTOR INFORMATION

Requestor Name

Provide the name of the person(s)/entity requesting participation in the BCP. (If more than one, attach additional sheets with requested information. If an LLC, the members/owners' names need to be provided on a separate attachment). The requestor is the person or entity seeking DEC review and approval of the remedial program.

If the requestor is a Corporation, LLC, LLP or other entity requiring authorization from the NYS Department of State to conduct business in NYS, the requestor's name must appear, exactly as given above, in the NYS Department of State's Corporation & Business Entity Database. A print-out of entity information from the database must be submitted to DEC with the application, to document that the applicant is authorized to do business in NYS.

Requestor Address, etc.

Provide the requestor's mailing address, telephone number; fax number and e-mail address. Representative Name, Address, etc.

Provide information for the requestor's authorized representative. This is the person to whom all correspondence, notices, etc will be sent, and who will be listed as the contact person in the BCA. Invoices will be sent to the representative unless another contact name and address is provided with the application.

Consultant Name, Address, etc.

Provide information for the requestor's consultant. Attorney Name, Address, etc. Provide information for the requestor's attorney.

Please provide proof that the party signing this Application and Amendment has the authority to bind the requestor. This would be documentation from corporate organizational papers, which are updated, showring

the authority to bind the corporation, or a Corporate Resolution showing the same, or an Operating Agreement or Resolution for an LLC.

SECTION III CURRENT PROPERTY OWNER/OPERATOR INFORMATION

Only include if a transfer of title has taken place resulting in a change in ownership and/or operation of the site. Provide the relationship of the owner to the site by selecting one of the check-box options.

Owner Name, Address, etc.

Provide information for the new owner of the property. List all new parties holding an interest in the property. Attach separate pages as needed.

Operator Name, Address, etc.

Provide information for the new operator, if applicable.

SECTION IV NEW REQUESTOR ELIGIBILITY INFORMATION

As a separate attachment, provide complete and detailed information in response to any eligibility questions answered in the affirmative. It is permissible to reference specific sections of existing property reports; however, it is requested that such information be summarized. For properties with multiple addresses or tax parcels, please include this information for each address or tax parcel.

If a requestor whose liability arises solely as a result of ownership, operation of or involvement with the site, submit a statement describing why you should be considered a volunteer – be specific as to the appropriate care taken.

If the requestor is not the current site owner, proof of site access sufficient to complete the remediation must be submitted. Proof must show that the requestor will have access to the property before signing the BCA and throughout the BCP project, including the ability to place an easement on the site. A purchase contract does not suffice as proof of access.

SECTION V PROPERTY DESCRIPTION AND DESCRIPTION OF CHANGES / ADDITIONS / REDUCTIONS (IF APPLICABLE)

NOTE: DEC requires a standard application to request major changes to the description of the property set forth in the BCA (e.g., adding a significant amount of new property, or adding property that could affect an eligibility determination due to contamination levels or intended land use). The application must be submitted to DEC in the same manner as the original application to participate.

1. Property Information on Existing Agreement

Provide the site address and tax parcel information exactly as it appears on the current agreement (or as it has been modified in previous amendments).

2a. Addition of Property

Provide the tax parcel information and acreage for each parcel to be added. Provide the total acreage to be added below the far-right column.

2b. Reduction of Property

Provide the tax parcel information and acreage for each parcel to be removed. Provide the total acreage to be removed below the far-right column.

2c. Change to SBL or metes and bounds description

Provide the new tax parcel information and attach a metes and bounds description.

All requested changes to this section should be accompanied by a revised survey or other acceptable map depicting the proposed new site boundary. Additionally, provide a county tax map with the site boundary outlined, as well as a USGS 7.5-minute quadrangle map with the site location clearly identified.

SUPPLEMENT TO THE APPLICATION TO AMEND BROWNFIELD CLEANUP AGREEMENT AND AMENDMENT – QUESTIONS FOR SITES SEEKING TANGIBLE PROPERTY CREDITS IN NEW YORK CITY ONLY

This page should only be completed if:

The site is located in the five boroughs comprising New York City

AND

b. The site does not currently have an eligibility determination for tangible property credits.

PART II

The information in the top section of page 7 should auto-populate with the information provided on page 2. If a new requestor is applying to enter the program, provide the required information and signature at the bottom of page 7 and the required information and signature on page 8.

If no new requestor is applying to the program but any other change has been made, provide the required information and signature on page 8.

Attachment A:

BCA Amendment Application Narrative

The purpose of this BCA Amendment application is to:

- 1) Add one new Volunteer/Remedial Party, "BCD Shelter Owner LLC", which is an affiliate of the Existing Volunteer. The Existing Volunteer, "BCD Owner LLC", is and will remain a Remedial Party for this Site. Please see Attachment B for the required supporting documentation, including an NYSDOS corporate database print-out, BCD Shelter Owner LLC resolution, BCP Site access agreement, and volunteer statement.
- 2) Reflect a change in site ownership following the land closing that occurred on 4/25/2022. The new Fee Owner of the Site is "BCD Housing Development Fund Corporation" (the "HDFC"), and the new Beneficial Owner of the Site is the Existing Volunteer, "BCD Owner LLC" pursuant to a Nominee Agreement with the HDFC. Please see Attachment C for the HDFC's recorded deed and the executed Nominee Agreement.
- 3) Modify the total Site acreage from 0.760 acres (as provided in the BCA) to 0.740 acres (as provided in the Attachment D ALTA survey). During a more recent survey dated 11/5/2021, the Volunteer discovered minor errors in the legal descriptions / metes & bounds of the deeds for the three individual lots comprising this BCP Site. The metes & bounds and total Site acreage as described in Attachment D are the correct ones.

Additionally, please note that the Existing Volunteer, "BCD Owner LLC", has recently moved offices, and its updated contact information should be reflected on the BCA. The new contact information for "BCD Owner LLC" is as follows (and is reproduced in Section III of this BCA Amendment adding "BCD Owner LLC" as a Beneficial Owner of the BCP site):

Name: BCD Owner LLC

Address: 116 East 27th Street, 11th Floor

City/State/ZIP: New York, NY 10016

Phone: 914-384-2478

Email: jweisstuch@camberpg.com

Attachment B: Supporting Corporate Documentation to Add BCD Shelter Owner LLC as New Volunteer

4/11/22, 9:51 AM Public Inquiry

Department of StateDivision of Corporations

Entity Information

Return to Results

Return to Search

DOS ID: 6412157

FICTITIOUS NAME:

ENTITY TYPE: DOMESTIC LIMITED LIABILITY COMPANY SECTIONOF LAW: LIMITED LIABILITY COMPANY LAW - 203 LIMITED LIABILITY COMPANY LAW - LIMITED LIABILITY COMPANY LAW	DURATION DATE/LATEST DATE OF DISSOLUTION: ENTITY STATUS: ACTIVE
DATE OF INITIAL DOS FILING: 02/23/2022 EFFECTIVE DATE INITIAL FILING: 02/23/2022 FOREIGN FORMATION DATE: COUNTY: NEW YORK JURISDICTION: NEW YORK, UNITED STATES	REASON FOR STATUS: INACTIVE DATE: STATEMENT STATUS: CURRENT NEXT STATEMENT DUE DATE: 02/29/2024 NFP CATEGORY:
ENTITY DISPLAY NAME HISTORY FILING HISTORY	DRY MERGER HISTORY ASSUMED NAME HISTORY
Service of Process Name and Address	
Name: CORPORATION SERVICE COMPANY	
Address: 80 STATE ST., ALBANY, NY, UNITED STATES, 12207	
Chief Executive Officer's Name and Address	
Name:	
Address:	
Principal Executive Office Address	
Address:	
Registered Agent Name and Address	
Name:	
Address:	
Entity Primary Location Name and Address	
Name:	
Address:	
Farmcorpflag	

Entity Details

FOREIGN LEGAL NAME:

ENTITY NAME: BCD SHELTER OWNER LLC

4/11/22, 9:51 AM Public Inquiry

,						
	Is The Entity A Farm Corporation: NO					
	Stock Information					
	Share Value	Number Of Shares	Value Per Share			

WRITTEN CONSENT OF SOLE MEMBER

The undersigned, being the authorized signatory of CPG BRC BCD Ventures LLC, which itself is the sole member ("Sole Member") of BCD Shelter Owner LLC, a New York domestic limited liability corporation (the "Company"), does hereby resolve that:

- 1. Rick Gropper is a representative of the Company and has the full power and authority on behalf of the Company, as an authorized signatory ("Authorized Signatory"), to:
 - a. Execute documents in connection with the application of the Company for participation in the New York State Brownfield Cleanup Program ("BCP");
 - b. Enter into agreements with the New York State Department of Environmental Conservation ("<u>DEC</u>") in connection with the Company's participation in the BCP;
 - c. Execute any and all documents in connection with the Company's participation in the BCP, including but not limited to applications, agreements, easements and tax returns;
 - d. Take any action necessary to the furtherance of the Company's participation in the BCP, including but not limited to conducting negotiations on behalf of the Company.
- 2. The authority hereby conferred shall be deemed retroactive, and any and all acts authorized herein which were performed prior to the passage of this consent are hereby approved and ratified. The authority hereby conferred shall continue in full force and effect until the DEC shall have received notice, in writing, of the revocation hereof by a resolution duly adopted by the manager of the Company. Any such revocation shall be effective only as to actions taken by the Company subsequent to DEC's receipt of such notice.
- 3. The undersigned hereby represent and warrant that (i) the undersigned is the authorized signatory of CPG BRC BCD Ventures LLC, which is the Sole Member of the Company; and (ii) the consent of the undersigned is sufficient to authorize the Company to take the aforementioned actions.

IN WITNESS WHEREOF, the undersigned have executed this Written Consent in the capacity noted below as of this <u>14</u> day of September, 2022.

[SIGNATURE PAGE FOLLOWS]

BCD Shelter Owner LLC, a New York limited liability company

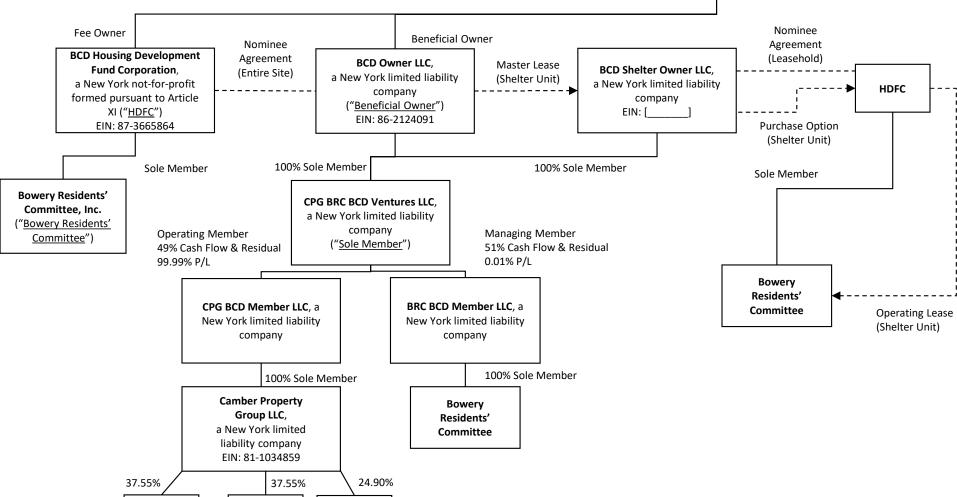
By: CPG BRC BCD Ventures LLC, its Sole Member

Name: Rick Gropper

Title: Authorized Signatory

Beach Channel Drive Organizational Chart Construction Phase through Placement in





Andrew

Moelis

Richard M.

Gropper

Ronald

Moelis

Volunteer Statement of BCD Shelter Owner LLC

The new Requestor, BCD Shelter Owner LLC, qualifies as a "Volunteer" because its liability arises solely from involvement with the Site after the discharge or disposal of contaminants at the Site. The new Requestor recently became a Master Beneficial Lessee of the to-be-formed transitional shelter facility portion of the BCP Site pursuant to a Master Lease agreement with the Beneficial Owner of the Site, BCD Owner LLC, in August 2022. The new Requestor has exercised appropriate care with respect to current site conditions, to prevent any threatened future release and to prevent or limit human, environmental, or natural resource exposures to any previously released contamination. The new Requestor is prepared to undertake all necessary remediation required to address identified site contamination. As such, the new Requestor, BCD Shelter Owner LLC, qualifies as a "Volunteer" as defined in ECL 27-1504(1)(b).

ACCESS AGREEMENT

ACCESS AGREEMENT made as of this <u>14</u> day of September 2022, by and between BCD Owner LLC ("Grantor"), and BCD Shelter Owner LLC ("Grantee").

WHEREAS, Grantor is the equitable and beneficial owner of the real property located at 13-12 Beach Channel Drive, 13-16 Beach Channel Drive and 13-24 Beach Channel Drive, Far Rockaway, Queens, New York (Block 15528, Lots 5, 6, and 9), together with the building and improvements thereon ("Grantor's Property"), pursuant to that certain Declaration of Interest and Nominee Agreement, by and between the fee owner of Grantor's Property, BCD Housing Development Fund Corporation (the "HDFC"), and Grantor, dated as of April 25, 2022, and recorded in the Office of City Register of the City of New York on May 11, 2022, at CRFN# 2022000195866; and

WHEREAS, Grantor submitted an application to admit Grantor's Property into the New York State Brownfield Cleanup Program ("BCP"); and

WHEREAS, Grantor's Property was admitted into the BCP on July 14, 2021; and

WHEREAS, Grantor, as beneficial master lessor, the HDFC, as nominal master lessor and as nominal master lessee, and Grantee, as beneficial master lessee, have entered into that certain Master Lease, dated as of August 31, 2022, granting Grantee a leasehold interest in the to-be-formed, future transitional housing facility portion of Grantor's Property; and

WHEREAS, Grantor and Grantee find it mutually desirable to submit a Brownfield Cleanup Agreement ("BCA") amendment application to add Grantee as an additional Requestor, as that term is defined in 6 N.Y.C.R.R. 375-3.2; and

WHEREAS, upon Grantee's acceptance by the New York State Department of Environmental Conservation ("**DEC**") as an additional Requestor, Grantee may require access to Grantor's Property to carry out investigatory, remedial, and other related tasks required by the BCP, including the recording of an environmental easement, if required (collectively, the "**Work**"); and

WHEREAS, Grantor desires to grant Grantee such access.

NOW, THEREFORE, in consideration of the foregoing and for good and valuable consideration, the receipt of which is hereby acknowledged, Grantor and Grantee agree as follows:

1 Grantor hereby grants reasonable access and a license upon, into, under or through Grantor's Property for the purpose of the entry thereon by Grantee, its agents, employees, architects, engineers, contractors and consultants (collectively, the "Grantee Related Parties", and each a "Grantee Related Party"), vehicles, equipment and materials required by Grantee to satisfy tasks and obligations required by the BCA for Grantor's Property, including the recording of an environmental easement, if required.

- 2. Grantee Related Parties shall perform the Work in a workmanlike manner and in accordance with industry standards and in accordance with applicable laws, rules and regulations. The rights granted pursuant to paragraph 1 of this Agreement are nonexclusive, it being understood and agreed that Grantor, its agents, employees, workers, contractors and tenants will have full authority to come upon and have unfettered access to Grantor's Property during the performance of the Work. The performance of the Work will not interfere unreasonably with the quiet enjoyment of Grantor's Building by the tenants thereof, if any. Grantor agrees that it will use commercially reasonable efforts to avoid unreasonable interference with Grantee's exercise of its rights hereunder.
 - 3. All of the foregoing activities shall be performed at Grantee's sole cost and expense.
- 4. Grantee shall provide reasonable notice to Grantor, but in no event less than 48 hours, prior to Grantee's need for access to Grantor's Property to perform the Work, provided, however, that shorter notice may be required in the event of an emergency.
- 5. Grantee shall be responsible for obtaining all federal, state or local governmental approvals and providing all notices in relation to the Work.
- 6. If, upon completion of the activities requiring access to Grantor's Property, title to Grantors' Property has not yet passed to Grantee, Grantee and/or Grantee Related Parties shall promptly remove all materials and restore Grantor's Property substantially to the condition it was in prior to such activities, subject to any required institutional controls.
- 7. This Agreement shall be governed by and construed in accordance with the laws of the State of New York. Any proceedings initiated by either party to enforce the terms of or otherwise related to this Agreement shall be brought in the Supreme Court, State of New York.

IN WITNESS WHEREOF, this Agreement has been executed by Grantor and Grantee and is effective as of the date set forth above.

GRANTOR: BCD Owner LLC

By: CPG BRC BCD Ventures LLC, its Sole Member

/// By:	
Name: Rick Gropper	

Title: Authorized Signatory

GRANTEE:
BCD Shelter Owner LLC

By: CPG BRC BCD Ventures LLC, its Sole Member

	γνη		
By:	,		

Name: Rick Gropper Title: Authorized Signatory

Attachment C: Recorded HDFC Deed & Executed Nominee Agreement

NYC DEPARTMENT OF FINANCE OFFICE OF THE CITY REGISTER

This page is part of the instrument. The City Register will rely on the information provided by you on this page for purposes of indexing this instrument. The information on this page of any conflict with the rest of the document.

TOTAL:

Recording Fee:

Affidavit Fee:

\$

\$

\$

0.00

82.00

0.00



will control for indexing purposes in the event RECORDING AND ENDORSEMENT COVER PAGE **PAGE 1 OF 11** Document ID: 2022050200856004 Document Date: 04-25-2022 Preparation Date: 05-11-2022 Document Type: DEED Document Page Count: 9 PRESENTER: **RETURN TO:** PRESTIGE TITLE AGENCY, INC. NIXON PEABODY LLP 55 WEST 39TH STREET, 9TH FLOOR 55 W 46TH STREET NEW YORK, NY 10036 13274 NEW YORK, NY 10018 Attn: Aaron J. Yowell, Esq. 212-651-1200 JWHITMORE@PRESTITLE.COM PROPERTY DATA Borough Block Lot Ūnit Address **OUEENS** 15528 5 Entire Lot 1312 BEACH CHANNEL DRIVE **Property Type:** COMMERCIAL REAL ESTATE **CROSS REFERENCE DATA** CRFN DocumentID or Year Reel Page or File Number **PARTIES GRANTOR/SELLER: GRANTEE/BUYER:** 1312 BCD LLC BCD OWNER LLC 3008 AVENUE J 116 EAST 27TH STREET, 11TH FLOOR BROOKLYN, NY 11210 NEW YORK, NY 10016 ☑ Additional Parties Listed on Continuation Page FEES AND TAXES Mortgage: Filing Fee: Mortgage Amount: 0.00 250.00 NYC Real Property Transfer Tax: Taxable Mortgage Amount: 0.00 Exemption: 103,583.35 TAXES: County (Basic): 0.00 NYS Real Estate Transfer Tax: City (Additional): \$ 0.00 25,652.25 Spec (Additional): \$ 0.00 RECORDED OR FILED IN THE OFFICE TASF: \$ 0.00 OF THE CITY REGISTER OF THE MTA: \$ 0.00 CITY OF NEW YORK NYCTA: \$ 0.00 Recorded/Filed 05-11-2022 14:55 Additional MRT: \$ 0.00

City Register File No.(CRFN): 2022000195853

City Register Official Signature

NYC DEPARTMENT OF FINANCE OFFICE OF THE CITY REGISTER



2022050200856004002CD8F6

RECORDING AND ENDORSEMENT COVER PAGE (CONTINUATION)

PAGE 2 OF 11

Document ID: 2022050200856004

Document Date: 04-25-2022

Preparation Date: 05-11-2022

Document Type: DEED

PARTIES

GRANTOR/SELLER: DG PROPERTIES 1 LLC 3008 AVENUE J

BROOKLYN, NY 11210

PARTIES

GRANTEE/BUYER:

BCD HOUSING DEVELOPMENT FUND CORPORATION 131 WEST 25TH FLOOR NEW YORK, NY 10001

Bargain and Sale Deed

Without Covenants Against Grantor's Acts

1312 BCD LLC, as to 90%

and

DG PROPERTIES 1 LLC, as to 10%

Grantor

to

BCD HOUSING DEVELOPMENT FUND CORPORATION, as nominee for BCD Owner LLC

Grantee

SECTION:

59

BLOCK:

15528

LOT:

5

COUNTY:

Queens

RECORD AND RETURN TO:

Nixon Peabody LLP 55 W 46th Street New York, NY 10036 Attn: Aaron J. Yowell, Esq. T (212) 940-3161 F (866) 741-0715

Email: ayowell@nixonpeabody.com

Bargain and Sale Deed

THIS INDENTURE, made as of the Z day of April, 2022 between 1312 BCD LLC, a New York limited liability company, having an address at 3008 Avenue J, Brooklyn, New York 11210, as to a 90% interest, and DG Properties 1 LLC a New York limited liability company, having an address at 3008 Avenue J, Brooklyn, New York 11210, as to a 10% interest, each holding their respective interests as tenants in common (collectively "Grantor") and BCD Housing Development Fund Corporation, a New York not-for-profit corporation organized pursuant to Article XI of the Private Housing Finance Law of the State of New York ("Article XI") and Section 402 of the Not-for-Profit Corporation Law of the State of New York, having its principal office at c/o Bowery Residents' Committee, Inc., 131 West 25th Floor, New York, New York 10001, as nominee for BCD Owner LLC, a New York limited liability company, having an address at 116 East 27th Street, 11th Floor, New York, New York 10016 ("Grantee").

WITNESSETH:

That Grantor, in consideration of Ten Dollars (\$10.00) and other valuable consideration paid by Grantee, does hereby grant and release unto Grantee, the heirs or successors and assigns of Grantee forever, all that plot, piece or parcel of land, with the buildings and improvements thereon erected, situate, lying and being in the Borough of Queens, County of Queens, City and State of New York (the "Premises"), as more particularly described on Exhibit A annexed hereto and made a part hereof.

SAID Premises being and intended to be the same premises conveyed to Grantor by deed from 1312 BCD LLC dated April 25, 2022 and being submitted for recording in the Office of the City Register of the City of New York immediately prior to the recording of this deed.

TOGETHER WITH all right, title and interest, if any, of Grantor in and to any streets and roads abutting the above described premises to the center lines thereof;

TOGETHER WITH the appurtenances and all the estate and rights of Grantor in and to said premises; and

TO HAVE AND TO HOLD the Premises herein granted unto Grantee, the heirs or successors and assigns of Grantee, forever.

AND Grantor, in compliance with Section 13 of the Lien Law, covenants that Grantor will receive the consideration for this conveyance and will hold the right to receive such consideration as a trust fund to be applied first for the purpose of paying the cost of the improvements at the Premises and will apply the same first to the payment of the cost of the improvements before using any part of the total of the same for any other purpose.

[REMAINDER OF PAGE INTENTIONALLY LEFT BLANK]

IN WITNESS WHEREOF, Grantor has duly executed this deed the day and year first above written.

GRANTOR:

1312 BCD LaLC,

a New York himited liability company

By:

Name: Steven Vegh

Title: Authorized Signatory

DG PROPERTIES 1 LLC, a New York limited liability company

By:

Name: Mordechai Koslowitz

Title: Authorized Signatory

STATE OF M)	
COUNTY OF NASSON)	ss.:

On the day of March in the year 2022, before me, the undersigned, a Notary Public in and for said State, personally appeared Steven Vegh, personally known to me or proved to me on the basis of satisfactory evidence to be the individual whose name is subscribed to the within instrument and acknowledged to me that he executed the same in his capacity, and that by his signature on the instrument, the individual, or the person upon behalf of which the individual acted, executed the instrument.

Notary Public (SEAL)

STATE OF \mathcal{N})

COUNTY OF \mathcal{N} 355an)

DANIEL J MULLER

NOTARY PUBLIC-STATE OF NEW YORK

No. 02MU6323809

Qualified in Nassau County

My Commission Expires 04-27-2023

On the 25 day of March in the year 2022, before me, the undersigned, a Notary Public in and for said State, personally appeared Mordechai Koslowitz, personally known to me or proved to me on the basis of satisfactory evidence to be the individual whose name is subscribed to the within instrument and acknowledged to me that he executed the same in his capacity, and that by his signature on the instrument, the individual, or the person upon behalf of which the individual acted, executed the instrument.

Notary Public (SEAL)

DANIEL J MULLER
NOTARY PUBLIC-STATE OF NEW YORK
No. 02MU6323809
Qualified in Nassau County
My Commission Expires 04-27-2023

SCHEDULE A (Description)

Title Number: 13274A-FA-Q

AS TO PART OF OLD LOT 1:

ALL that certain plot, piece or parcel of land, situate, lying and being in the Borough and County of Queens, City and State of New York, bounded and described as follows:

BEGINNING at a point on the Easterly side of Beach Channel Drive, distant 61.56 feet Northerly from the corner formed by the intersection of the Easterly side of Beach Channel Drive with the Northerly side of Mott Avenue, said point of beginning being where the Northerly line of land of William Wells intersects the Easterly side of Beach Channel Drive;

RUNNING THENCE Easterly on a line forming an interior angle of 107 degrees 03 minutes 12.9 seconds with the Easterly side of Beach Channel Drive a distance of 41.30 feet;

THENCE Northerly at right angles to the last described course, 4 feet;

THENCE Easterly at right angles to the last described course, 18.30 feet Actual (18.33 Tax map);

THENCE Southerly at right angles to the last described course, 4 feet;

THENCE Easterly at right angles to the last described course, 21.03 feet;

THENCE Northerly at right angles to the last described course, 31.14 feet;

THENCE Westerly parallel with Mott Avenue, 42 feet;

THENCE Westerly 41.18 feet to the Easterly side of Beach Channel Drive at a point distant 19.62 feet Northerly from the point or beginning when measured along the Easterly side of Beach Channel Drive;

THENCE Southerly along the Easterly side of Beach Channel Drive, 19.62 feet to the point or place of BEGINNING.

SCHEDULE A (Description)

Title Number: 13274A-FA-Q

AS TO LOT 5:

ALL that certain plot, piece or parcel of land, situate, lying and being in the Borough and County of Queens, City and State of New York, bounded and described as follows:

BEGINNING at a point on the Westerly side of Redfern Avenue, distant 91.14 feet Northerly from the corner formed by the intersection of the Westerly side of Redfern Avenue and the Northerly side of Mott Avenue;

RUNNING THENCE Northerly along the Westerly side of Redfern Avenue, 77.98 feet;

THENCE Westerly on a line forming an interior angle of 81 degrees 59 minutes 14.6 seconds with the westerly side of Redfern Avenue a distance of 78.59 feet;

THENCE Southwesterly on a line forming an interior angle of 126 degrees 29 minutes 20 seconds with the last described course a distance of 6.22 feet;

THENCE Westerly at right angles to the Easterly side of Beach Channel Drive, 78.42 feet to the Easterly side of Beach Channel Drive;

THENCE Southerly along the Easterly side of Beach Channel Drive, 40.29 feet;

THENCE Easterly on a straight line 41.18 feet to a point distant 123.95 feet Westerly from the point of beginning when measured on a line parallel with Mott Avenue;

THENCE Easterly parallel with Mott Avenue, 123.95 feet to the Westerly side of Redfern Avenue, the point or place of BEGINNING.

SCHEDULE A (Description)

Title Number: 13274A-FA-Q

PERIMETER DESCRIPTION:

All that certain plot piece or parcel of land situate lying and being in the Borough and County of Queens, City and State of New York bounded and described as follows:

BEGINNING at a point on the Westerly side of Redfern Avenue (60 feet wide), distant 91.14 feet Northerly from the corner formed by the intersection of the Westerly side of Redfern Avenue with Northerly side of Mott Avenue (60 feet wide) as said Avenues are shown on City Final Maps;

RUNNING THENCE Northerly along the Westerly side of Redfern Avenue, 79.98 feet Actual (77.98 feet Tax map) to a point;

RUNNING THENCE Westerly along a line forming an angle of 81 degrees 59 minutes 14.6 seconds on the Southwest with Westerly side of Redfern Avenue 78.59 feet to a point;

RUNNING THENCE Southwesterly along a line forming an angle of 126 degrees 29 minutes 20 seconds on the Southeast with the last mentioned course, 6.22 feet to a point;

RUNNING THENCE Westerly along a line forming an angle of 126 degrees 29 minutes 20 seconds on the Northwest with the last mentioned course and at right angles to the Easterly side of Beach Channel Drive (80 feet wide), 78.42 feet to the Easterly side Beach Channel Drive;

RUNNING THENCE Southerly along the Easterly side of Beach Channel Drive, 18.10 feet to a point;

RUNNING THENCE Southwesterly continuing along the Easterly side of Beach Channel Drive and along a line forming an angle of 207 degrees 06 minutes 52.5 seconds on the Southeast with the last mentioned course, 32.91 feet to a point;

RUNNING THENCE Southerly continuing along the Easterly side of Beach Channel Drive and along a line forming an angle of 152 degrees 53 minutes 7.5 seconds on the Northeast with the last mentioned course, 8.90 feet Actual (7.89 feet Tax map) to a point;

RUNNING THENCE Easterly along a line forming an angle of 107 degrees 03 minutes 13 seconds on the Northeast, with the Easterly side of Beach Channel Drive, 41.30 feet Actual (41.38 feet Tax map) to a point;

RUNNING THENCE Northerly at right angles to the last mentioned course, 4.00 feet to a point;

RUNNING THENCE Easterly at right angles to the last mentioned course, 18.30 feet Actual (18.33 feet Tax map) to a point;

RUNNING THENCE Southerly at right angles to the last mentioned course, 4.00 feet to a point;

RUNNING THENCE Westerly at right angles to the last mentioned course, 21.00 feet to a point;

SCHEDULE A (Description)

Title Number: 13274A-FA-Q

RUNNING THENCE Northerly at right angles to the last mentioned course, 31.14 feet Actual (31.17 feet Tax map) to a point being 90 feet North of the Northerly side of Mott Avenue;

RUNNING THENCE Easterly at right angles to the last mentioned course and parallel with the Northerly side of Mott Avenue and 90 feet North of Mott Avenue, 82.00 feet to the Westerly side of Redfern Avenue the point or place of BEGINNING.

NYC DEPARTMENT OF FINANCE OFFICE OF THE CITY REGISTER



2022050200856004002S14F7

SUPPORTING DOCUMENT COVER PAGE

PAGE 1 OF 1

Document ID: 2022050200856004

Document Date: 04-25-2022

Preparation Date: 05-11-2022

Document Type: DEED

ASSOCIATED TAX FORM ID: 2022030800957

SUPPORTING DOCUMENTS SUBMITTED:

DEP CUSTOMER REGISTRATION FORM FOR WATER AND SEWER BILLING RP - 5217 REAL PROPERTY TRANSFER REPORT

Page Count

1 1



REAL PROPERTY TRANSFER TAX RETURN

(Pursuant to Title 11, Chapter 21, NYC Administrative Code)

A DO NOT WRITE IN THIS SPACE A

						FOR OFFIC	E USE ONLY
GRANTOR							
Name 1312 BCD LLC	SHIP CONTRACTOR OF THE PARTY OF			1516134341444444444444444444444444444444		SOCIAL SECURI	TY NUMBER
1312 BCD LLC						· _	
● Grantor is a(n): ☐individual ☐partnership	Cor	poration	Telephone Num	ber			
(check one) Single member LC multiple member						OF	}
Permanent mailing address after transfer (number and street)						EMPLOYER IDENTIFI	CATION NUMBER
30	008 AVENU	ÆΙ			0,3		9 9 4 6 6
A 07 1211			Za Cado		8 3		9,9,4,6,6
■ City and State BROOKLYN, NY			Zīp Code				
			11210			SINGLE MEMBER EIN OR SSN	
Single member's name if grantor is a single member LLC						83-212	6922
BEACH CHANNEL DRIVE HOLDINGS LLC							
GRANTEE							
Name BCD OWNER LLC						SOCIAL SECURI	TY NUMBER
BCD OWNER ELEC					'	' ∎ '	■ ' ' '
● Grantee is a(n): ☐ individual ☐ partnership	Cor	poration	Telephone Num	ber	LL		
(check one) single member LLC multiple member (see instructions)	LLCoth	er				OF	₹
Remanant mailing address after transfer (number and street)						EMPLOYER IDENTIF	CATION NUMBER
11	6 EAST 27	TH STREET, 11	TH FLOOR		8 6	2 1	2 4 0 9 1
City and State			Zip Code				
NEW YORK, NY			'				
			10016			SINGLE MEMBER	R EIN OR SSN
Single member's name if grantee is a single member LLC	-					•	
PROPERTY LOCATION							
Address (number and street)	LOT SEPARA Apt.		RIDER IF ADDITIONA Block	L SPACE IS REQU Lot	IRED #of	Square	Assessed Value
	ND.	Borough	DIUGA	LOI	Floors	Feet	of Property
1312 BEACH CHANNEL DRIVE		QUEENS	15528	5	1	1,400	219,600.00
						·	
			-				
● DATE OF TRANSFER TO GRANTEE: 4/	25/2022			PERCENTAGE O	FINTERE	ST TRANSFERR	ED: 100 %
CONDITION OF TRANSFER. See In	structic	ns					
Check (✓) all of the conditions that apply and fill out the	appropriate s	schedules of this	return. Additionally,	Schedules1 and 2	must be o	completed for all t	ransfers.
a. 🗵Arms length transfer		I	o. 🗖Transf	er by or to a tax exem	npt organizat	ion (complete Sched	tule G)
b. Transfer in exercise of option to purchase			_	er of property partly w			
c. Transfer from cooperative sponsor to cooperative corporation			q. \text{\tin}}\text{\tinx}\text{\tinx}\tint{\text{\tin}\text{\text{\text{\text{\text{\text{\text{\text{\text{\text{\tinit}\xint{\text{\text{\text{\text{\text{\text{\text{\text{\texitin}\text{\tin}}\tint{\text{\text{\text{\text{\text{\text{\text{\text{\text{\text{\text{\text{\text{\text{\text{\text{\text{\texi}\tint{\text{\text{\text{\text{\text{\text{\texi}\tint{\text{\tiin}\tintt{\text{\text{\text{\text{\text{\text{\text{\text{\text{\texi				
d.			r. 🔲Transf	er by borrower solely	as security f	or a debt or a transfe	er by liender solely to return
e,Transfer pursuant to marital settlement agreement or divorce decree (complete Schedule I)			such security s				
f. Deed in lieu of foreclosure (complete Schedule C)			Compl	ete Schedule M)			
g Transfer pursuant to liquidation of an entity (complete Schedule D)				er to a REIT or to a o	orporation or	partnership controlls	ed by a REIT.
 h. Li Transfer from principal to agent, dummy, strawman or conduit or vice-versa (complete Schedule E) 	h.			(Complete Schedule R) u. D Other transfer in connection with financing (describe):			
i. Transfer pursuant to trust agreement or will (attach a c	opy of trust ag	reement or will)	u. 🔟 Other i	ranster in connection	with financir	ng (describe):	
j. D Gift transfer not subject to indebtedness			v.	t or assignment of a	leasebold int	lerest in a tax-free N	IY area
k Gift transfer subject to indebtedness				•			
I Transfer to a business entity in exchange for an interes	st in the busine	ss entity	_	erto an HDFC or an e 	nuty controlle	o by an HDFC, (Com	piele Schedule L)
(complete Schedule F)			xReserved				
m.			yReserved zOther (describe)				
n. L.J Correction deed			z. 🗀 Other (describe)			

-ori	11 NYC-RPI				raye z
(TYPE OF PROPERTY (/)	TYPE OF INTEREST	(√)		
	a.	at RIGHT if you do not intend REC. a.	FeeLeasehold // Leasehold // Easemer Subterra Developi Stock	a document related to this transfer. a document related to this transfer. NON Ild Grant Assignment or Surrender International Rights International Rig	REC.
510	HEDULE 1 - DETAILS OF CONSIDERATION				
COMPLETE THIS SCHEDULE FOR ALL TRANSFERS AFTER COMPLETING THE APPROPRIATE SCHEDULES ON PAGES 5 THROUGH 12. ENTER "ZERO" ON LINE 11 IF THE TRANSFER REPORTED WAS WITHOUT CONSIDERATION.					
1.	Cash		• 1.	3,832,960	00
2.	Purchase money mortgage		• 2.	0	00
	Unpaid principal of pre-existing mortgage(s)			0	00
	Accrued interest on pre-existing mortgage(s)			0	00
	5. Accrued real estate taxes			0	00
6.	Amounts of other liens on property		● 6.	0	00
	Value of shares of stock or of partnership interest received			0	00
	Value of real or personal property received in exchange			0	00
	Amount of Real Property Transfer Tax and/or other taxes or exp which are paid by the grantee	enses of the grantor		113,072	45
	Other (describe):		● 10.	0	00
11.	TOTAL CONSIDERATION (add lines 1 through 10 - must equal of Schedule 2) (see instructions)				45
See instructions for special rules relating to transfers of cooperative units, liquidations, marital settlements and transfers of property to a business entity in return for an interest in the entity.					
S	HEDULE 2 - COMPUTATION OF TAX				

SCHEDULE 2 - COMPUTATION OF TAX		Payment Enclosed —	
A. Payment Pay amount shown on line 15 - See Instruction	5		
. Total Consideration (from line 11, above)	1.	3,946,032	45
2. Excludable liens (see instructions)	• 2.	0	00
3. Consideration (line 1 less line 2)	● 3.	3,946,032	6/
I. Tax Rate (see instructions)	4.	2.6	i25 %
6. HDFC Exemption (see Schedule L, line 15)	5.	0	00
6. Consideration less HDFC Exemption (line 3 less line 5)	6.	3,946,032	•
. Percentage change in beneficial ownership (see instructions)	 7	1	₀₀ %
Taxable consideration (multiply line 6 by line 7)	8.	3,946,032	45
). Tax (multiply line 8 by line 4)	• 9. <u> </u>	103,583	35
Credit (see instructions)	10.	0	00
Transfer tax previously paid (see Schedule L, line 18)	I	0	00
2. Tax due (line 9 less line 10 and 11) (if the result is negative, enter zero)	12.	103,583	35
3. Interest (see instructions)	13.	0	00
4. Penalty (see instructions)	14.	0	00
5. Total Tax Due (add lines 12, 13 and 14)	• 15. \$	103,583	35

SCHEDULE 3 - TRANSFERS INVOLVING MULTIPLE GRANTORS AND/OR GRANTEES

	GRANT	OR(S)	···
	31044		
Name DG PROPERTIES 1 LLC			SOCIAL SECURITY NUMBER
Granfor is a(n): ☐individual ☐partnership ☐d	corporation	Telephone Number	
(check one)	-		OR
Permanent mailing address after transfer (number and street)	ouici	- l	EMPLOYER IDENTIFICATION NUMBER
3008 AVENUE J			8 7 - 4 6 9 3 2 7
City and State		Zip Code	
BROOKLYN, NY		11210	SINGLE MEMBER EIN OR SSN
Single member's name if grantor is a single member LLC			88-1107363
BEACH CHANNEL DRIVE HOLDINGS 2 LLC			00-110/303
Name			SOCIAL SECURITY NUMBER
			I I I I I I I I I I I I I I I I I I I
Grantor is a(n):	corporation	Telephone Number	
(check one) Single member LLC multiple member LLC	other	_	OR
Permanent mailing address after transfer (number and street)	<u></u>		EMPLOYER IDENTIFICATION NUMBER
City and State		Zip Code	
			SINGLE MEMBER EIN OR SSN
Single member's name if grantor is a single member LLC			
	GRANT	EE(S)	
Name BCD HOUSING DEVELOPMENT FUND		·-	SOCIAL SECURITY NUMBER
Name BCD HOUSING DEVELOPMENT FUND	CORPORATION		SOCIAL SECURITY NUMBER
Grantee is a(n): individual partnership	CORPORATION corporation	·-	
Grantee is a(n): individual partnership (check one) Isingle member LLC multiple member LLC	CORPORATION corporation		SOCIAL SECURITY NUMBER OR EMPLOYER IDENTIFICATION NUMBER
Grantee is a(n): individual partnership	CORPORATION corporation		OR EMPLOYER IDENTIFICATION NUMBER
Grantee is a(n):	CORPORATION corporation	Telephone Number	OR
Grantee is a(n): individual partnership [7] (check one)	CORPORATION corporation	Telephone Number Zip Code	OR EMPLOYER IDENTIFICATION NUMBER 8 7 3 6 6 5 8 6
Grantee is a(n): individual partnership [Check one] Isingle member LLC multiple member LLC [Permanent mailing address after transfer (number and street) [131] WEST 25TH FLOCE Ty and State NEW YORK, NY	CORPORATION corporation	Telephone Number	OR EMPLOYER IDENTIFICATION NUMBER
Grantee is a(n):	CORPORATION corporation	Telephone Number Zip Code	OR EMPLOYER IDENTIFICATION NUMBER 8 7 3 6 6 5 8 6
Grantee is a(n): individual partnership [Check one] Isingle member LLC multiple member LLC [Permanent mailing address after transfer (number and street) [131] WEST 25TH FLOCE Ty and State NEW YORK, NY	CORPORATION corporation	Telephone Number Zip Code	OR EMPLOYER IDENTIFICATION NUMBER 8 7 3 6 6 5 8 6
Grantee is a(n): individual partnership [2] (check one) Isingle member LLC multiple member LLC [3] Permanent mailing address after transfer (number and street) [131 WEST 25TH FLC City and State NEW YORK, NY Single member's name if grantee is a single member LLC	CORPORATION corporation	Telephone Number Zip Code	OR EMPLOYER IDENTIFICATION NUMBER 8 7 3 6 6 5 8 6 SINGLE MEMBER EIN OR SSN
Grantee is a(n): individual partnership [Check one] Isingle member LLC multiple member LLC [Permanent mailing address after transfer (number and street) [131] WEST 25TH FLOCE Ty and State NEW YORK, NY	CORPORATION corporation	Telephone Number Zip Code	OR EMPLOYER IDENTIFICATION NUMBER 8 7 3 6 6 5 8 6
Grantee is a (n):	CORPORATION corporation other OOR	Zip Code 10001	OR EMPLOYER IDENTIFICATION NUMBER 8 7 3 6 6 5 8 6 SINGLE MEMBER EIN DR SSN
Grantee is a (n):	CORPORATION corporation other OOR	Telephone Number Zip Code	OR EMPLOYER IDENTIFICATION NUMBER 8 7 3 6 6 5 8 6 SINGLE MEMBER EIN DR SSN
Grantee is a (n): individual partnership Zo (check one) Isingle member LLC Imultiple member LLC Permanent mailing address after transfer (number and street) 131 WEST 25TH FLOCATION City and State NEW YORK, NY Single member's name if grantee is a single member LLC Name Grantee is a (n): individual partnership Check one Isingle member LLC Imultiple mem	CORPORATION corporation other OOR	Zip Code 10001	OR EMPLOYER IDENTIFICATION NUMBER 8 7
Grantee is a (n):	CORPORATION corporation other OOR	Zip Code 10001	OR EMPLOYER IDENTIFICATION NUMBER 8 7
Grantee is a (n): individual partnership Zo (check one) Isingle member LLC Imultiple member LLC Permanent mailing address after transfer (number and street)	CORPORATION corporation other OOR	Zip Code 10001	OR EMPLOYER IDENTIFICATION NUMBER 8 7
Grantee is a (n): individual partnership Zo (check one) Isingle member LLC Imultiple member LLC Permanent mailing address after transfer (number and street) 131 WEST 25TH FLOCATION City and State NEW YORK, NY Single member's name if grantee is a single member LLC Name Grantee is a (n): individual partnership Check one Isingle member LLC Imultiple mem	CORPORATION corporation other OOR	Zip Code 10001 Telephone Number	OR EMPLOYER IDENTIFICATION NUMBER 8 7

GRANTOR'S ATTORNE	ΥV						
Name of Attorney				Telephone Numbe	er		`
				()	1 = -		
Address (number and street)			City and State		Zip Code		
EMPLOYER ,			SOCIAL		- 		
IDENTIFICATION NUMBER		OR	SECURITY NUMBER	[-	, 		
	V T						
GRANTEE'S ATTORNE	1 V				<u></u>	<u> </u>	M
Name of Attorney				Telephone Numbe	er		
·				()			
Address (number and street)			City and State		Zip Code		
EMPLOYER IDENTIFICATION		OR	SOCIAL SECURITY	-	-	• '	
NUMBER			NUMBER				
CERTIFICATION ▼					- <u></u>	turul tak	
		**				u 1	
I swear or affirm that this return, inclu knowledge, a true and complete retu	iding any accompanying schedule	s, affidavits	and attachments	, nas been examined	nd the regulation	the best of my e iccued there	inder
knowledge, a true and complete retu	m made in good raitif, pursuant to	Title 11, Ci	apter 21 of the A	ullillistrative Code a	ind the regulations	s issued theret	muei.
		i					
GRA	NTOR			GRA	NTEE		
Swom to and subscribed to			Sworn to and sul	bscribed to			
Wolf to and subscribed to	92 2000466		o worn to take but	0044.044	86-2124091		
hoforo mo on this day	83-2099466 EMPLOYER IDENTIFICATION NUMBER OR	— ₁	efore me on this	day	EMPLOYER IDENTIFIC	CATION NUMBER OR	
before me on this day	SOCIAL SECURITY NUMBER	'	ciore me on una		SOCIAL SECURITY NU		
	1312 BCD LLC		£		BCD OWN	ER LLC	
of		°	·π	,			
	Name of Grantor	ŀ			Name of Grant	ee	
Signature of Notary	Sign ature of Courter	— ,	ignature of Nota		Signature of Gr	rantee	
Signature of Notary	Signature of Grantor		agnature of Nota	Ty	Signature of Or	antee	
Notary's			Notary's				
stamp or seal		1	stamp or seal				
			\smile				
		Į.					

CERTIFICATION

I swear or affirm that this return, including any accompanying schedules, affidavits and attachments, has been examined by me and is, to the best of myknowledge, a true and complete return made in good faith, pursuant to Title 11, Chapter 21 of the Administrative Code and the regulations issued thereunder.

GRANTORS		
87-4693271	DG PROPERTIES 1 LLC	
EIN/SSN	Name of Grantor	Signature of Grantor
EIN/SSN	Name of Grantor	Signature of Grantor
EIN/SSN	Name of Grantor	Signature of Grantor
EIN/SSN	Name of Grantor	Signature of Grantor
EIN/SSN	Name of Grantor	Signature of Grantor
EIN/SSN	Name of Grantor	Signature of Grantor
EIN/SSN	Name of Grantor	Signature of Grantor
EIN/SSN	Name of Grantor	Signature of Grantor
EIN/SSN	Name of Grantor	Signature of Grantor
GRANTEES	BCD HOUSING DEVELOPMENT FUND CORPORATION	
87-3665864		
EIN/SSN	Name of Grantee	Signature of Grantee
EIN/SSN	Name of Grantee	Signature of Grantee
EIN/SSN	Name of Grantee	Signature of Grantee
EIN/SSN	Name of Grantee	Signature of Grantee
EIN/SSN	Name of Grantee	Signature of Grantee
EIN/SSN	Name of Grantee	Signature of Grantee
EIN/SSN	Name of Grantee	Signature of Grantee
EIN/SSN	Name of Grantee	Signature of Grantee
EIN/SSN	Name of Grantee	Signature of Grantee

Form:

NYC-RPT, New York City Real Property Transfer Tax Return

Transaction: DEED - TRANSFER OF:

13-12 Beach Channel Drive, Far Rockaway, New York [Block: 15528 Lot: 5]

Signature Rider

GRANTOR:

1312 BCD LLC

By:

Name: Steven Vegh

Title: Authorized Signatory

DG PROPERTIES 1 LLC

By:

Name: Mordechai Koslowitz

Title: Authorized Signatory

Sworn to and subscribed to before me this and of March, 2022

Signature of Notary

DANIEL J MULLER
NGTARY PUBLIC-STATE OF NEW YORK
No. 02MU6323809
Qualified in Nassau County
My Commission Expires 04-27-2023

GRANTEE

BCD OWNER LLC,

a New York limited liability company

By: CPG BRC BCD VENTURES LLC,

a New York limited liability company,

its sole member

By: CPG BCD MEMBER LLC,

a New York limited liability company,

its operating member

Ву:

Name: Rick Gropper Title: Managing Member

STATE OF NEW YORK)
COUNTY OF NY)SS.:

On this 5th day of, April 2022, before me, the undersigned, personally appeared Rick Gropper, personally known to me or proved to me on the basis of satisfactory evidence to be the individual whose name is subscribed to the within instrument and acknowledged to me that he executed the same in his capacity, and that by his signature on the instrument, the individual, or the person upon behalf of which the individual acted, executed the instrument.

Notary Public

CYNTHIA BULLOCK
NOTARY PUBLIC-STATE OF NEW YORK
No. 01BU6255845
Qualified in Kings County
My Commission Expires 02-13-2024

[Grantee Signature Page - NYC-RPT]

GRANTEE

BCD HOUSING DEVELOPMENT FUND CORPORATION, a New York not-for-profit

corporation

By:

Name: Lawrence Rosenblatt Title: Vice President

STATE OF NEW YORK

COUNTY OF No.:

On the 2nd day of April , 2022, before me, the undersigned, personally appeared Lawrence Rosenblatt, personally known to me or proved to me on the basis of satisfactory evidence to be the individual whose name is subscribed to the within instrument and acknowledged to me that he executed the same in his capacity, and that by his signature on the instrument, the individual, or the person upon behalf of which the individual acted, executed the instrument.

Notary Public

TARIO K. GEORGE NOTARY PUBLIC-STATE OF NEW YORK No. 01GE6340718 Qualified in Kings County My Commission Expires 04-25-2024

Department of Housing Preservation & Development nyc.gov/hpd

THE CITY OF NEW YORK DEPARTMENT OF HOUSING PRESERVATION AND DEVELOPMENT

AFFIDAVIT IN LIEU OF REGISTRATION STATEMENT

County of New York 1312 BCD LLC	n order nent, as e of the nultiple 7 of the nor (b)
and make this Affidavit as (describe capacity in which affidavit is made) GRANTOR in connection with a deed/Rease/memorandum of lease (delete inapplicable description) which transfer interest in the above real property, that is dated 4/25/2022, and is between 1312 BCD LLC and	n order nent, as e of the nultiple 7 of the nor (b) er 2 of
and make this Affidavit as (describe capacity in which affidavit is made)	n order nent, as e of the nultiple 7 of the nor (b) er 2 of
in connection with a deed/lease/memorandum of lease (delete inapplicable description) which transfer interest in the above real property, that is dated	n order nent, as e of the nultiple 7 of the nor (b) er 2 of
 2) The statements made in the Affidavit are true of my own knowledge, and I submit this Affidavit that this Instrument be accepted for recording without being accompanied by a registration stater such is defined by Article 2 of Subchapter 4 of Chapter 2 of Title 27 of the Administrative Cod City of New York. 3) Exemption from registration is claimed because the Instrument affects neither (a) an entire a dwelling as such is defined by \$27-2004(a)(7) of Article 1 of Subchapter 1, of Chapter 2 of Title 2 Administrative Code of the City of New York and New York State Multiple Dwelling Law \$4(7) a private dwelling as such is defined by \$27-2004 (a) (4) of Article 1 of Subchapter 1 of Chapter 2 of the Administrative Code of the City of New York and of the New York State 1 Dwelling Law \$4(6) that is required to register pursuant to, Article 2 of Subchapter 4 of Chapter 2 of the Administrative Code of the City of New York. The Instrument does not affect a redwelling because it affects the following (check applicable item): a commercial building a condominium unit in a multiple dwelling 	nent, as e of the nultiple 7 of the nor (b) er 2 of
dwelling as such is defined by \$27-2004(a)(7) of Article 1 of Subchapter 1, of Chapter 2 of Title 2 Administrative Code of the City of New York and New York State Multiple Dwelling Law \$4(7) a private dwelling as such is defined by \$27-2004 (a) (4) of Article 1 of Subchapter 1 of Chap Title 27 of the Administrative Code of the City of New York and of the New York State N Dwelling Law \$4(6) that is required to register pursuant to, Article 2 of Subchapter 4 of Chapter 2 27 of the Administrative Code of the City of New York. The Instrument does not affect a 1 dwelling because it affects the following (check applicable item): \[\subseteq \text{ a commercial building} \] \[\subseteq \text{ a one-or two family dwelling whose owner or a family member resides in the dwellin} \] \[\subseteq \text{ a condominium unit in a multiple dwelling} \]	7 of the nor (b) er 2 of
 a one-or two family dwelling whose owner or a family member resides in the dwellin a condominium unit in a multiple dwelling 	of Title
a condominium unit in a multiple dwelling	
cooperative corporation shares relating to a single residential unit in a multiple dwelling	g
	ng
mineral, gas, water, air or other similar rights not affecting a multiple dwelling	
lease of commercial space in a multiple dwelling	
☐ vacant land	
4) I am aware that this Affidavit is required by law to be submitted in order that the Instrument be ro or accepted for recording without being accompanied by a registration statement. I am aware t false statements made in this Affidavit may be punishable as a felony or misdemeanor under Per Article 210 or as an offense under Administrative Code of the City of New York §10-154.	
An all	
Sworn To Before Me This Signature	
Day of APRIL, 2022 Address 3008 AVENUE J BROOKLYN, NY 11210 Address	
Notary Public Telephone #999-999-9999	

Affidavit in Lieu of Registration Statement Additional Grantor(s) / Grantee(s)

Attachment

Property

1312 BEACH CHANNEL DRIVE BLOCK:15528, Lot:5

Grantor(s)

2 DG PROPERTIES 1 LLC

Grantee(s)

2 BCD HOUSING DEVELOPMENT FUND CORPORATION

NYC DEPARTMENT OF FINANCE OFFICE OF THE CITY REGISTER

This page is part of the instrument. The City Register will rely on the information provided by you on this page for purposes of indexing this instrument. The information on this page will control for indexing purposes in the event of any conflict with the rest of the document.



2022050200856017002F0B33

RECORDING AND ENDORSEMENT COVER PAGE

PAGE 1 OF 22

Document ID: 2022050200856017 Document Date: 04-25-2022 Preparation Date: 05-11-2022

Document Type: AGREEMENT Document Page Count: 20

PRESENTER:

PRESTIGE TITLE AGENCY, INC. 55 WEST 39TH STREET, 9TH FLOOR 13274

NEW YORK, NY 10018

212-651-1200

JWHITMORE@PRESTITLE.COM

RETURN TO:

PRESTIGE TITLE AGENCY, INC. 55 WEST 39TH STREET, 9TH FLOOR 13274

NEW YORK, NY 10018

212-651-1200

JWHITMORE@PRESTITLE.COM

PROPERTY DATA

Borough Block Lot Unit Address

QUEENS 15528 1 Entire Lot 21-46 MOTT AVENUE

Property Type: COMMERCIAL REAL ESTATE

Borough Block Lot Unit Address

QUEENS 15528 5 Entire Lot 13-12 BEACH CHANNEL DRIVE

Property Type: COMMERCIAL REAL ESTATE

☒ Additional Properties on Continuation Page

CROSS REFERENCE DATA

CRFN______ or DocumentID_____ or ____ Year___ Reel__ Page____ or File Number____

PARTIES

PARTY 1: BCD HOUSING DEVELOPMENT FUND CORPORAION C/O BOWERY RESIDENTS COMMITTEE,, 131 WEST 25TH STREET, 1TH FLOOR

NEW YORK, NY 10001

|PARTY 2:

BCD OWNER LLC

C/O CAMBER PROPERTY GROUP LLC, 116 EAST 27TH STREET, 11TH FLOOR NEW YORK, NY 10016

FEES AND TAXES

 Mortgage :	
Mortgage Amount:	\$ 0.00
Taxable Mortgage Amount:	\$ 0.00
Exemption:	
TAXES: County (Basic):	\$ 0.00
City (Additional):	\$ 0.00
Spec (Additional):	\$ 0.00
TASF:	\$ 0.00
MTA:	\$ 0.00
NYCTA:	\$ 0.00
Additional MRT:	\$ 0.00
TOTAL:	\$ 0.00
Recording Fee:	\$ 146.00
Affidavit Fee:	\$ 0.00

Filing Fee: \$

NYC Real Property Transfer Tax:

\$ 0.00

NYS Real Estate Transfer Tax:

\$ 0.00

RECORDED OR FILED IN THE OFFICE
OF THE CITY REGISTER OF THE

CITY OF NEW YORK

Recorded/Filed 05-11-2022 14:55 City Register File No.(CRFN):

2022000195866

0.00

Constant Mexica

City Register Official Signature

NYC DEPARTMENT OF FINANCE OFFICE OF THE CITY REGISTER



2022050200856017002C09B3

RECORDING AND ENDORSEMENT COVER PAGE (CONTINUATION)

PAGE 2 OF 22

Document ID: 2022050200856017

Document Date: 04-25-2022

Preparation Date: 05-11-2022

Document Type: AGREEMENT

PROPERTY DATA

Borough Block Lot Unit Address

QUEENS 15528 6 Entire Lot 13-16 BEACH CHANNEL DRIVE

Property Type: COMMERCIAL REAL ESTATE

Borough Block Lot Unit Address

QUEENS 15528 9 Entire Lot 13-24 BEACH CHANNEL DRIVE

Property Type: COMMERCIAL REAL ESTATE

DECLARATION OF INTEREST AND NOMINEE AGREEMENT

THIS DECLARATION OF INTEREST AND NOMINEE AGREEMENT (this "Agreement") is made this April 25, 2022 by and between BCD HOUSING DEVELOPMENT FUND CORPORATION, a New York not-for-profit corporation, organized pursuant to Article XI of the Private Housing Finance Law of the State of New York ("Article XI") and Section 402 of the Not-for-Profit Corporation Law of the State of New York, having its office at c/o Bowery Residents Committee, 131 West 25th Street, 12th Floor, New York, New York 10001 (the "HDFC") and BCD OWNER LLC, a New York limited liability company, having its office at c/o Camber Property Group LLC, 116 East 27th Street, 11th Floor, New York, NY 10016 (the "Company").

WITNESSETH:

WHEREAS, a fee interest in the premises described in Schedule "A" annexed hereto and made a part hereof (the "Property") is being acquired this day by the HDFC, solely as nominee, legal, or record title holder on behalf of the Company for the construction thereon of (i) a 147-unit supportive housing and affordable rental apartment building for individuals and families of low income and (ii) a 200-bed shelter for individuals experiencing homelessness (collectively, the "Project") in accordance with Article XI; and

WHEREAS, a portion of the development of the Project will be financed by certain loans made or to be made to the Company and certain loans may subsequently be made to the Company from time to time thereafter to finance and/or refinance the Property (collectively, the "Loans"); and

WHEREAS, the Company and the HDFC desire that the HDFC hold legal or record title to the Property solely as nominee on behalf of the Company, with the Company retaining all of the equitable and beneficial ownership of the Property and the Project; and

WHEREAS, on or before the date hereof the HDFC was authorized by its Board of Directors to acquire and hold legal or record title to the Property and the Project on behalf of and as nominee of the Company, and the Company shall possess the entire equitable and beneficial ownership interest to the Property and the Project; and

WHEREAS, the parties desire to set forth their agreement and understanding concerning all of the foregoing.

NOW, THEREFORE, in consideration of the sum of Ten and 00/100 Dollars (\$10.00), as well as other good and valuable consideration, the receipt and sufficiency of which are acknowledged, the parties hereby agree as follows:

1. The HDFC's acquisition and holding of legal or record title of the Property were each and all effected and performed by the HDFC solely as a nominee of, and on behalf of the Company. Although the HDFC will hold legal or record title to the Property such title shall only be as nominee legal or record titleholder on behalf of the Company. Moreover, notwithstanding anything to the contrary in its certificate of incorporation, bylaws or other governing documents, the HDFC's sole purpose shall be to hold legal title to the Property solely for the benefit of the

Company. As a result, the parties hereby acknowledge and agree that the Company possesses all equitable and beneficial ownership interest in the Property, and will possess all equitable and beneficial ownership interest in the Project for all purposes (including federal income tax purposes), such that the Company, and not the HDFC shall have an:

- (a) unconditional and exclusive obligation to bear the economic risk of depreciation and diminution in value of the Property and the Project due to obsolescence or exhaustion, and shall bear the risk of loss if the Project is destroyed or damaged;
- (b) unconditional right to receive all economic benefits associated with the Property and the Project (i.e., appreciation and increase in value), including the right to retain all of the net proceeds from any sale or refinancing of the Property and the Project;
- (c) unconditional obligation to keep the Property and the Project in good condition and repair;
- (d) unconditional and exclusive right to the possession of the Property and the Project;
- (e) unconditional obligation to maintain and pay for property and liability insurance coverage on, and such reserves with respect to, the Property and the Project as may be required by the members of the Company and/or any mortgage lenders with respect to the Property and the Project, which coverage shall also include the mortgage lenders, the HDFC and Bowery Residents' Committee, Inc. ("BRC") as named or additional insureds and certificate holders;
- (f) unconditional obligation to pay all taxes levied on, and assessments made with respect to the Property and the Project, as well as the right to challenge such taxes and assessments and receive refunds;
- (g) unconditional and exclusive right to receive rental and any other income or profits from the operation of the Property and the Project, including all of the tax attributes of ownership, including, without limitation, the right to claim depreciation or cost recovery deductions and the right to claim any tax credits, and the right to amortize capital costs and to claim any other federal or state tax benefits attributable to the Project;
- (h) unconditional obligation to pay for all of the capital investment in the Property and the Project;
- (i) unconditional obligation to pay for all maintenance and operating costs in connection with the Property and the Project;
- (j) unconditional and exclusive right to include all income earned from the operation of the Property and the Project, and to claim all tax benefits, deductions and credits generated with respect to the Property and the Project, on its annual federal, state and local tax returns, including low income housing tax credits;
- (k) unconditional and exclusive right to develop the Project and to rent-up, lease, operate, manage, finance and sell the Property and the Project;

- (l) unconditional and exclusive right to enter into any easement agreements and to grant any and all easements in connection with the development and operation of the Property and Project;
- (m) unconditional and exclusive right to enter into contracts, including but not limited to housing assistance payments contracts authorized under Section 8 of the United States Housing Act of 1937, for the receipt of rental or other governmental subsidy payments;
- (n) unconditional obligation to bear the economic risk of loss under the Loans and for the repayment of principal and interest imposed on the HDFC under any of the documents in connection with the Loans.;
- (o) unconditional and exclusive right to make all decisions to exercise all rights and to perform all obligations as declarant and/or unit owner pursuant to any condominium declaration and by laws to which the Property and Project is subject
- (p) unconditional and exclusive right to cause the Project to be subjected to a condominium regime as determined by the Company and to serve as, and to exercise all rights and powers of, a declarant under a condominium declaration to and elect to convey beneficial ownership of any condominium units and to direct HDFC to execute any documents required related to such conveyance; and
- (q) unconditional and exclusive right to enter into, and to have the HDFC's full cooperation in entering into, any easement agreements and to grant any and all easements in connection with the development and operation of the Property and the Project.
- 2. The HDFC hereby agrees to, at the direction of the Company, execute any and all documents necessary to grant to the financial institution or institutions making Loans to the Company, a mortgage or mortgages, and any similar security interests on the Property and the Project, as well as any documents (except for mortgage notes or any other notes), reasonably required by the Company to be executed by the HDFC in connection with the reconstruction of the Property and the operation and management of the Project, provided that the HDFC shall execute such documents for the sole purpose of encumbering its interest in the Property and the Project, and provided further that all such mortgages and other documents shall be non-recourse to the HDFC and to BRC, as its sole member, and the only recourse for satisfaction of any obligations of the HDFC thereunder shall be to the HDFC's interest in the Property.
- 3. The HDFC agrees that all proceeds of any insurance policies and condemnation proceeds received by it, which relate to its ownership of the Property shall be received in its capacity as nominee of the Company and shall, subject to the requirements of mortgages encumbering the Property, be immediately deposited in the Company's name in the Company accounts, including, but not limited to, liability, property, casualty and title insurance proceeds.
- 4. The HDFC has notified all interested third parties, and by its execution and delivery and the recordation of this Agreement further notifies such third parties, that pursuant to this Agreement the HDFC is acting solely as nominee of the Company with respect to the Project and the Property. The HDFC shall provide the Company with evidence of such notification reasonably satisfactory to the Company. The HDFC shall also obtain any written acknowledgments which are

necessary and advisable from all interested third parties with respect to the HDFC holding legal title to the Project and the Property as nominee of the Company.

- 5. The Company shall be the beneficial and equitable owner of the Project and the Property for all purposes (including Federal income tax purposes) and shall have all rights related thereto including, but not limited to, management rights and the right to receive all proceeds from the Project and the Property, including from rents and other moneys from leases, mortgages, pledges, sales, or other dispositions of the Project and the Property. In addition thereto, it shall be in the sole and absolute discretion of the Company to lease, finance, assign, encumber, transfer or sell the Property and/or Project or any portion thereof or interest therein or any right or indicia of ownership in connection therewith and any such lease, financing, assignment, encumbrance, transfer or sale shall not require any consent, approval or other action by HDFC; provided. however, that HDFC hereby agrees that it shall execute and deliver any such documentation, agreements, instruments or similar items as shall be requested by the Company in connection with any such assignment, encumbrance, transfer or sale, subject to any required governmental approvals. The HDFC shall have no right (and the Company shall have the unconditional and exclusive right) to any of the tax attributes of ownership, including, without limitation, the right to claim depreciation or cost recovery deductions and/or the right to claim any low-income housing tax credit described in Section 42 of the Internal Revenue Code of 1986, as amended, and shall have no right to amortize capital costs and/or to claim any other federal or state tax benefits attributable to the Project.
- 6. The HDFC hereby irrevocably and unconditionally agrees, promptly upon (a) the request of the Company, and subject to any required governmental approvals, in each instance, and at the Company's reasonable expense, (i) to execute and deliver to the Company a deed (the "Deed") in proper recordable form transferring and conveying to the Company or its designee all of the HDFC's right, title and interest in and to the Property, and in connection therewith, to execute and deliver all agreements, documents and instruments necessary or advisable, and upon such delivery to the Company or its designee of the Deed, the HDFC would immediately cease all involvement with the Project and the Property and the HDFC and the Company will cooperate with one another to record a termination of this Agreement, (ii) to execute and deliver all agreements, documents and instruments necessary or advisable to effect any benefits arising in connection with and/or issued by the City of New York and/or County in which the Property is located, as applicable pursuant to the applicable provisions of the New York Real Property Tax Law or other applicable law in connection with the Project, and (iii) to execute any other documents required by such other government agency(ies) which may confer benefits to the Project and/or Property, as applicable.
- (b) The HDFC hereby unconditionally and unequivocally constitutes and appoints the Company to be its lawful and true agent and attorney-in-fact coupled with an interest, with full power of substitution either separately or jointly to execute and/or record (i) the Deed, and any other documents or instruments required to convey the Property and the Project on behalf of the HDFC, and (ii) any certificate sale documents, as applicable, in the name, place and stead of the HDFC with the same force and effect as if such Deed and/or certificate sale documents was executed and recorded by the HDFC.

- (c) The parties agree that the HDFC's failure to comply with the provisions of this Agreement shall cause irreparable harm to the Company for which no adequate remedy at law will be available and, in addition to any other available remedies, the Company shall be entitled to the right of specific performance in the event of a breach by the HDFC of the provisions of this Agreement.
- 7. The HDFC agrees that the Company shall have all management authority and control over the Property and the Project with respect to, but not by way of limitation, entering into, performing and enforcing of all leases and other agreements with regard to the assignment, sale, transfer, conveyance, subletting, encumbrance and/or other disposition of the Property or any interest therein or otherwise, and any covenants concerning the Property and Project.
- 8. The HDFC covenants and agrees to perform all acts reasonably requested by the Company in regard to or arising from the ownership, management and/or operation of the Property, provided that the Company reimburses the HDFC for all of its reasonable out-of-pocket expenses in performing such acts.
- 9. The Company and the HDFC each on behalf of themselves and their respective successors and assigns, hereby jointly and severally represent, warrant, acknowledge, covenant and agree as follows:
- (a) Despite the HDFC holding legal title to the Property, the Company shall have complete and exclusive possession and control of the Property and the Project and the HDFC shall not have any right to possess or control the Property or Project;
- (b) The Company is the "owner" and the HDFC is not in any respects an "owner," as such term is defined in Section 2 of the New York Lien Law and for federal tax purposes and the Company is entitled to all tax benefits including depreciation and low income housing tax credits, with respect to the Property;
- (c) The HDFC is not, and shall not be, entitled to receive any proceeds of any of the Loans or equity investments made to the Company, and/or otherwise have any rights, title, interests or benefits from, of, to and/or under any of the Loans and/or equity investments;
- (d) Except pursuant to the express written direction of the Company, the HDFC shall not have any power, right and/or authority to encumber, sell, lien, and/or create or grant any rights and/or interests in or to the Property or the Project, and/or any part or parts thereof, and any sale, encumbrance, lien, right and/or interest purported to be undertaken, created, granted, permitted and/or resulting from any action or inaction of the HDFC in connection with the Property or the Project and/or any part or parts thereof without the Company's express written consent shall be void, unenforceable and of no effect whatsoever and shall not be binding in any manner upon the Company;
- (e) The HDFC shall not have any power, right and/or authority to employ, and/or agree to employ, any persons and/or entities in connection with and/or with respect to the Property or Project, and/or any part or parts thereof, and/or to purchase, and/or agree to purchase any goods, materials and/or services in connection with the Property or Project or any part or parts thereof, and any such employment, purchase and/or agreement to employ or purchase purported

to be made by the HDFC shall be void, unenforceable and of no force or effect and shall not be binding upon the Company;

- (f) [Intentionally omitted];
- (g) The HDFC shall have no rights, powers and/or authority over, with respect to and/or in connection with the Property or Project or any part or parts thereof in any bankruptcy or other proceeding in which the Company may hereafter be a party, and no shareholder, officer, trustee, receiver, administrator, legal representative, regulator or creditor of the HDFC shall have any right, power and/or authority over, with respect to and/or in connection with the Property or Project or any part or parts thereof;
- (h) No actions may be taken by the HDFC nor may the HDFC permit any other person to take any actions which relate to or will impact or affect the Property or Project or any part or parts thereof or any interest therein, except with the prior written consent of the Company, which may be withheld in its sole and absolute discretion. Further, any and all actions taken by the HDFC with respect to the Property or Project or any part or parts thereof shall be taken solely in its capacity as nominee for the Company and not for its own ends or purposes;
- (i) The HDFC shall hold any policy of insurance with respect to the Property and Project and/or any parts thereof that may be issued to it, and all claims and payments to be received thereunder, solely for the benefit of the Company and will take such action under and with respect to such policy or policies as the Company may direct, but at the reasonable expense of the Company. For the avoidance of doubt, all insurance proceeds shall be payable directly to the Company. In the event there is an action in eminent domain, any award in respect thereof, including, without limitation, any settlement proceeds, shall be received by the HDFC as agent for the Company, and all proceeds in respect thereof shall, subject to the requirements of mortgages encumbering the Property, be paid to the Company directly by the governmental authority upon issuance of a letter of direction by the HDFC; provided, however, that to the extent any insurance or condemnation proceeds are paid to the HDFC, the HDFC shall, subject to the requirements of mortgages encumbering the Property, promptly remit to the Company any such proceeds received by the HDFC;
- (j) The HDFC may make no settlement in respect of casualty or any taking in the nature of eminent domain without the express written authorization of the Company;
- (k) The HDFC and the Company each have full power and authority to enter into this Agreement and to comply with all of the terms, provisions and conditions contained in this Agreement;
- (l) Neither the execution, delivery or recording of this Agreement, nor the fulfillment of or compliance with the terms, conditions or provisions of this Agreement, conflicts with, violates or results in a breach of the terms, conditions or provisions of any agreement, instrument, law, rule or regulation of which the HDFC and/or the Company is now a party or by which either or both may be bound or affected, or results in the creation of any lien, charge or encumbrance upon the Property, the Project and/or any part or parts thereof;

- (m) The HDFC shall not, without the prior written consent of the Company and all financial institutions making Loans to the Company and holding a mortgage on the Property, commence a voluntary case under any applicable bankruptcy, insolvency or other similar law now or hereafter in effect, or consent to the entry of an order for relief in an involuntary case under any such law or to the appointment of or taking possession by a receiver, liquidator, assignee, trustee, custodian, sequestrator (or other similar official) of the HDFC of any substantial part of its property, or make any general assignment for the benefit of creditors, or take any action in furtherance of any of the foregoing; and
- (n) So long as the HDFC shall hold record title to the Property and the Project, any and all notices, statements and communications received by the HDFC, as holder of record title with respect to the Property and the Project, shall be promptly delivered to the Company.

10. Miscellaneous Provisions.

- (a) This Agreement shall be governed by and construed in accordance with the laws of the State of New York.
- (b) If any provision of this Agreement shall be or become invalid under any provision of federal, state, or local law, such invalidity shall not affect the validity or enforceability of any other provision hereof.
- (c) This Agreement sets forth the entire agreement between the parties with respect to the subject matter hereof, and no amendment, change or modification shall be effective unless in writing and signed by the parties hereto.
- (d) No party may assign this Agreement, or its rights and/or obligations hereunder, without the express written consent of the other parties; provided, however, that the Company may assign its rights and/or obligations hereunder to an affiliate.
 - (e) Intentionally omitted.
- (f) Unless otherwise specified, notices required to be given by any party to the others under this Agreement shall be in writing and personally delivered or sent by registered or certified mail, return receipt requested, or overnight mail to the following addresses:

Notices to the Company shall be sent to:

BCD OWNER LLC c/o Camber Property Group LLC 116 East 27th Street, 11th Floor New York, NY 10016 Attention: Rick Gropper

With a copy to:

Nixon Peabody LLP Tower 46 55 West 46th Street New York, NY 10036 Attention: Aaron Yowell, Esq.

Notices to the HDFC shall be sent to:

BCD Housing Development Fund Corporation 131 West 25th Street, 12th Floor New York, New York 10001 Attn: Nicole Clare

- (g) Unless otherwise specified, consents required to be given by any party to the others under this Agreement shall be in writing, given pursuant to the notice provisions and to the addresses set forth in Section 10(f).
- (h) The waiver of a breach of any provision of this Agreement by any party shall not operate or be construed as a waiver of any subsequent breach. All waivers must be given in writing and no party shall be deemed to have waived its rights hereunder without a writing specifically stating such waiver.
- (i) No party is authorized to act as agent for the other or to incur any liability or dispose of any assets in the name of or on behalf of the others unless expressly provided in this Agreement or specifically authorized in writing by the party which will be responsible for the obligation.
- (j) Any third party may rely on this Agreement with respect to the rights and obligations of the Company and the HDFC hereunder. Notwithstanding the foregoing, no party shall be deemed to be a third party beneficiary hereunder.

(k) [Intentionally omitted.]

- (l) Notwithstanding anything contained herein to the contrary, if there is an Event of Default (as defined in any City, State or Federal loan documents, including but not limited to mortgages, regulatory agreements and financing commitments (each a "Government Financing Document")) under any Government Financing Document (as such term is defined herein), the HDFC shall have the right, following notice to the Company, to enter the Property and take such other actions with respect to the Property as may be necessary to cure the default as agent for and on behalf of the Company, provided that the Company or any party providing financing to the Project is not diligently acting to cure such default.
- (m) This Agreement shall become effective as of the date hereof and shall continue in full force and effect for at least the longest term of any applicable regulatory agreement or for such longer term as may be permitted under New York State Law, or until terminated by mutual written agreement of the parties or otherwise terminated in accordance with the terms of this Agreement (and the HDFC and the Company will cooperate with one another to record a termination of this Agreement), or as required by New York State Law.

11. Indemnity

The Company shall defend (with counsel of the Company's choosing) the HDFC and BRC, indemnify the HDFC and BRC and hold the HDFC and BRC (and their agents, directors, officers and employees) harmless from and against, and pay, any liability, loss, damage and/or expense (including the reasonable attorneys' fees) actually incurred by the HDFC and/or BRC in connection with the Property, the Project, this Agreement, any other agreement relating to the Project, except in the case of the HDFC's or BRC's gross negligence, breach of this Agreement or willful misconduct. This indemnity shall survive any expiration or termination of this Agreement.

[signature page follows]

IN WITNESS WHEREOF, the parties hereto have executed this Declaration of Interest and Nominee Agreement as of the date and year first written above.

BCD HOUSING DEVELOPMENT FUND CORPORATION, a New York not-for-profit

corporation

By: Name: Lawrence Rosenblatt

Title: Vice President

BCD OWNER LLC,

a limited liability company

By: CPG BRC BCD VENTURES LLC,

a New York limited liability company,

its sole member

By: CPG BCD MEMBER LLC,

a New York limited liability company,

its operating member

By:

Name: Rick Gropper

Title: Authorized Signatory

IN WITNESS WHEREOF, the parties hereto have executed this Declaration of Interest and Nominee Agreement as of the date and year first written above.

BCD HOUSING DEVELOPMENT FUND CORPORATION, a New York not-for-profit corporation

By: ______ Name: Lawrence Rosenblatt

Title: Vice President

BCD OWNER LLC,

a limited liability company

By: CPG BRC BCD VENTURES LLC,

a New York limited liability company,

its sole member

By: CPG BCD MEMBER LLC,

a New York limited liability company,

its operating member

By:

Name: Rick Gropper

Title: Authorized Signatory

STATE OF NEW YORK ()
COUNTY OF New York) SS:
On the 22nd day of April 2022, before me, the undersigned, a Notary Public in and
or said State, personally appeared Lawrence Rosenblatt, personally known to me or proved to me on the basis of satisfactory evidence to be the individual whose name is subscribed to the within instrument and acknowledged to me that he executed the same in his capacity, and that by his signature on the instrument, the individual, or the person upon behalf of which the individual acted, executed the instruments. TARIQ K. GEORGE NOTARY PUBLIC-STATE OF NEW YORK No. 01GE6340718 Qualified in Kings County My Commission Expires 04-25-2024 My Commission Expires 04-25-2024
STATE OF NEW YORK)) SS:
COUNTY OF
On theday of2022, before me, the undersigned, a Notary Public in and or said State, personally appeared, Rick Gropper , personally known to me or proved to me on the basis of satisfactory evidence to be the individual whose name is subscribed to the within instrument and acknowledged to me that he executed the same in his capacity, and that by his signature on the instrument, the individual, or the person upon behalf of which the individual acted, executed the instruments.
Notary Public Commission Expires:

STATE OF NEW YORK))\$S:
COUNTY OF	
or said State, personally appea he basis of satisfactory eviden and acknowledged to me that	2022, before me, the undersigned, a Notary Public in and ared Lawrence Rosenblatt, personally known to me or proved to me on noce to be the individual whose name is subscribed to the within instrument the executed the same in his capacity, and that by his signature on the the person upon behalf of which the individual acted, executed the
	Notary Public Commission Expires:
	Солинавіон Ехриса.
STATE OF NEW YORK)
COUNTY OF New York) SS:)
said State, personally appeared satisfactory evidence to be t acknowledged to me that he ex	April 2022, before me, the undersigned, a Notary Public in and or I, Rick Gropper, personally known to me or proved to me on the basis of the individual whose name is subscribed to the within instrument and secuted the same in his capacity, and that by his signature on the instrument, bon behalf of which the individual acted, executed the instruments. Notary Public Commission Expires:

CYNTHIA BULLOCK
NOTARY PUBLIC-STATE OF NEW YORK
No. 01 BU6255845
Qualified in Kings County
My Commission Expires 02-13-2024

SCHEDULE A

(see attached legal description)

SCHEDULE A (Description)

Title Number: 13274A-C-FA-Q

AS TO PART OF OLD LOT 1:

ALL that certain plot, piece or parcel of land, situate, lying and being in the Borough and County of Queens, City and State of New York, bounded and described as follows:

BEGINNING at a point on the Easterly side of Beach Channel Drive, distant 61.56 feet Northerly from the corner formed by the intersection of the Easterly side of Beach Channel Drive with the Northerly side of Mott Avenue, said point of beginning being where the Northerly line of land of William Wells intersects the Easterly side of Beach Channel Drive;

RUNNING THENCE Easterly on a line forming an interior angle of 107 degrees 03 minutes 12.9 seconds with the Easterly side of Beach Channel Drive a distance of 41.30 feet;

THENCE Northerly at right angles to the last described course, 4 feet;

THENCE Easterly at right angles to the last described course, 18.30 feet Actual (18.33 Tax map);

THENCE Southerly at right angles to the last described course, 4 feet;

THENCE Easterly at right angles to the last described course, 21.03 feet;

THENCE Northerly at right angles to the last described course, 31.14 feet;

THENCE Westerly parallel with Mott Avenue, 42 feet;

THENCE Westerly 41.18 feet to the Easterly side of Beach Channel Drive at a point distant 19.62 feet Northerly from the point or beginning when measured along the Easterly side of Beach Channel Drive;

THENCE Southerly along the Easterly side of Beach Channel Drive, 19.62 feet to the point or place of BEGINNING.

SCHEDULE A (Description)

Title Number: 13274A-C-FA-Q

AS TO LOT 5:

ALL that certain plot, piece or parcel of land, situate, lying and being in the Borough and County of Queens, City and State of New York, bounded and described as follows:

BEGINNING at a point on the Westerly side of Redfern Avenue, distant 91.14 feet Northerly from the corner formed by the intersection of the Westerly side of Redfern Avenue and the Northerly side of Mott Avenue:

RUNNING THENCE Northerly along the Westerly side of Redfern Avenue, 77.98 feet;

THENCE Westerly on a line forming an interior angle of 81 degrees 59 minutes 14.6 seconds with the westerly side of Redfern Avenue a distance of 78.59 feet;

THENCE Southwesterly on a line forming an interior angle of 126 degrees 29 minutes 20 seconds with the last described course a distance of 6.22 feet;

THENCE Westerly at right angles to the Easterly side of Beach Channel Drive, 78.42 feet to the Easterly side of Beach Channel Drive;

THENCE Southerly along the Easterly side of Beach Channel Drive, 40.29 feet;

THENCE Easterly on a straight line 41.18 feet to a point distant 123.95 feet Westerly from the point of beginning when measured on a line parallel with Mott Avenue;

THENCE Easterly parallel with Mott Avenue, 123.95 feet to the Westerly side of Redfern Avenue, the point or place of BEGINNING.

SCHEDULE A (Description)

Title Number: 13274A-C-FA-Q

PERIMETER DESCRIPTION:

All that certain plot piece or parcel of land situate lying and being in the Borough and County of Queens, City and State of New York bounded and described as follows:

BEGINNING at a point on the Westerly side of Redfern Avenue (60 feet wide), distant 91.14 feet Northerly from the corner formed by the intersection of the Westerly side of Redfern Avenue with Northerly side of Mott Avenue (60 feet wide) as said Avenues are shown on City Final Maps;

RUNNING THENCE Northerly along the Westerly side of Redfern Avenue, 79.98 feet Actual (77.98 feet Tax map) to a point;

RUNNING THENCE Westerly along a line forming an angle of 81 degrees 59 minutes 14.6 seconds on the Southwest with Westerly side of Redfern Avenue 78.59 feet to a point;

RUNNING THENCE Southwesterly along a line forming an angle of 126 degrees 29 minutes 20 seconds on the Southeast with the last mentioned course, 6.22 feet to a point;

RUNNING THENCE Westerly along a line forming an angle of 126 degrees 29 minutes 20 seconds on the Northwest with the last mentioned course and at right angles to the Easterly side of Beach Channel Drive (80 feet wide), 78.42 feet to the Easterly side Beach Channel Drive;

RUNNING THENCE Southerly along the Easterly side of Beach Channel Drive, 18.10 feet to a point;

RUNNING THENCE Southwesterly continuing along the Easterly side of Beach Channel Drive and along a line forming an angle of 207 degrees 06 minutes 52.5 seconds on the Southeast with the last mentioned course, 32.91 feet to a point;

RUNNING THENCE Southerly continuing along the Easterly side of Beach Channel Drive and along a line forming an angle of 152 degrees 53 minutes 7.5 seconds on the Northeast with the last mentioned course, 8.90 feet Actual (7.89 feet Tax map) to a point;

RUNNING THENCE Easterly along a line forming an angle of 107 degrees 03 minutes 13 seconds on the Northeast, with the Easterly side of Beach Channel Drive, 41.30 feet Actual (41.38 feet Tax map) to a point;

RUNNING THENCE Northerly at right angles to the last mentioned course, 4.00 feet to a point;

RUNNING THENCE Easterly at right angles to the last mentioned course, 18.30 feet Actual (18.33 feet Tax map) to a point;

RUNNING THENCE Southerly at right angles to the last mentioned course, 4.00 feet to a point;

RUNNING THENCE Westerly at right angles to the last mentioned course, 21.00 feet to a point;

SCHEDULE A (Description)

Title Number: 13274A-C-FA-Q

RUNNING THENCE Northerly at right angles to the last mentioned course, 31.14 feet Actual (31.17 feet Tax map) to a point being 90 feet North of the Northerly side of Mott Avenue;

RUNNING THENCE Easterly at right angles to the last mentioned course and parallel with the Northerly side of Mott Avenue and 90 feet North of Mott Avenue, 82.00 feet to the Westerly side of Redfern Avenue the point or place of BEGINNING.

SCHEDULE A (Description)

Title Number: 13274A-C-FA-Q

AS TO LOT 6:

ALL that certain plot, piece or parcel of land, situate, lying and being in the Fifth Ward of the Borough and County of Queens, City and State of New York, bounded and described as follows:

BEGINNING at a point on the Easterly side of Beach Channel Drive (80 feet wide) distant 181.44 feet Actual (181.25 feet Deed) (181.34 feet Tax map) Southerly from the corner formed by the intersection of the South side of 50.0 feet right of way by the City of New York (Dix Avenue) with the Easterly side of Beach Channel Drive;

RUNNING THENCE Easterly at right angles to the Easterly side of Beach Channel Drive, 168.79 feet Actual (168.88 feet, deed) to the Westerly side of Redfern Avenue (60 feet wide);

THENCE Southerly along the Westerly side of Redfern Avenue (60 feet wide), 57.97 feet Actual (57.96 feet Deed);

THENCE Westerly North 67 degrees 31 minutes 00 seconds West on a line forming an interior angle of 98 degrees 00 minutes 44.5 seconds with the Westerly side of Redfern Avenue, 78.59 feet Actual (78.70 feet Deed);

THENCE Southwesterly South 58 degrees 58 minutes 20 seconds West on a line forming an exterior angle of 126 degrees 29 minutes 20 seconds with the preceding course, 6,22 feet:

THENCE Westerly North 67 degrees 31 minutes 00 seconds West on a line forming an interior angle of 126 degrees 29 minutes 20 seconds with the preceding course, 78.42 feet to the Easterly side of Beach Channel Drive;

THENCE Northerly along the Easterly side of Beach Channel Drive 62.40 feet to the point or place of BEGINNING.

SCHEDULE A (Description)

Title Number: 13274A-C-FA-Q

AS TO LOT 9:

All that certain plot, piece or parcel of land situate, lying and being in the Borough of Queens, County of Queens, City and State of New York, bounded and described as follows:

BEGINNING at a point on the Easterly side of Beach Channel Drive (80 feet wide) formerly known as Regina Boulevard and formerly known as Sheridan Boulevard distant 114.71 feet, South of the corner formed by the intersection of the Easterly side of Beach Channel Drive with the Southerly side of Dix Place (as open and in use 50 feet wide);

RUNNING THENCE Easterly and parallel with said Southerly side of Dix Place a distance of 178.01 feet Actual (178.02 feet Deed) (178 feet Tax Map) to a point;

THENCE Southerly on a line forming an interior angle with the last mentioned course of 82 degrees 23 minutes 5 seconds a distance of 66.12 feet Actual (66.07 feet Deed) (66.03 feet Tax Map) to a point;

THENCE Westerly on a line forming an interior angle with the last mentioned course of 98 degrees 00 minutes 45.4 seconds a distance of 168.79 feet Actual (168.28 feet Deed) to the said Easterly side of Beach Channel Drive;

THENCE Northerly along said Easterly side of Beach Channel Drive a distance of 66.73 feet Actual (66.63 feet Tax Map) to point or place of BEGINNING.

Attachment D: Survey to Support Requested Minor Modification in Site Acreage



PR.....PEDESTRIAN RAMP

TB.....TOP OF BANK ELEVATION

TW.....ELEVATION AT TOP OF WALL

RET.....RETAINING

Φ.....TRAFFIC LIGHT

TEL....TELEPHONE

d.....TRAFFIC SIGN

UP.....UTILITY POLE

TP.....TREE PIT

12"G......GAS MAIN WITH SIZE

12"S......SEWER MAIN WITH SIZE

......CATCH BASIN

FIRE MANHOLE

@GAS MANHOLE

SSEWER MANHOLE

WWATER MANHOLE

STEAM MANHOLE

STV.....STEAM VALVE

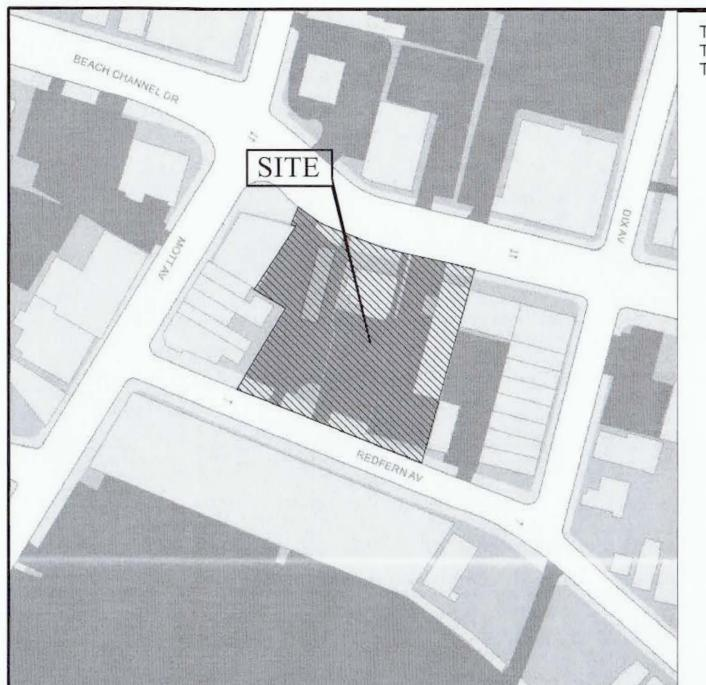
TR.....TRAFFIC VAULT

\$14TREE WITH SIZE

TRAFFIC FLOW

MHYDRANT

TELEPHONE MANHOLE



VICINITY MAP NOT TO SCALE

LEGAL DESCRIPTION

PRESENT TAX LOT 5:

AS TO PART OF OLD LOT 1:

ALL that certain plot, piece or parcel of land, situate, lying and being in the Borough and County of Queens, City and State of New York, bounded and described as

BEGINNING at a point on the Easterly side of Beach Channel Drive, distant 61.56 feet Northerly from the corner formed by the intersection of the Easterly side of Beach Channel Drive with the Northerly side of Mott Avenue, said point of beginning being where the Northerly line of land of William Wells intersects the Easterly side of Beach Channel Drive;

RUNNING THENCE Easterly on a line forming an interior angle of 107 degrees 03 minutes 12.9 seconds with the Easterly side of Beach Channel Drive a distance of

THENCE Northerly at right angles to the last described course, 4 feet; THENCE Easterly at right angles to the last described course, 18.30 feet Actual

THENCE Southerly at right angles to the last described course, 4 feet;

THENCE Easterly at right angles to the last described course, 21.03 feet;

THENCE Westerly parallel with Mott Avenue, 42 feet;

THENCE Westerly 41.18 feet to the Easterly side of Beach Channel Drive at a point distant 19.62 feet Northerly from the point or beginning when measured along the

THENCE Northerly at right angles to the last described course, 31.14 feet;

THENCE Southerly along the Easterly side of Beach Channel Drive, 19.62 feet to the point or place of BEGINNING.

AS TO LOT 5:

Easterly side of Beach Channel Drive:

ALL that certain plot, piece or parcel of land, situate, lying and being in the Borough and County of Queens, City and State of New York, bounded and described as

BEGINNING at a point on the Westerly side of Redfern Avenue, distant 91.14 feet Northerly from the corner formed by the intersection of the Westerly side of Redfern Avenue and the Northerly side of Mott Avenue;

RUNNING THENCE Northerly along the Westerly side of Redfern Avenue, 77.98

THENCE WESTERLY on a line forming an interior angle of 81 degrees 59 minutes 14.6 seconds with the westerly side of Redfern Avenue a distance of 78.59 feet;

THENCE Southwesterly on a line forming an interior angle of 126 degrees 29

minutes 20 seconds with the last described course a distance of 6.22 feet;

THENCE Westerly at right angles to the Easterly side of Beach Channel Drive, 78.42 feet to the Easterly side of Beach Channel Drive;

THENCE Southerly along the Easterly side of Beach Channel Drive, 40.29 feet;

THENCE Easterly on a straight line 41.18 feet to a point distant 123.95 feet Westerly from the point of beginning when measured on a line parallel with Mott

THENCE Easterly parallel with Mott Avenue, 123.95 feet to the Westerly side of Redfern Avenue, the point or place of BEGINNING.

TAX LOT 6:

ALL that certain plot, piece or parcel of land, situate, lying and being in the Fifth Ward of the Borough and County of Queens, City and State of New York, bounded and described as follows:

BEGINNING at a point on the Easterly side of Beach Channel Drive (80 feet wide) distant 181.44 feet Actual (181.25 feet Deed) (181.34 feet Tax map) Southerly from the corner formed by the intersection of the South side of 50.0 feet right of way by the City of New York (Dix Avenue) with the Easterly side of Beach Channel Drive:

RUNNING THENCE Easterly at right angles to the Easterly side of Beach Channel Drive, 168.79 feet Actual (168.88 feet Deed) to the Westerly side of Redfern Avenue (60 feet wide);

THENCE Southerly along the Westerly side of Redfern Avenue (60 feet wide), 57.97 feet Actual (57.96 feet Deed);

THENCE Westerly North 67 degrees 31 minutes 00 seconds west on a line orming an interior angle of 98 degrees 00 minutes 44.5 seconds with the Westerly side of Redfern Avenue, 78.59 feet Actual (78.70 feet Deed); THENCE Southwesterly South 58 degrees 58 minutes 20 seconds West on a

line forming an exterior angle of 126 degrees 29 minutes 20 seconds with the preceding course, 6.22 feet;

THENCE Westerly North 67 degrees 31 minutes 00 seconds West on a line forming an interior angle of 126 degrees 29 minutes 20 seconds with the preceding course, 78.42 feet to the Easterly side of Beach Channel Drive;

THENCE Northerly along the Easterly side of Beach Channel Drive 62.40 feet to the point or place of BEGINNING.

ALTA/NSPS LAND TITLE SURVEY

PERIMETER DESCRIPTION: PRESENT LOT 5

last mentioned course, 32.91 feet to a point;

All that certain plot piece or parcel of land situate lying and being in the Borough and County of Queens, City and State of New York bounded and described as follows:

BEGINNING at a point on the Westerly side of Redfern Avenue (60 feet wide), distant 91.14 feet Northerly from the corner formed by the intersection of the Westerly side of Redfern Avenue with Northerly side of Mott Avenue (60 feet wide) as said Avenues are shown on City Final Maps;

RUNNING THENCE Northerly along the Westerly side of Redfern Avenue, 79.98 feet Actual (77.98 feet Tax map) to a point;

RUNNING THENCE Westerly along a line forming an angle of 81 degrees 59 minutes 14.6 seconds on the Southwest with Westerly side of Redfern Avenue 78.59 feet to a point;

RUNNING THENCE Southwesterly along a line forming an angle of 126 degrees 29 minutes 20 seconds on the Southeast with the last mentioned course, 6.22 feet to a point;

RUNNING THENCE Westerly along a line forming an angle of 126 degrees 29 minutes 20 seconds on the Northwest with the last mentioned course and at right angles to the Easterly side of Beach Channel Drive (80 feet wide), 78.42 feet to the Easterly side Beach Channel Drive;

RUNNING THENCE Southwesterly continuing along the Easterly side of Beach Channel Drive and along a line forming an angle of 207 degrees 06 minutes 52.5 seconds on the Southeast with the

RUNNING THENCE Southerly along the Easterly side of Beach Channel Drive, 18.10 feet to a

RUNNING THENCE Southerly continuing along the Easterly side of Beach Channel Drive and along a line forming an angle of 152 degrees 53 minutes 7.5 seconds on the Northeast with the last mentioned course, 8.90 feet Actual (7.89 feet Tax map) to a point;

RUNNING THENCE Easterly along a line forming an angle of 107 degrees 03 minutes 13 seconds on the Northeast, with the Easterly side of Beach Channel Drive, 41.30 feet Actual (41.38 feet Tax

RUNNING THENCE Northerly at right angles to the last mentioned course, 4.00 feet to a point;

RUNNING THENCE Easterly at right angles to the last mentioned course, 18.30 feet Actual (18.33 feet Tax map) to a point;

RUNNING THENCE Westerly at right angles to the last mentioned course, 21.00 feet to a point;

RUNNING THENCE Northerly at right angles to the last mentioned course, 31.14 feet Actual (31.17

feet Tax map) to a point being 90 feet North of the Northerly side of Mott Avenue;

RUNNING THENCE Southerly at right angles to the last mentioned course, 4.00 feet to a point;

RUNNING THENCE Easterly at right angles to the last mentioned course and parallel with the Northerly side of Mott Avenue and 90 feet North of Mott Avenue, 82.00 feet to the Westerly side of Redfern Avenue the point or place of BEGINNING.



LEGEND

CLF......CHAIN LINK FENCE

NOTES:

GP......GUARD POLE ASPH....ASPHALT GV.....GAS VALVE BK.....BRICK IF.....IRON FENCE

BSMT....BASEMENT INL......CATCH BASIN INLET ELEVATION SFCR....STEEL FACED CURB ROUND CC.....CURB CUT CCR......CONCRETE CURB ROUND INV......SEWER INVERT ELEVATION ILLIGHT POLE CD.....CELLAR DOOR

MB.....MAIL BOX

PM.....PARKING METER

CO......CATCH BASIN CLEAN OUT MHU......UNKNOWN MANHOLE OF.....OIL FILL CONC.....CONCRETE OHW.....OVERHEAD WIRES CRF.....CHAIN ROPE FENCE P.....POLE CWA.....CELLAR WINDOW AREA DR.....DRAIN

VU.....VALVE UNKNOWN EL....ELEVATION PMULT...POLE, MULTIPLE USAGE VLTU.....VAULT UNKNOWN FAB......FIRE ALARM BOX PEL.....PARAPET ELEVATION VP.....VENT PIPE FC.....FILL CAP REL....ROOF ELEVATION FL EL....FLOOR ELEVATION WV.....WATER VALVE MONITORING WELL

1. BELOW GRADE ENCROACHMENTS AND VAULTS IF ANY NOT LOCATED.

2. THERE ARE 12 STRIPED PARKING SPACES ON THE PREMISES. 3. THE PREMISES IS SERVED BY GAS, WATER, ELECTRICITY, TELEPHONE AND SANITARY SEWER LINES INSTALLED IN STREET. 4. THE PREMISES HAS ACCESS TO REDFERN AVENUE AND BEACH CHANNEL DRIVE.

5. THERE IS NO EVIDENCE OF CONSTRUCTION OR EARTH MOVING.

6. THERE IS NO EVIDENCE OF CHANGES IN STREET RIGHT OF WAY LINE AND NO EVIDENCE OF STREET OR SIDEWALK CONSTRUCTION OR REPAIR. 7. NO EVIDENCE OF WETLANDS OBSERVED. 8. NO EVIDENCE OF CEMETERIES OR BURIAL GROUNDS FOUND. 9. THE PROPERTY DESCRIBED HEREIN IS THE SAME PROPERTY DESCRIBED IN

WITH AN EFFECTIVE DATE OF AUGUST 25, 2020 AND AMENDED JANUARY 20, 2022. 10. THE STREET ADDRESS OF THE SUBJECT PROPERTY IS 13-12, 13-16 & 13-24 BEACH CHANNEL DRIVE, QUEENS, NY.

PRESTIGET TITLE AGENCY INC. COMMITMENT NO. 13274A-FA-Q, 13274B-FA-Q, 13274C-FA-Q.

LOT COVERAGE: 11. THE PERIMETER DESCRIPTION OF LOT 5 AND THE DESCRIPTIONS OF LOTS 6 AND 9 FORM MATHEMATICALLY CLOSED FIGURES.

YARD REQUIREMENTS:

RIM......RIM ELEVATION SEWER MANHOLE 12"W......WATER MAIN WITH SIZE

ZONING INFORMATION: ZONING DISTRICT: R6 -RESIDENTIAL, DFR-DOWNTOWN FAR ROCKAWAY DISTRICT, C2-4 COMMERCIAL

FRONT YARD: NONE SIDE YARD: NONE REAR YARD: 30 FEET BEYOND 100 FEET OF STREET CORNER

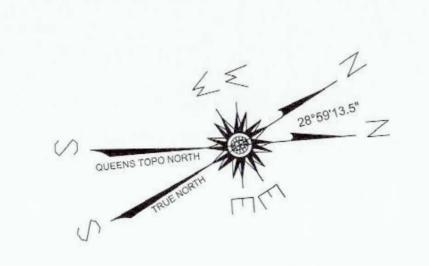
HEIGHT REQUIREMENTS: MAX. BUILDING HEIGHT: 125 FEET OR 12 STORIES LOT DIMENSIONS:

MINIMUM LOT SIZE: 1,700 SQUARE FEET MINIMUM LOT WIDTH: 18 FEET 100% FOR CORNER LOTS, 65% OTHER LOTS DENSITY REQUIREMENTS:

FLOOR AREA RATIO (FAR): 3.44 4.6 FOR INCLUSIONARY PARKING REQUIREMENTS: NONE REQUIRED FOR 100% AFFORDABLE HOUSING

ZONING ANALYSIS REPORT DATED 2-10-2022, PROJECT # 20224406-01. THIS SURVEYOR DOES NOT ASSUME ANY RESPONSIBILITY AS TO ACCURACY OR COMPLETENESS OF THIS INFORMATION.

THE ABOVE ZONING INFORMATION AS PER "DRACO INTERNATIONAL"



SURVEYOR'S CERTIFICATE

To: Prestige Title Agency, Inc., First American Title Insurance Company, Citibank, N.A. its successors and/or assigns as their interests may appear, Wilmington Trust, National Association, BCD Owner LLC, BCD Shelter Owner LLC, BCD Housing Development Fund Corporation, New York City Department of Housing Preservation and Development and The City of New York, its successors and or assigns;

This is to certify that this map or plat and the survey on which it is based were made in accordance with the 2021 Minimum Standard Detail Requirements for ALTA/NSPS Land Title Surveys, jointly established and adopted by ALTA and NSPS, and includes Items 1, 2, 3, 4, 6(a)(b), 7(a)(b)(1)(c), 8, 9, 10, 11, 13, 14, 16, 17, 18, 19 of Table A thereof. The fieldwork was completed on 11/05/2021

SCHEDULE B ITEMS No Survey Related Items.

TAX LOT 9:

All that certain plot, piece or parcel of land situate, lying and being in the Borough of Queens, County of Queens, City and State of New York, bounded and described as follows:

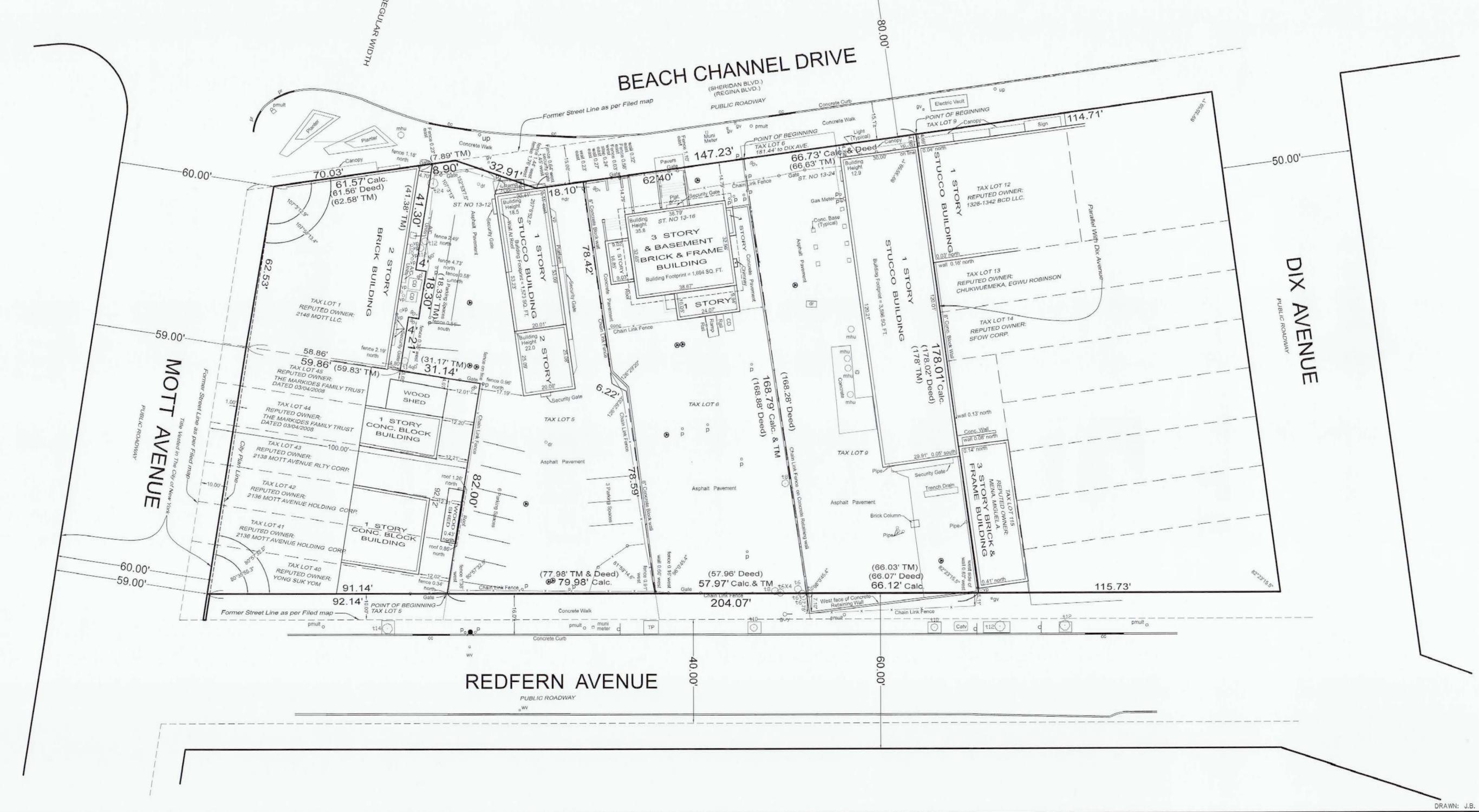
BEGINNING at a point on the Easterly side of Beach Channel Drive (80 feet wide) formerly known as Regina Boulevard and formerly known as Sheridan Boulevard distant 114.71 feet, South of the corner formed by the intersection of the Easterly side of Beach Channel Drive with the Southerly side of Dix Place (as open and in use 50 feet wide);

RUNNING THENCE Easterly and parallel with said Southerly side of Dix Place a distance of 178.01 feet Actual (178.02 feet Deed) (178 feet Tax map)

THENCE Southerly on a line forming an interior angle with the last mentioned course of 82 degrees 23 minutes 5 seconds a distance of 66.12 feet Actual (66.07 feet Deed) (66.03 feet Tax map) to a point;

THENCE Westerly on a line forming an interior angle with the last mentioned course of 98 degrees 00 minutes 45.4 seconds a distance of 168.79 feet Actual (168.28 feet Deed) to the said Easterly side of Beach Channel Drive;

THENCE Northerly along said Easterly side of Beach Channel Drive a distance of 66.73 feet Actual (66.63 feet Tax map) to the point or place of BEGINNING.



ALTA-NSPS LAND TITLE SURVEY ONLY COPIES FROM THE ORIGINAL OF THIS SURVEY MARKED WITH AN ORIGINAL OF THE LAND SURVEYOR'S INKED SEAL OR HIS EMBOSSED SEAL SHALL BE CONSIDERED TO BE VALID TRUE COPIES CERTIFICATIONS INDICATED HEREON SHALL RUN ONLY TO THE PERSON FOR WHOM THE SURVEY IS PREPARED AND ON HIS BEHALF TO THE TITLE COMPANY, GOVERNMENTAL AGENCY AND LENDING INSTITUTION LISTED HEREON, AND TO THE ASSIGNEES OF THE LENDING INSTITUTION, CERTIFICATIONS ARE NOT TRANSFERABLE TO ADDITIONAL INSTITUTIONS OR SUBSEQUENT OWNERS

DESCRIPTION

MONTROSE SURVEYING CO., LLP. CITY & LAND SURVEYORS 116 20 METROPOLITAN AVE * RICHMOND HILL NY 11418-1090 * (748) 849-0600

ALL RIGHTS RESERVED 2021



CITY OF NEW YORK COUNTY: QUEENS TAX BLOCK 15528 TAX LOT 5, 6 & 9 SCALE: 1" = 20'

ESTABLISHED 1876 * SUCCESSOR TO:

B.G. MEINIKHEIM C.S.+C.U. POWELL C.E., C.S.+L.C.L. SMITH C.S.+NATHAN CAMPBELL C.E., C.S.+A.U. WHITSON C.E., C.S.+ WILLIAM L. SAVACOOL C.E., L.S., C.S. *A.U. WHITSON INC, C.E., C.S. *G. WEBER L.S., C.S. *C. STIDOLPH R.A., L.S. *WHITSON & POWELL INC. P.E., L.S., C.S. *KELLER & POWELL P.E., L.S., C.S. *LOUIS MONTROSE C.E., L.S., C.S. *FRED J. POWELL P.E., L.S., C.S. *



NYC DEPARTMENT OF FINANCE OFFICE OF THE CITY REGISTER

This page is part of the instrument. The City Register will rely on the information provided by you on this page for purposes of indexing this instrument. The information on this page of any conflict with the rest of the document.

TOTAL:

Recording Fee:

Affidavit Fee:

\$

\$

\$

0.00

67.00

0.00



will control for indexing purposes in the event 2022050200856006001EEA0F RECORDING AND ENDORSEMENT COVER PAGE PAGE 1 OF 8 Document ID: 2022050200856006 Document Date: 04-25-2022 Preparation Date: 05-02-2022 Document Type: DEED Document Page Count: 6 PRESENTER: **RETURN TO:** PRESTIGE TITLE AGENCY, INC. NIXON PEABODY LLP 55 WEST 39TH STREET, 9TH FLOOR 55 W 46TH STREET NEW YORK, NY 10036 13274 NEW YORK, NY 10018 Attn: Aaron J. Yowell, Esq. 212-651-1200 JWHITMORE@PRESTITLE.COM PROPERTY DATA Borough Block Lot Ūnit Address **OUEENS** 15528 9 Entire Lot 1324 BEACH CHANNEL DRIVE **Property Type:** COMMERCIAL REAL ESTATE **CROSS REFERENCE DATA** CRFN DocumentID or Year Reel Page or File Number **PARTIES GRANTOR/SELLER: GRANTEE/BUYER:** 1324 BCD LLC BCD OWNER LLC 3008 AVENUE J 116 EAST 27TH STREET, 11TH FLOOR BROOKLYN, NY 11210 NEW YORK, NY 10016 ☑ Additional Parties Listed on Continuation Page FEES AND TAXES Mortgage: Filing Fee: Mortgage Amount: 0.00 250.00 NYC Real Property Transfer Tax: Taxable Mortgage Amount: 0.00 Exemption: 108,438.85 TAXES: County (Basic): 0.00 NYS Real Estate Transfer Tax: City (Additional): \$ 0.00 26,854.75 Spec (Additional): \$ 0.00 RECORDED OR FILED IN THE OFFICE TASF: \$ 0.00 OF THE CITY REGISTER OF THE MTA: \$ 0.00 CITY OF NEW YORK NYCTA: \$ 0.00 Recorded/Filed 05-11-2022 14:55 Additional MRT: \$ 0.00

City Register File No.(CRFN):

2022000195855

City Register Official Signature

NYC DEPARTMENT OF FINANCE OFFICE OF THE CITY REGISTER



2022050200856006001CE88F

RECORDING AND ENDORSEMENT COVER PAGE (CONTINUATION)

PAGE 2 OF 8

Document ID: 2022050200856006

Document Date: 04-25-2022

Preparation Date: 05-02-2022

Document Type: DEED

PARTIES

GRANTOR/SELLER:

DG PROPERTIES 1 LLC 3008 AVENUE J

BROOKLYN, NY 11210-3838

PARTIES

GRANTEE/BUYER:

BCD HOUSING DEVELOPMENT FUND CORPORATION 131 WEST 25TH FLOOR NEW YORK, NY 10001

Bargain and Sale Deed

Without Covenants Against Grantor's Acts

1324 BCD LLC, as to 90%

and

DG PROPERTIES 1 LLC, as to 10%

Grantor

to

BCD HOUSING DEVELOPMENT FUND CORPORATION, as nominee for BCD Owner LLC

Grantee

SECTION:

59

BLOCK:

15528

LOT:

9

COUNTY:

Queens

RECORD AND RETURN TO:

Nixon Peabody LLP 55 W 46th Street

New York, NY 10036

Attn: Aaron J. Yowell, Esq.

T (212) 940-3161

F (866) 741-0715

Email: ayowell@nixonpeabody.com

Bargain and Sale Deed

THIS INDENTURE, made as of the 2 day of April, 2022 between 1324 BCD LLC, a New York limited liability company, having an address at 3008 Avenue J, Brooklyn, New York 11210, as to a 90% interest, and DG Properties 1 LLC a New York limited liability company, having an address at 3008 Avenue J, Brooklyn, New York 11210, as to a 10% interest, each holding their respective interests as tenants in common (collectively "Grantor") and BCD Housing Development Fund Corporation, a New York not-for-profit corporation organized pursuant to Article XI of the Private Housing Finance Law of the State of New York ("Article XI") and Section 402 of the Not-for-Profit Corporation Law of the State of New York, having its principal office at c/o Bowery Residents' Committee, Inc., 131 West 25th Floor, New York, New York 10001, as nominee for BCD Owner LLC, a New York limited liability company, having an address at 116 East 27th Street, 11th Floor, New York, New York 10016 ("Grantee").

WITNESSETH:

That Grantor, in consideration of Ten Dollars (\$10.00) and other valuable consideration paid by Grantee, does hereby grant and release unto Grantee, the heirs or successors and assigns of Grantee forever, all that plot, piece or parcel of land, with the buildings and improvements thereon erected, situate, lying and being in the Borough of Queens, County of Queens, City and State of New York (the "Premises"), as more particularly described on Exhibit A annexed hereto and made a part hereof.

SAID Premises being and intended to be the same premises conveyed to Grantor by deed from 1324 BCD LLC, dated April 25, 2022, and being submitted for recording in the Office of the City Register of the City of New York immediately prior to the recording of this deed.

TOGETHER WITH all right, title and interest, if any, of Grantor in and to any streets and roads abutting the above described premises to the center lines thereof;

TOGETHER WITH the appurtenances and all the estate and rights of Grantor in and to said premises; and

TO HAVE AND TO HOLD the Premises herein granted unto Grantee, the heirs or successors and assigns of Grantee, forever.

AND Grantor, in compliance with Section 13 of the Lien Law, covenants that Grantor will receive the consideration for this conveyance and will hold the right to receive such consideration as a trust fund to be applied first for the purpose of paying the cost of the improvements at the Premises and will apply the same first to the payment of the cost of the improvements before using any part of the total of the same for any other purpose.

[REMAINDER OF PAGE INTENTIONALLY LEFT BLANK]

IN WITNESS WHEREOF, Grantor has duly executed this deed the day and year first above written.

GRANTOR:

1324 BCD LLG,

a New York/Imited liability company

By:

Name: Steven Vegh

Title: Authorized Signatory

DG PROPERTIES 1 LLC,

a New York limited liability company

Bv:

Name: Mordechai Koslowitz

Title: Authorized Signatory

STATE OF	New Yo	rle ,	
COUNTY OF)	ss.:

On the day of March in the year 2022, before me, the undersigned, a Notary Public in and for said State, personally appeared Steven Vegh, personally known to me or proved to me on the basis of satisfactory evidence to be the individual whose name is subscribed to the within instrument and acknowledged to me that he executed the same in his capacity, and that by his signature on the instrument, the individual, or the person upon behalf of which the individual acted, executed the instrument.

			10
New York			Notary Public (SEAL)
STATE OF Nasser)	60 *	DANIEL J MULLER NOTARY PUBLIC-STATE OF NEW YORK
COUNTY OF)	SS.:	No. 02MU6323809 Qualified in Nassau County

On the day of March in the year 2022, before me, the undersigned, a Notary Public in and for said State, personally appeared Mordechai Koslowitz, personally known to me or proved to me on the basis of satisfactory evidence to be the individual whose name is subscribed to the within instrument and acknowledged to me that he executed the same in his capacity, and that by his signature on the instrument, the individual, or the person upon behalf of which the individual acted, executed the instrument.

Notary Public (SEAL)

Alm VM

DANIEL J MULLER

NOTARY PUBLIC-STATE OF NEW YORK

No. 02MU6323809

Qualified in Nassau County

My Commission Expires 04-27-2023

PRESTIGE TITLE AGENCY, INC.

SCHEDULE A (Description)

Title Number: 13274C-FA-Q

All that certain plot, piece or parcel of land situate, lying and being in the Borough of Queens, County of Queens, City and State of New York, bounded and described as follows:

BEGINNING at a point on the Easterly side of Beach Channel Drive (80 feet wide) formerly known as Regina Boulevard and formerly known as Sheridan Boulevard distant 114.71 feet, South of the corner formed by the intersection of the Easterly side of Beach Channel Drive with the Southerly side of Dix Place (as open and in use 50 feet wide);

RUNNING THENCE Easterly and parallel with said Southerly side of Dix Place a distance of 178.02 feet to a point;

THENCE Southerly on a line forming an interior angle with the last mentioned course of 82 degrees 23 minutes 5 seconds a distance of 66.07 feet (description) 66.03 feet (actual) to a point;

THENCE Westerly on a line forming an interior angle with the last mentioned course of 98 degrees 00 minutes 45.4 seconds a distance of 169.28 feet to the said Easterly side of Beach Channel Drive;

THENCE Northerly along said Easterly side of Beach Channel Drive a distance of 66.73 feet to point or place of BEGINNING.

NYC DEPARTMENT OF FINANCE OFFICE OF THE CITY REGISTER



2022050200856006001S248E

SUPPORTING DOCUMENT COVER PAGE

PAGE 1 OF 1

Document ID: 2022050200856006

Document Date: 04-25-2022

Preparation Date: 05-02-2022

Document Type: DEED

ASSOCIATED TAX FORM ID: 2022030800992

SUPPORTING DOCUMENTS SUBMITTED:

Page Count
DEP CUSTOMER REGISTRATION FORM FOR WATER AND SEWER BILLING

1

RP - 5217 REAL PROPERTY TRANSFER REPORT

1



The City of New York
Department of Environmental Protection
Bureau of Customer Services
59-17 Junction Boulevard
Flushing, NY 11373-5108

Customer Registration Form for Water and Sewer Billing

Property and Owner Information:

(1) Property receiving service: BOROUGH: QUEENS

BLOCK: 15528

LOT: 9

(2) Property Address: 1324 BEACH CHANNEL DRIVE, QUEENS, NY 11691

(3) Owner's Name:

BCD OWNER LLC

Additional Name:

BCD HOUSING DEVELOPMENT FUND CORPORATION

Affirmation:



Your water & sewer bills will be sent to the property address shown above.

Customer Billing Information:

Please Note:

- A. Water and sewer charges are the legal responsibility of the owner of a property receiving water and/or sewer service. The owner's responsibility to pay such charges is not affected by any lease, license or other arrangement, or any assignment of responsibility for payment of such charges. Water and sewer charges constitute a lien on the property until paid. In addition to legal action against the owner, a failure to pay such charges when due may result in foreclosure of the lien by the City of New York, the property being placed in a lien sale by the City or Service Termination.
- B. Original bills for water and/or sewer service will be mailed to the owner, at the property address or to an alternate mailing address. DEP will provide a duplicate copy of bills to one other party (such as a managing agent), however, any failure or delay by DEP in providing duplicate copies of bills shall in no way relieve the owner from his/her liability to pay all outstanding water and sewer charges. Contact DEP at (718) 595-7000 during business hours or visit www.nyc.gov/dep to provide us with the other party's information.

Owner's Approval:

The undersigned certifies that he/she/it is the owner of the property receiving service referenced above; that he/she/it has read and understands Paragraphs A & B under the section captioned "Customer Billing Information"; and that the information supplied by the undersigned on this form is true and complete to the best of his/her/its knowledge.

Print Name of 0	Owner:	
Signature:	m	Date (mm/dd/yyyy)
Name and Title	of Donor Cinning for Owner if applies	able:

Name and Title of Person Signing for Owner, if applicable:

C3. Book CREACTER C5. CREACTER	Month Day Year		REAL PROPERTY TRA STATE OF NEW STATE BOARD OF REAL PROPERTY STATE BOARD OF FEAL PROPERTY STATE OF THE PROPER	YORK OPERTY SERVICES
PROPERTYINFORMATION				
1. Property 1324 BEACH CHAIL STREET NUMBER STREET		Qt	JEENS BOROUGH	11691 ZIP CODE
2. Buyer BCD OWNER LLC Name LASTNAME / COMPANY		FIRST NAME		
BCD HOUSING DEVELOPMENT FI LAST NAME / COMPANY 3. Tax Indicate where future Tax Bills are to be sent	UND CORPORATION	FIRST NAME	.	
Billing if other than buyer address (at bottom of form) Address	LAST NAME / COMPANY		FIRST NAME	
STREET NUMBER AND STREET NAME 4. Indicate the number of Assessment Roll parcels transferred on the deed	# of Parcels OR P	4A. P	st Stanning Board Approval - N/A for Gricultural District Notice - N/A for	
5. Deed Property Size FRONT FEET X DEPTH	ORACRES	6. Ov	k the boxes below as they apply vnership Type is Condominium w Construction on Vacant Land	
8. Seller Name 1324 BCD LLC LAST NAME / COMPANY	<u></u>	FIRST NAME		
DG PROPERTIES 1 LLC LAST NAME / COMPANY		FIRST NAME		
	al Vacant Land E		Entertainment / Amusement] Community Service]	Industrial Public Service
SALE INFORMATION		_	re of these conditions as appli	cable to transfer:
10. Sale Contract Date 9 Mont 11. Date of Sale / Transfer 4 Mont	/ 25 / 2022	B Sale Between C One of the B	n Relatives or Former Relatives n Related Companies or Partners uyers is also a Seller er is Government Agency or Lendi ot Warranty or Bargain and Sale (ng Institution
12. Full Sale Price \$ 4 0 (Full Sale Price is the total amount paid for the properly This payment may be in the form of cash, other properly mortgages or other obligations.) Please round to the results of the properly mortgages or other obligations.	y or goods, or the assumption of	F Sale of Fracti G Significant Cl H Sale of Busin I Other Unusu:	ional or Less than Fee Interest (S nange in Property Between Taxabl less is Inctuded in Sale Price al Factors Affecting Sale Price (S	pecify Below) le Status and Sale Dates
13. Indicate the value of personal property included in the sale		J ✓ None		
ASSESSMENT INFORMATION - Data should refle	ct the latest Final Assessment	Roll and Tax Bill		-
15. Building Class G. W 16. Total	Assessed Value (of all parcels	s in transfer)	1 ,8	6 7 5 0
17. Borough, Block and Lot / Roll Identifier(s) (If m	ore than three, attach sheet wi	th additional identifier(s))	
OUFENS 15528 9	•	1	•	1

CERTIFICATION

I certify that all of the items of information entered on this form are true and correct (to the best of my knowledge and belief) and understand that the making of any willful false statement of material fact herein will subject me to the provisions of the penal law relative to the making and filing of false instruments.

BUYER				BUYER'S ATTORN	EY	
					•	
BUYER SIGNATURE 116 EAST 27TH STREET, 11TH FLOOR		ATE	LAST NAME	FIRST	NAME	
STREET NUMBER STREET NAME (AF	TER SALE)		AREA CODE	TELEPHONE NUMBER		
NEW YORK	NY	10016		SELLER		
CITY OR TOWN	STATE	ZIP CODE	SELLER SIGNATURE		DATE	

Buyer Signature

Date

CERTIFICATION

I certify that all of the items of information entered on this form are true and correct (to the best of my knowledge and belief) and understand that the making of any willful false statement of material fact herein will subject me to the provisions of the penal law relative to the making and filing of false instruments.

ROYEKS		SELLEKS		
Buyer Signature	Date	Seller Signature	Date	
Buyer Signature	Date	Seller Signature	Date	
Buyer Signature	Date	Seller Signature	Date	
Buyer Signature	Date	Seller Signature	Date	
Buyer Signature	Date	Seller Signature	Date	
Buyer Signature	Date	Seller Signature	Date	
Buyer Signature	Date	Seller Signature	Date	
Buyer Signature	Date	Seller Signature	Date	
Buyer Signature	Date	Seiler Signature	Date ·	
Buyer Signature	Date	Seller Signature	Date	
Buyer Signature	Date	Seller Signature	Date	
Buyer Signature	Date	Seller Signature	Date	
Buyer Signature	Date	Seller Signature	Date	
Buyer Signature	Date	Seller Signature	Date	
Buyer Signature	Date	Seller Signature	Date	
Buyer Signature	Date	Seller Signature	Date	
Buyer Signature	Date	Seller Signature	Date	
Buyer Signature	Date	Seller Signature	Date	
Buyer Signature	Date	Seller Signature	Date	

Seller Signature

Date

Form:

Real Property Transfer Report (RP-5217)

Transaction: DEED - TRANSFER OF:

13-24 Beach Channel Drive, Far Rockaway, New York [Block: 15528 Lot: 9]

Signature Rider

I certify that all of the items of information entered on this form are true and correct (to the best of my knowledge and belief) and I understand that the making of any willful false statement of material fact herein will subject me to the provisions of the penal law relative to the making and filing of false instruments.

SELLER:

1324 BCD LL

By:

Name: Steven Vegh

Title: Authorized Signatory

DG PROPERTIES 1 LLC

By:

Name: Mordechai Koslowitz Title: Authorized Signatory

BUYER

BCD OWNER LLC, a New York limited liability company

By: CPG BRC BCD VENTURES LLC, a New York limited liability company, its sole member

By: CPG BCD MEMBER LLC, a New York limited liability company, its operating member

By:

Name: Rick Gropper
Title: Authorized Signatory

STATE OF NEW YORK)

COUNTY OF NY)

On this 5th day of April , 2022, before me, the undersigned, personally appeared Rick Gropper, personally known to me or proved to me on the basis of satisfactory evidence to be the individual whose name is subscribed to the within instrument and acknowledged to me that he executed the same in his capacity, and that by his signature on the instrument, the individual, or the person upon behalf of which the individual acted, executed the instrument.

CYNTHIA BULLOCK
NOTARY PUBLIC-STATE OF NEW YORK
No. 01BU6255845
Qualified in Kings County
My Commission Expires 02-13-2024

BUYER

BCD HOUSING DEVELOPMENT FUND CORPORATION, a New York not-for-profit

corporation

Name: Lawrence Rosenblatt

Title: Vice President

STATE OF NEW YORK

COUNTY OF New (John)

On the 22nd day of April , 2022, before me, the undersigned, personally appeared Lawrence Rosenblatt, personally known to me or proved to me on the basis of satisfactory evidence to be the individual whose name is subscribed to the within instrument and acknowledged to me that they executed the same in their capacity, and that by their signature on the instrument, the individual, or the person upon behalf of which the individual acted, executed the instrument.

Notary Public:

TARIQ K. GEORGE
NOTARY PUBLIC-STATE OF NEW YORK
No. 01GE6340718

Qualified in Kings County

My Commission Expires 04-25-2024

NYC DEPARTMENT OF FINANCE OFFICE OF THE CITY REGISTER

This page is part of the instrument. The City Register will rely on the information provided by you on this page for purposes of indexing this instrument. The information on this page will control for indexing purposes in the event of any conflict with the rest of the document.

TOTAL:

Recording Fee:

Affidavit Fee:

\$

\$

\$

0.00

67.00

0.00



will control for indexing purposes in the event 2022050200856005001EEA4B RECORDING AND ENDORSEMENT COVER PAGE PAGE 1 OF 8 Document ID: 2022050200856005 Document Date: 04-25-2022 Preparation Date: 05-02-2022 Document Type: DEED Document Page Count: 6 PRESENTER: **RETURN TO:** PRESTIGE TITLE AGENCY, INC. NIXON PEABODY LLP 55 WEST 39TH STREET, 9TH FLOOR 55 W 46TH STREET NEW YORK, NY 10036 13274 NEW YORK, NY 10018 Attn: Aaron J. Yowell, Esq. 212-651-1200 JWHITMORE@PRESTITLE.COM PROPERTY DATA Borough Block Lot Ūnit Address **OUEENS** 15528 6 Entire Lot 1316 BEACH CHANNEL DRIVE **Property Type:** COMMERCIAL REAL ESTATE **CROSS REFERENCE DATA** CRFN DocumentID or Year Reel Page or File Number **PARTIES GRANTOR/SELLER: GRANTEE/BUYER:** WRA 1316 LLC BCD OWNER LLC 3008 AVENUE J 116 EAST 27TH STREET, 11TH FLOOR BROOKLYN, NY 11210 NEW YORK, NY 10016 ☑ Additional Parties Listed on Continuation Page FEES AND TAXES Mortgage: Filing Fee: Mortgage Amount: 0.00 250.00 Taxable Mortgage Amount: 0.00 NYC Real Property Transfer Tax: Exemption: 93,359.84 TAXES: County (Basic): 0.00 NYS Real Estate Transfer Tax: City (Additional): \$ 0.00 23,120.50 Spec (Additional): \$ 0.00 RECORDED OR FILED IN THE OFFICE TASF: \$ 0.00 OF THE CITY REGISTER OF THE MTA: \$ 0.00 CITY OF NEW YORK NYCTA: \$ 0.00 Recorded/Filed 05-11-2022 14:55 Additional MRT: \$ 0.00 City Register File No.(CRFN):

Genette M Still

City Register Official Signature

2022000195854

NYC DEPARTMENT OF FINANCE OFFICE OF THE CITY REGISTER



2022050200856005001CE8CB

RECORDING AND ENDORSEMENT COVER PAGE (CONTINUATION)

PAGE 2 OF 8

Document ID: 2022050200856005

Document Date: 04-25-2022

Preparation Date: 05-02-2022

Document Type: DEED

PARTIES

GRANTOR/SELLER: DG PROPERTIES 1 LLC 3008 AVENUE J

BROOKLYN, NY 11210

PARTIES

GRANTEE/BUYER:

BCD HOUSING DEVELOPMENT FUND CORPORATION 131 WEST 25TH FLOOR NEW YORK, NY 10001

Bargain and Sale Deed

Without Covenants Against Grantor's Acts

WRA 1316 LLC, as to 90%

and

DG PROPERTIES 1 LLC, as to 10%

Grantor

to

BCD HOUSING DEVELOPMENT FUND CORPORATION, as nominee for BCD Owner LLC Grantee

SECTION: 59 BLOCK: 15528

LOT: 6

COUNTY: Queens

RECORD AND RETURN TO:

Nixon Peabody LLP 55 W 46th Street New York, NY 10036 Attn: Aaron J. Yowell, Esq. T (212) 940-3161 F (866) 741-0715

Email: ayowell@nixonpeabody.com

Bargain and Sale Deed

THIS INDENTURE, made as of the 2 day of April, 2022 between WRA 1316 LLC, a New York limited liability company, having an address at 3008 Avenue J, Brooklyn, New York 11210, as to a 90% interest, and DG Properties 1 LLC a New York limited liability company, having an address at 3008 Avenue J, Brooklyn, New York 11210, as to a 10% interest, each holding their respective interests as tenants in common (collectively "Grantor") and BCD Housing Development Fund Corporation, a New York not-for-profit corporation organized pursuant to Article XI of the Private Housing Finance Law of the State of New York ("Article XI") and Section 402 of the Not-for-Profit Corporation Law of the State of New York, having its principal office at c/o Bowery Residents' Committee, Inc., 131 West 25th Floor, New York, New York 10001, as nominee for BCD Owner LLC, , a New York limited liability company, having an address at 116 East 27th Street, 11th Floor, New York, New York, New York 10016 ("Grantee").

WITNESSETH:

That Grantor, in consideration of Ten Dollars (\$10.00) and other valuable consideration paid by Grantee, does hereby grant and release unto Grantee, the heirs or successors and assigns of Grantee forever, all that plot, piece or parcel of land, with the buildings and improvements thereon erected, situate, lying and being in the Borough of Queens, County of Queens, City and State of New York (the "Premises"), as more particularly described on Exhibit A annexed hereto and made a part hereof.

SAID Premises being and intended to be the same premises conveyed to Grantor by deed from WRA 1316 LLC, dated April 2 2022, and being submitted for recording in the Office of the City Register of the City of New York immediately prior to the recording of this deed.

TOGETHER WITH all right, title and interest, if any, of Grantor in and to any streets and roads abutting the above described premises to the center lines thereof;

TOGETHER WITH the appurtenances and all the estate and rights of Grantor in and to said premises; and

TO HAVE AND TO HOLD the Premises herein granted unto Grantee, the heirs or successors and assigns of Grantee, forever.

AND Grantor, in compliance with Section 13 of the Lien Law, covenants that Grantor will receive the consideration for this conveyance and will hold the right to receive such consideration as a trust fund to be applied first for the purpose of paying the cost of the improvements at the Premises and will apply the same first to the payment of the cost of the improvements before using any part of the total of the same for any other purpose.

[REMAINDER OF PAGE INTENTIONALLY LEFT BLANK]

IN WITNESS WHEREOF, Grantor has duly executed this deed the day and year first above written.

GRANTOR:

WRA 1316, LLC,

a New York limited liability company

By:

Name: Steven Vegh

Title: Authorized Signatory

DG PROPERTIES 1 LLC, a New York limited liability company

By:

Name: Mordechai Koslowitz

Title: Authorized Signatory

STATE OF New York COUNTY OF Nassa)		
COUNTY OF NASON) ss.:)		
On the day of M. Public in and for said State, personal to me on the basis of satisfactory ev within instrument and acknowledged his signature on the instrument, the acted, executed the instrument.	lly appeared St vidence to be the d to me that he	even Vegh, personate individual whose executed the same	e name is subscribed to the in his capacity, and that by
DANIEL J MULLE NOTARY PUBLIC-STATE OF No. 02MU632380 Qualified in Nassau Co My Commission Expires 04	NEW YORK 9 ounty		Public (SEAL)
STATE OF NO)		

On the 25 day of March in the year 2022, before me, the undersigned, a Notary Public in and for said State, personally appeared Mordechai Koslowitz, personally known to me or proved to me on the basis of satisfactory evidence to be the individual whose name is subscribed to the within instrument and acknowledged to me that he executed the same in his capacity, and that by his signature on the instrument, the individual, or the person upon behalf of which the individual acted, executed the instrument.

ss.:

Notary Public (SEAL)

DANIEL J MULLER
NOTARY PUBLIC-STATE OF NEW YORK
No. 02MU6323809
Qualified in Nassau County
My Commission Expires 04-27-2023

COUNTY OF Nasson

PRESTIGE TITLE AGENCY, INC.

SCHEDULE A (Description)

Title Number: 13274B-FA-Q

ALL that certain plot, piece or parcel of land, situate, lying and being in the Fifth Ward of the Borough and County of Queens, City and State of New York, bounded and described as follows:

BEGINNING at a point on the Easterly side of Beach Channel Drive (80 feet wide) distant 181.25 feet Southerly from the corner formed by the intersection of the South side of 50.0 feet, deed (181.34 feet tax map) right of way by the City of New York (Dix Avenue) with the Easterly side of Beach Channel Drive;

RUNNING THENCE Easterly at right angles to the Easterly side of Beach Channel Drive, 168.88 feet, deed (168.79 feet tax map) to the Westerly side of Redfern Avenue (60 feet wide);

THENCE Southerly along the Westerly side of Redfern Avenue (60 feet wide), 57.96 feet;

THENCE Westerly North 67 degrees 31 minutes 00 seconds West on a line forming an interior angle of 98 degrees 00 minutes 44.5 seconds with the Westerly side of Redfern Avenue, 78.70 feet, deed (78.59 feet tax map);

THENCE Southwesterly South 58 degrees 58 minutes 20 seconds West on a line forming an exterior angle of 126 degrees 29 minutes 20 seconds with the preceding course, 6.22 feet;

THENCE Westerly North 67 degrees 31 minutes 00 seconds West on a line forming an interior angle of 126 degrees 29 minutes 20 seconds with the preceding course, 78.42 feet to the Easterly side of Beach Channel Drive;

THENCE Northerly along the Easterly side of Beach Channel Drive 62.40 feet to the point or place of BEGINNING.

NYC DEPARTMENT OF FINANCE OFFICE OF THE CITY REGISTER



20220302000300030013240

SUPPORTING DOCUMENT COVER PAGE

PAGE 1 OF 1

Document ID: 2022050200856005

Document Date: 04-25-2022

Preparation Date: 05-02-2022

Document Type: DEED

ASSOCIATED TAX FORM ID: 2022030800980

SUPPORTING DOCUMENTS SUBMITTED:

Page Count

DEP CUSTOMER REGISTRATION FORM FOR WATER AND SEWER BILLING RP - 5217 REAL PROPERTY TRANSFER REPORT

1 1



The City of New York
Department of Environmental Protection
Bureau of Customer Services
59-17 Junction Boulevard
Flushing, NY 11373-5108

Customer Registration Form for Water and Sewer Billing

	Pr	operty and Owi	ner Informatio	on:			
	(1)	Property receiving	g service: BOROI	UGH: QUEENS	BLOCK: 15528	LOT: 6	
	(2)	Property Address	s: 1316 BEACH C	HANNEL DRIVE, QUEENS,	NY 11691		
	(3)	Owner's Name:	BCD OWNER LI	LC			
		Additional Name:	BCD HOUSING	DEVELOPMENT FUND COR	RPORATION		
Affirn	natio	n:					_
	√	Your water & sewe	er bills will be ser	nt to the property address s	shown above.		
Custo	mer	Billing Informa	tion:				_
Ple	ease l	Note:					
Α.	sewe other charg to pa	r service. The own arrangement, or a ges constitute a lien y such charges who	ner's responsibility iny assignment on the property en due may resul	responsibility of the owner y to pay such charges is of responsibility for paymer until paid. In addition to led the in foreclosure of the lien Service Termination.	not affected by any leas nt of such charges. Wate gal action against the ow	e, license or er and sewer mer, a failure	
В.	an al mana way at (7	ternate mailing ac aging agent), howevelieve the owner fr	ddress. DEP wil ver, any failure o rom his/her liabilit	rice will be mailed to the or Il provide a duplicate copy or delay by DEP in providir ty to pay all outstanding wa s or visit www.nyc.gov/de	of bills to one other part ng duplicate copies of bil ater and sewer charges.	ty (such as a Is shall in no Contact DEP	
Owne	r's A	pproval:					
has	read	and understands Pa	aragraphs A & B	owner of the property rece under the section captione is form is true and comple	ed "Customer Billing Infor	mation"; and that the	
Pri	nt Nan	ne of Owner:					
Sig	nature	:			_Date (mm/dd/yyyy)		
Nar	ne an	d Title of Person Sig	gning for Owner,	if applicable:			

FOR CITY USE ONLY C1. County Code C2. Date Deed Month Day Year C3. Book C7. C4. Page C5. CRFN	REAL PROPERTY TRANSFER REPORT STATE OF NEW YORK STATE BOARD OF REAL PROPERTY SERVICES RP - 5217NYC
PROPERTY INFORMATION	
1. Property 1316 BEACH CHANNEL DRIVE Coation STREET NUMBER STREET NAME	QUEENS 11691 BORGUIGH ZIP CODE
2. Buyer Name BCD OWNER LLC	FIRST NAME
BCD HOUSING DEVELOPMENT FUND CORPORATION LAST NAME / COMPANY	FIRST NAME
3. Tax Indicate where future Tax Bills are to be sent Billing if other than buyer address (at bottom of form) LAST NAME / COMPANY	FIRST NAME
4. Indicate the number of Assessment Roll parcels transferred on the deed # of Parcels OR	Part of a Parcel 4A. Planning Board Approval - N/A for NYC 4B. Agricultural District Notice - N/A for NYC Check the boxes below as they apply:
5. Deed Property FRONT FEET X DEPTH OR ACRES	6. Ownership Type is Condominium
8. Seller WRA 1316 LLC LAST NAME / COMPANY DG PROPERTIES 1 LLC	FIRST NAME
9. Check the box below which most accurately describes the use of the property A One Family Residential C Residential Vacant Land E Non-Residential Vacant Land F	y at the time of sale: ✓ Commercial G Entertainment / Amusement I I Industrial Apartment H Community Service J Public Service
SALEINFORMATION	14. Check one or more of these conditions as applicable to transfer:
10. Sale Contract Date 9 / 23 / 2020 Month Day Year	A Sale Between Relatives or Former Relatives B Sale Between Related Companies or Partners in Business C One of the Buyers is also a Seller
11. Date of Sale / Transfer 4 / 25 / 2022	D Buyer or Seller is Government Agency or Lending Institution E Deed Type not Warranty or Bargain and Sale (Specify Below)
12. Full Sale Price \$ 3 4 5 4 4 1 0 { Full Sale Price is the total amount paid for the property including personal property.	F Sale of Fractional or Less than Fee Interest (Specify Below) G Significant Change in Property Between Taxable Status and Sale Dates H Sale of Business is Included in Sale Price
This payment may be in the form of cash, other property or goods, or the assumption mortgages or other obligations.) Please round to the nearest whole dollar amount.	Tof I Other Unusual Factors Affecting Sale Price (Specify Below) J ✓ None
13. Indicate the value of personal property included in the sale	
ASSESSMENT INFORMATION - Data should reflect the latest Final Assessn	nent Roll and Tax Bill
15. Building Class $\left\lfloor \frac{K}{4} \right\rfloor$ 16. Total Assessed Value (of all pa	rcels in transfer) 3 1 1 8 5 0
17. Borough, Block and Lot / Roll Identifier(s) (If more than three, attach she	et with additional identifier(s))
OLIEENS 15528 6	11

CERTI		TIANI
レヒドロ	FILA	LION.

I certify that all of the items of information entered on this form are true and correct (to the best of my knowledge and belief) and understand that the making of any willful false statement of material fact herein will subject me to the provisions of the penal law relative to the making and filing of false instruments.

BUYER			BUYER'S ATTORNEY			
BUYER SIGNATURE 116 EAST 27TH STREET, 11TH FLOOR		DATE	LAST NAME	FIRST N	IAME	
STREET NUMBER STREET NAME (AFTE	ER SALE)		AREA CODE	TELEPHONE NUMBER SELLER		
NEW YORK	NY STATE	10016 ZIP CODE	SELLER SIGNATURE		DATE	

CERTIFICATION

I certify that all of the items of information entered on this form are true and correct (to the best of my knowledge and belief) and understand that the making of any willful false statement of material fact herein will subject me to the provisions of the penal law relative to the making and filing of false instruments.

BUTEKS		SELLENS	
Buyer Signature	Date	Seller Signature	Date
Buyer Signature	Date	Seller Signature	Date
Buyer Signature	Date	Seller Signature	Date
Buyer Signature	Date	Seller Signature	Date
Buyer Signature	Date	Seller Signature	Date
Buyer Signature	Date	Seller Signature	Date
Buyer Signature	Date	Seller Signature	Date
Buyer Signature	Date	Seller Signature	Date
Buyer Signature	Date	Seller Signature	Date
Buyer Signature	Date	Seller Signature	Date
Buyer Signature	Date	Seller Signature	Date
Buyer Signature	Date	Seller Signature	Date
Buyer Signature	Date	Seller Signature	Date
Buyer Signature	Date	Seller Signature	Date
Buyer Signature	 Date	Seller Signature	Date
Buyer Signature	Date	Seller Signature	Date
Buyer Signature	Date	Seller Signature	Date
Buyer Signature	Date	Seller Signature	Date
Buyer Signature	Date	Seller Signature	Date
Buyer Signature	Date	Seller Signature	Date

Form:

Real Property Transfer Report (RP-5217)

Transaction: DEED - TRANSFER OF:

13-16 Beach Channel Drive, Far Rockaway, New York [Block: 15528 Lot: 6]

Signature Rider

I certify that all of the items of information entered on this form are true and correct (to the best of my knowledge and belief) and I understand that the making of any willful false statement of material fact herein will subject me to the provisions of the penal law relative to the making and filing of false instruments.

SELLER:

WRA 1316 LLC

By:

Name: Steven Vegh

Title: Authorized Signatory

DG PROPERTIES 1 LLC

By:

Name: Mordechai Koslowitz Title: Authorized Signatory

BUYER

BCD OWNER LLC, a New York limited liability company

By: CPG BRC BCD VENTURES LLC, a New York limited liability company, its sole member

By: CPG BCD MEMBER LLC, a New York limited liability company, its operating member

By: Name: Rick Gropper
Title: Authorized Signatory

STATE OF NEW YORK)
SS.:
COUNTY OF NY)

On this 5th day of April , 2022, before me, the undersigned, personally appeared Rick Gropper, personally known to me or proved to me on the basis of satisfactory evidence to be the individual whose name is subscribed to the within instrument and acknowledged to me that he executed the same in his capacity, and that by his signature on the instrument, the individual, or the person upon behalf of which the individual acted, executed the instrument.

CYNTHIA BULLOCK
NOTARY PUBLIC-STATE OF NEW YORK
No. 01 BU6255845
Qualified in Kings County
My Commission Expires 02-13-2024

BUYER

BCD HOUSING DEVELOPMENT FUND CORPORATION, a New York not-for-profit

corporation

By:

Name: Lawrence Rosenblatt

Title: Vice President

STATE OF NEW YORK

)SS.: COUNTY OF NEW YOR

On the 22nd day of

__, 2022, before me, the undersigned, personally appeared Lawrence Rosenblatt, personally known to me or proved to me on the basis of satisfactory evidence to be the individual whose name is subscribed to the within instrument and acknowledged to me that they executed the same in their capacity, and that by their signature

on the instrument, the individual, or the person upon behalf of which the individual acted, executed

the instrument.

Notary Public:

TARIQ K. GEORGE NOTARY PUBLIC-STATE OF NEW YORK No. 01GE6340718

Qualified in Kings County

My Commission Expires 04-25-2024