

FACT SHEET

Brownfield Cleanup Program

Receive Site Fact Sheets by Email. See "For More Information" to Learn How.

Site Name:Oil City/Carousel Center - Site 7DEC Site #:C734135Address:311-71 Hiawatha Blvd. West
Syracuse, NY 13204

Have questions? See "Who to Contact" Below

NYSDEC Certifies Cleanup Requirements Achieved at Brownfield Site

The New York State Department of Environmental Conservation (NYSDEC) has determined that the cleanup requirements to address contamination related to the Oil City/Carousel Center - Site 7 site ("site") located at 311-71 Hiawatha Blvd. West, Syracuse, Onondaga County under New York State's Brownfield Cleanup Program have been or will be met. Please see the map for the site location.

Additional site details, including environmental and health assessment summaries, are available on NYSDEC's website at:

http://www.dec.ny.gov/cfmx/extapps/derexternal/haz/details.cfm?pageid=3&progno=C734135

The cleanup activities were performed by Destiny USA Land Company, LLC and Destiny USA Real Estate, LLC with oversight provided by NYSDEC. NYSDEC has approved a Final Engineering Report and issued a Certificate of Completion for the site. Copies of the Final Engineering Report and Notice of the Certificate of Completion are available at the location(s) identified below under "Where to Find Information."

Completion of Project

- A site cover was placed to allow for commercial use of the site. The site cover consists of either paved surface parking lots, drainage structures, concrete building slabs/walkways, and/or a one foot layer of clean fill meeting commercial use soil cleanup objectives (SCOs). In locations where the top one foot of soil didn't meet commercial SCOs, one foot of clean fill was placed over a demarcation layer.
- In-situ (in-place) treatment, by chemical oxidation (ISCO) was implemented to treat petroleum contamination in soil and groundwater in three Areas of Concern located on the northwestern side of the site (see Figure 2). Monitoring of the effectiveness of this treatment is ongoing.
- A Soil Vapor Mitigation System (SVMS) was installed below the hotel footprint to prevent the migration of vapors into the building from soil and groundwater.
- An environmental easement was placed on the property and a site management plan will be implemented which identifies all use restrictions and engineering controls for the site including provisions for a soil vapor intrusion evaluation for any future buildings developed on the site.

Final Engineering Report Approved

NYSDEC has approved the Final Engineering Report, which:

1) Describes the cleanup activities completed.

2) Certifies that cleanup requirements have been or will be achieved for the site.

3) Describes any institutional/engineering controls to be used. An *institutional control* is a non-physical restriction on use of the site, such as a deed restriction, when contamination left over after the cleanup action makes the site suitable for some, but not all uses. An *engineering control* is a physical barrier or method to manage contamination such as a cap or vapor barrier.

4) Certifies that a site management plan for any engineering controls used at the site has been approved by NYSDEC.

The following institutional controls have been or will be put in place on the site:

- Environmental Easement
- Site Management Plan
- Institutional Control/Engineering Control Plan
- Operation and Maintenance Plan
- Groundwater Use Restriction
- Land Use Restriction

The following engineering controls have been put in place on the site:

- Soil Cover
- Vapor Mitigation

Next Steps

With its receipt of a Certificate of Completion, the applicant is eligible to redevelop the site. In addition, the applicant:

- has no liability to the State for contamination at or coming from the site, subject to certain conditions; and
- is eligible for tax credits to offset the costs of performing cleanup activities and for redevelopment of the site.

A Certificate of Completion may be modified or revoked if, for example, there is a failure to comply with the terms of the order or agreement with NYSDEC

Site Description

The Oil City/Carousel Center Site 7 is located in an urban area of Onondaga County at 311-71 West Hiawatha Boulevard in the City of Syracuse in the northeastern portion of the lands generally referred to as "Oil City", south of Hiawatha Boulevard. Site 7 is within the overall boundaries of the Destiny Brownfield Cleanup Program (BCP) Project Area and is bounded to the northwest by Hiawatha Blvd, to the northeast by RT 81, to the southeast by Destiny USA BCP Site 9 (C734137), and to the west by Solar Street. A site location map and site plan are attached as Figures 1 and 2.

The site consists of approximately 890,000 square-feet of paved auxiliary parking lots for the Destiny USA mall and a 45,000 square-foot hotel constructed in 2016-2017 on the SUN-1 parcel (see Figure 3). The site also contains one fenced-in stormwater drainage swale.

The site is zoned Class B industrial use by the City of Syracuse, which allows for most commercial uses. Land uses surrounding the site include a mix of commercial and retail with the Destiny USA mall complex located across Hiawatha Blvd to the west. The nearest residential area is adjacent to RT 81 to the north.

Brownfield Cleanup Program: New York's Brownfield Cleanup Program (BCP) encourages the voluntary cleanup of contaminated properties known as "brownfields" so that they can be reused and redeveloped. These uses include recreation, housing, business or other uses.

A brownfield site is any real property where a contaminant is present at levels exceeding the soil cleanup objectives or other health-based or environmental standards, criteria or guidance adopted by DEC that are applicable based on the reasonably anticipated use of the property, in accordance with applicable regulations.

For more information about the BCP, visit: http://www.dec.ny.gov/chemical/8450.html

FOR MORE INFORMATION

Where to Find Information

Project documents are available at the following locations to help the public stay informed.

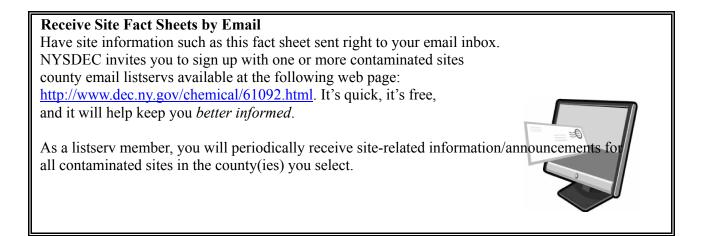
Robert P. Kinchen Central Library The Galleries of Syracuse Syracuse, NY 13204-2494 phone: 315-435-1900 (reference@onlib.org) NYSDEC Region 7 Attn: Karen Cahill 615 Erie Blvd West Syracuse, NY 13204 phone: 315-426-7432

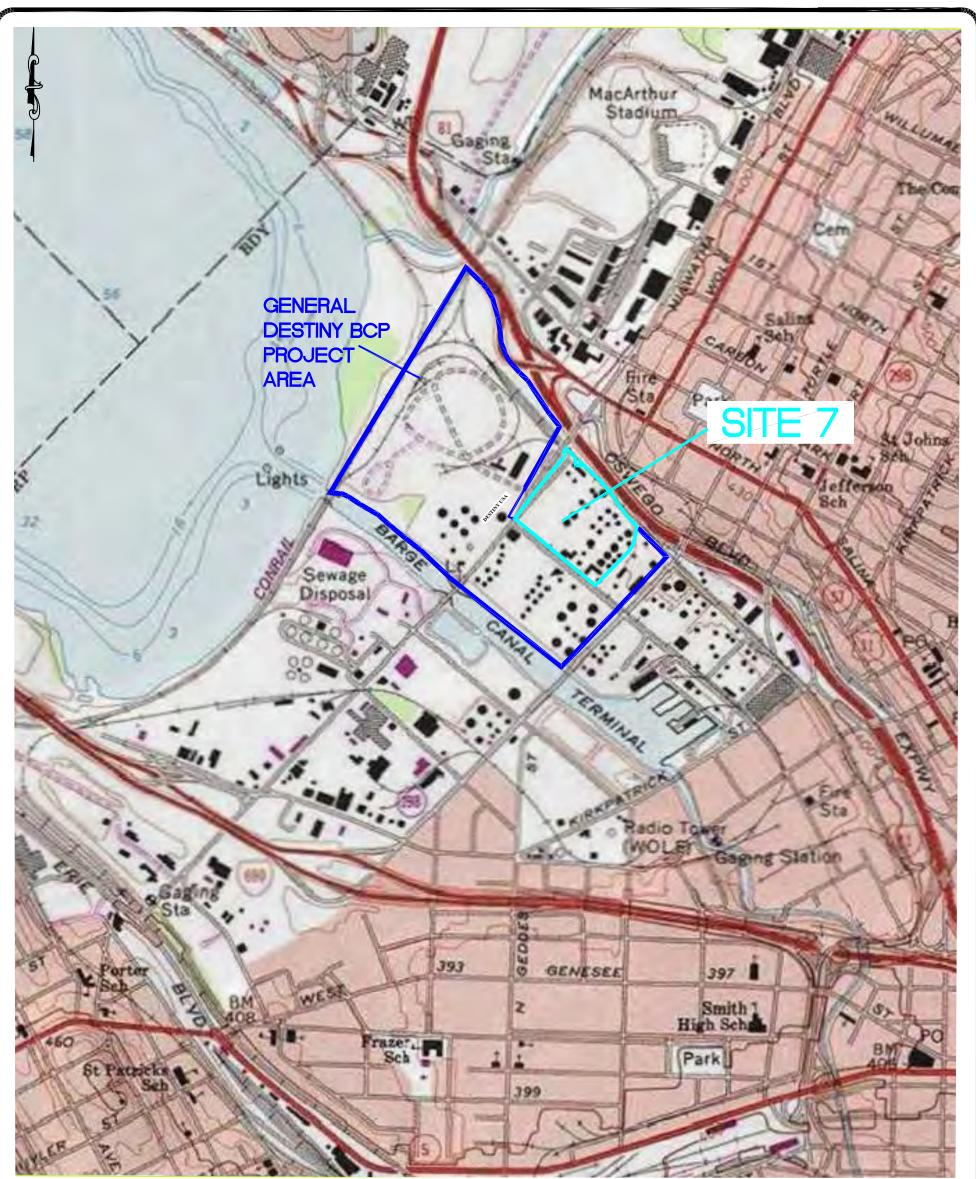
Who to Contact

Comments and questions are always welcome and should be directed as follows:

Project Related Questions Karen Cahill Department of Environmental Conservation Division of Environmental Remediation 615 Erie Blvd W Syracuse, NY 13204 315-426-7551 karen.cahill@dec.ny.gov <u>Site-Related Health Questions</u> Julia Kenney New York State Department of Health Bureau of Environmental Exposure Investigation Empire State Plaza, Corning Tower Room 1787 Albany, NY 12237 518-402-7860 BEEI@health.ny.gov

We encourage you to share this fact sheet with neighbors and tenants, and/or post this fact sheet in a prominent area of your building for others to see.





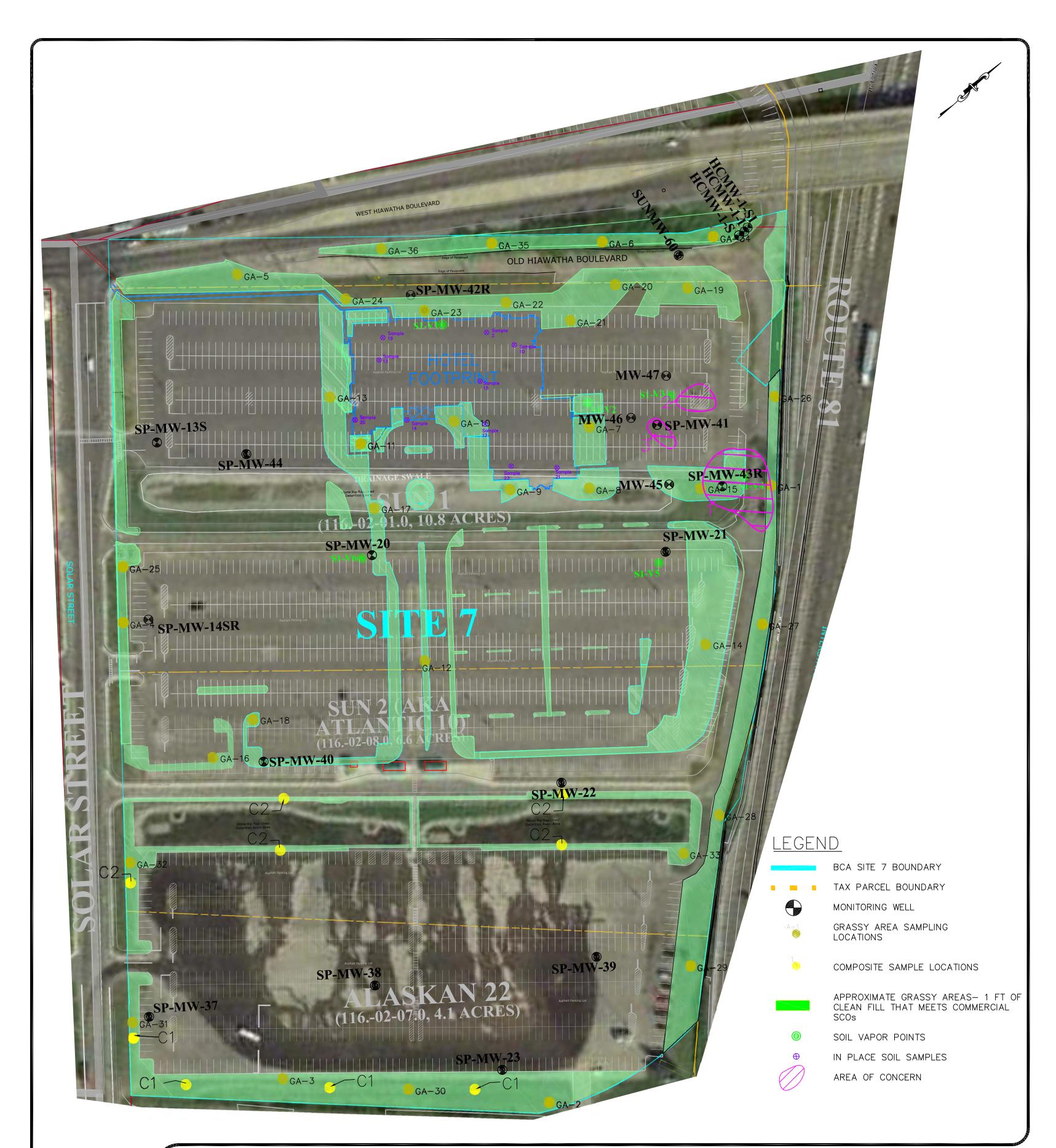
<u>LEGEND</u>

GENERAL DESTINY BCP PROJECT AREA

DESTINY BCP PROJECT AREA

Source of Basemap:NYSGIS Clearinghouse, USGS Topo Locations on map are approximate.

PROJECT	And a state of the	
PROJ. MGR: FRP	RCP	SITE 7 <i>PROJECT AREA</i>
PROJ. NO.: 15209	DCI	DESINTY USA
PREPARED BY: JCK		
DRAFTED BY: JCK		
CHECKED BY:	CITY OF SYRACUSE	ONONDAGA CO., N
APPROVED BY:		
DATUM:		Spectra Environmental Group, Inc.
CONTOUR INTERVAL = FEET		19 British American Blvd
0 250 500 1000 2000		Latham, N.Y. 12110
1"=1000'	DATE: 3/17/2017 SCALE:	1"=1000' DWG. NO. 15209G FIGURE: 1



NO. DATE	RECORD OF WORK	DRN CKD	PROJECT			
			PROJ. MGR: FRP	1	SITE 7	
			PROJ. NO.: 15209		SITE PLAN	
			PREPARED BY: KAO			
			DRAFTED BY: JCK		DESTINY USA	
			CHECKED BY:	CITY OF SYRACUSE	ONONDAGA CO., N	
			APPROVED BY:		Spectra Environmental Group, I	
			DATUM:			
			CONTOUR INTERVAL = FEE	19 British American Blvd		
			0 20 40 80 160		Latham, N.Y. 12110	
			1"=80'	DATE: 8/10/17 SCALE:	1"=80' DWG. NO. 15209 FIGURE: 2	



<u>LEGEND</u>

APPROXIMATE BCA SITE 7 BOUNDARY

NO. DATE	RECORD OF WORK	DRN CKD	PROJECT			
			PROJ. MGR: FRP		SITE 7	
			PROJ. NO.: 15209		HOTEL AND	
			PREPARED BY: KAO		AUXILIARY PARKING LOTS	
			DRAFTED BY: JCK		DESTINY USA	
			CHECKED BY:	CITY OF SYRACUSE	ONONDAGA CO., N	
			APPROVED BY:			
			DATUM:		Spectra Environmental Group, Inc	
			CONTOUR INTERVAL = FEE		19 British American Blvd	
					Latham, N.Y. 12110	
			NTS	DATE: 8/10/17 SCALE:N	IOT TO SCALE DWG. NO. 152091 FIGURE: 3	