

Revised Management Plan 2009-2014







Table of Contents

Executive Summaryv
I. Introduction 1
Purpose and Scope of Plan1
Overview of Federal Context
National Estuarine Research Reserve System
NERRS Strategic Goals 2005-20102
Biogeographic Regions
Reserve Designation and Operation3
NERRS Administrative Framework4
Collaboration with Other NOAA Line Offices
Regional Context for the Reserve5
The Hudson River Estuary5
The Hudson Valley Region
Scientific Understanding of the Hudson River6
Estuarine Literacy
Climate Literacy7
Greatest Challenges for Conservation8
Overview of Hudson River Reserve
Organizational Setting8
Operational Capacity16
Reserve Site Descriptions
II. Federal Program Guidelines
Research and Monitoring Plan27
Reserve System Research Funding Priorities
Reserve System Research Goals
System-wide Monitoring Program
Education Plan
Reserve System Education Goals
Reserve System Education Objectives30
Reserve System Coastal Training Program
III. Mission, Goals, and Objectives
Mission
Goals and Objectives32
IV. Research and Monitoring Plan
Background36

Introduction to Reserve System Research Program	36
Ecological Profile of the Hudson River NERR	
Hudson River NERR Research and Monitoring Program	
V. Education and Interpretation Plan	49
Background	49
Introduction to Reserve System Education Program	
Hudson River NERR Education Program	
VI. Estuary Training Program	59
Background	59
Introduction to Reserve System Coastal Training Program	
Hudson River NERR Estuary (Coastal) Training Program	
VII. Stewardship Plan.	68
Background	68
Resource Protection Plan	
Habitat Restoration Plan	72
Land Acquisition Plan	75
Reserve System Acquisition Policies	75
Hudson River NERR Core and Buffer Areas	75
VIII. Administration, Operations, Facilities, and Access	79
Background	79
Introduction to Reserve System's Operational and Facility Requirements	79
Administration and Operations Plan	79
Facilities Plan	81
Access Plan	84
IX. Hudson River NERR Program Integration.	87
Key Focus	87
How Integration Happens	
Program Integration to Support Hudson River Habitat Stewardship	88
V. Litanatuma Citad	00

LIST OF APPENDICES

Appendix 1	Code of Federal Regulations	
Appendix 2	Memorandum of Understanding among Five New York State Agencies	
Appendix 3	Memorandum of Understanding between NYS DEC and NOAA	
Appendix 4	Agency Roles in the Administration and Operation of the Hudson River NERR	
Appendix 5	Hudson River NERR Staffing Information and Organizational Charts	
Appendix 6	Memorandum of Understanding between NYS DEC and NYS Office of Parks, Recreation and Historic Preservation Regarding Norrie Point Environmental Center	
Appendix 7	Letter of Agreement between the NYS DEC and the Village of Tivoli Regarding the Tivoli Bays Visitor Center	
Appendix 8	Access Details for Hudson River NERR Sites	
Appendix 9	Resource Protection Authorities and Regulations Affecting Hudson Rive NERR Sites	r
Appendix 10		
Figure 1 Figure 2	NERRS Biogeographic Regions and Sites	10
Figure 3	Land Ownership at Stockport Flats	
Figure 4	Land Ownership at Tivoli Bays	
Figure 5	Land Ownership at Iona Island	
Figure 6	Land Ownership at Piermont Marsh	
Figure 7 Figure 8	Land Type and Use in and near Stockport Flats	
Figure 9	Land Type and Use in and near Tivoli Bays	
Figure 10	Land Type and Use in and near Piermont Marsh	
riguic 10	Land Type and Ose in and near Flermont Warsh	20
LIST OF	ΓABLES	
Table 1 Table 2	Public Use Regulations at Stockport Flats Site	59
	Marsh	70

Acknowledgements

The Reserve is grateful for the contributions made to this plan by the following NOAA staff from the OCRM Estuarine Reserve Division, the OCRM Policy and Planning Division, and the NOAA Office of the General Council: Kate Barba, Marie Bundy, Amy Clark, Carrie Hall, Atziri Ibanez, Laurie McGilvray, Gladys Miles, Cory Riley, Erika Seiden, and Susan White.

The Reserve also acknowledges the helpful contributions of: Charlie Antzak (NYS DEC Region 3), Elaine Bloom (NYS DEC Public Affairs), Ellen Bidell (NYS DEC Public Affairs), Jennifer Dawson (NYS DEC), Stuart Findlay (Cary Institute of Ecosystem Studies), Christine Gault (formerly of Waquoit Bay NERR), Kandy Harris (NYS DEC Region 3), Willie Janeway (NYS DEC Region 3), Douglas Haller (NYS DEC Region 4), Peter Innes (NYS DEC Region 4), Maria Katchmar (NYS DEC Public Affairs), Jaime Kooser (San Francisco Bay NERR), Ed McGowan (Palisades Interstate Park Commission), Troika Newson (NYS DEC Region 3), Bill Rudge (NYS DEC Region 3), David Strayer (Cary Institute of Ecosystem Studies), and Becky Suarez (Elkhorn Slough NERR). We also acknowledge the myriad contributions of over 200 colleagues at the 26 other National Estuarine Research Reserves to our thinking and program development.

Several New York State agency reviewers provided comments on and contributions to the plan, including: Sally Ball (NYS DOS Office of Coastal, Local Government, and Community Sustainability), Gordon Batcheller (NYS DEC Bureau of Wildlife), Alan Bauder (NYS OGS), Fran Dunwell (NYS DEC Hudson River Estuary Program), John Major (NYS DEC Bureau of Wildlife), Nancy Pierson (NYS OPRHP), Dan Rosenblatt (NYS DEC Bureau of Wildlife), Charles Sheifer (NYS OGS), Steve Stanne (NYS DEC Hudson River Estuary Program).

The following Hudson River NERR staff members were involved in the writing and development of this management plan over a period of three years: Betsy Blair, Chris Bowser, Clara Buitrago, Ann-Marie Caprioli, Sarah Fernald, Laurie Fila, Emilie Hauser, John Ladd, Jean McAvoy, Dan Miller, Chuck Nieder, Grayson Ramage, Stephanie Stanczak, and Bree Zogaria. We gratefully acknowledge Laurie Fila's contributions to the plan's graphic design, and maps, figures and photos.

The Reserve also wishes to celebrate the many contributions of Robert Taylor in management of the Hudson River Islands State Park and support of the Reserve, and to acknowledge with sadness his untimely passing in 2008.

LIST OF ACRONYMS

ADAAG Americans with Disabilities Act Accessibility Guidelines

CZMA Coastal Zone Management Act

CFRR U.S. Code of Federal Rules and Regulations

CMP New York State Coastal Management Program, DOS

DEC New York State Department of Environmental Conservation

DOS New York State Department of State

ECL New York State Environmental Conservation Law

FMP Final Management Plan

GIS Geographic Information System

HREMP Hudson River Estuary Management Program HRFNC Hudson River Federal Navigation Channel

HRNERR Hudson River National Estuarine Research Reserve

MOU Memorandum of Understanding

NEIWPCC New England Interstate Water Pollution Control Commission

NERR National Estuarine Research Reserve

NERRS National Estuarine Research Reserve System (refers to all NERRs in the national

network of interacting sites)

NOAA National Oceanic and Atmospheric Administration, U.S. Department of

Commerce

NPS Non-Point Source (Pollution)

NYS New York State

OCRM Office of Coastal Resource Management, NOAA

OGS New York State Office of General Services

OPRHP New York State Office of Parks, Recreation, and Historic Preservation

PI Principal Investigator

PIPC Palisades Interstate Park Commission

SEQRA New York State Environmental Quality Review Act

SMP Site Management Plan

SRD Sanctuaries and Reserves Division, Office of Coastal Resource Management,

NOAA

WMA Wildlife Management Area

WRCRA New York State Waterfront Revitalization and Coastal Resources Act

EXECUTIVE SUMMARY

This Management Plan, a revision of an original 1993 plan, provides a framework to guide the direction and activities of the Hudson River National Estuarine Research Reserve (HRNERR). The Reserve is a state-federal partnership program that relates to four federally-designated and state-protected sites along 100 miles of Hudson River Estuary: Piermont Marsh, Iona Island, Tivoli Bays, and Stockport Flats.

The mission of HRNERR is to improve the health and vitality of the Hudson River Estuary by protecting estuarine habitats through integrated education, training, stewardship, restoration, and monitoring and research programs. This program is operated as a partnership between New York State and the National Oceanic and Atmospheric Administration.

In support of the HRNERR mission, the plan sets forth five goals and several objectives in support of each goal, and identifies policies that protect the natural resources and ecological integrity of the Reserve sites. The plan provides guidance for operations, management, research, monitoring, education and public outreach, stewardship, resource protection, public access, and other reserve purposes for the next five years or until the plan is revised and updated. New York State's implementation of this plan will be evaluated by NOAA during required program evaluations every three years.

This management plan also describes the elements necessary to identify key resources of the Reserve, determine the appropriate level of human use for the sites and their resources, and foster their long-term protection. All agency actions in the Reserve must be compatible with the management plan goals, objectives, and policies, which will be implemented consistently throughout the Reserve.

This management plan was developed in accordance with federal regulations and follows an established NERR management plan structure and content. It is consistent with Section 315 of the Coastal Zone Management Act of 1972 and its amendments. The plan is also consistent with the New York State Coastal Management Program and its coastal policies.

Chapter 4 describes how the Reserve will pursue its first goal: to increase scientific understanding of Hudson River estuarine habitats. This will be accomplished through the mapping and inventory of Hudson River shorelines, the study and documentation of estuarine habitat functions, and documentation of spatial and temporal changes in estuarine habitats or its tributaries. Human impacts on the estuary are also being identified, including sea level rise and other climate change impacts, and the Reserve is seeking to advance planning for impact mitigation and adaptation. This scientific information will be shared with decision-makers to enhance ecosystem protection and management and the vitality of estuarine habitats.

The Reserve's second goal is to increase estuarine literacy to promote active stewardship and environmentally sustainable behaviors and decisions. Chapter 5 describes a suite of

education and interpretation activities. The Reserve uses its sites, interpretive facilities and the river and its inhabitants to serve community groups, the public, students, teachers, and environmental educators.

The Reserve's third goal is to increase informed decision-making to protect and enhance Hudson River habitats. Chapter 6 describes the Estuary Training Program, through which the Reserve plans and develops partnerships to offer workshops and training that enhance process skills, scientific and technical knowledge, and management capacity of local and regional decision-makers.

Under the fourth goal, the Reserve will enhance stewardship of the land and water ecosystems within the Reserve. Chapter 7, the stewardship chapter, includes a resource protection plan, a habitat restoration plan, and a land acquisition plan.

The fifth goal is to enhance Reserve operational capacity and facilities to enable the Reserve to support all the previous programmatic goals. Chapter 8 includes an administration and operations plan, a facilities plan, and an access plan. The facilities plan describes a set of energy enhancements planned for the Norrie Point Environmental Center, the Reserve's headquarters since 2007.

Finally, Chapter 9 of the plan describes the Reserve's approach for integrating education, training, research, and stewardship to ensure a whole that is greater than the sum of its parts. Through partnerships and staff activities, the Reserve remains committed to accomplish the Reserve's mission through this action plan, and to fostering the integrity of all Hudson River habitats.

I. INTRODUCTION

Purpose and Scope of Plan

This management plan is a revision of the New York State Department of Environmental Conservation (NYSDEC) Hudson River National Estuarine Research Reserve's Final Management Plan dated January 1993. The initial management plan established the Reserve's basic management structure and described initial plans for administration, resource protection, public access, facilities, research, education, and acquisition.

This updated management plan has been developed in accordance with Part 921.13 of Title 15 of the Code of Federal Regulations (C.F.R.) (see Appendix 1) and is consistent with Section 315 of the Coastal Zone Management Act of 1972 and its amendments. This plan will be useful in guiding the future direction of the Reserve. Implementation will be evaluated in the required program evaluation (Part 921.40 of Title 15 C.F.R.). This management plan is also consistent with the New York State Coastal Management Program and its coastal policies to the maximum extent practicable.

This management plan sets forth the program mission, goals, and objectives of the Reserve, and identifies policies that protect the natural resources and ecological integrity of the Reserve sites. The plan provides guidance for operations, management, research, monitoring, education and public outreach, stewardship, resource protection, public access, and other Reserve purposes for the next five years, or until the plan is revised and updated. This Reserve management plan also describes the elements necessary to identify key resources of the Reserve, determine the appropriate level of human use for the sites and their resources, and foster their long-term protection. All agency actions in the Reserve must be compatible with the management plan goals, objectives, and policies, which will be implemented consistently throughout the Reserve.

Overview of Federal Context

National Estuarine Research Reserve System

The National Estuarine Research Reserve System (NERRS) was created by the Coastal Zone Management Act (CZMA) of 1972, as amended, 16 U.S.C. Section 1461, to augment the Federal Coastal Zone Management (CZM) Program. The CZM Program is dedicated to comprehensive, sustainable management of the nation's coasts.

The reserve system is a network of protected areas established to promote informed management of the Nation's estuaries and coastal habitats. The reserve system currently consists of 27 reserves in 22 states and territories, protecting over one million acres of estuarine lands and waters.

Mission

As stated in the NERRS regulations, 15 C.F.R. Part 921.1(a), the National Estuarine Research Reserve System mission is:

"The establishment and management, through Federal-state cooperation, of a national system of Estuarine Research Reserves representative of the various regions and estuarine types in the

United States. Estuarine Research Reserves are established to provide opportunities for long-term research, education, and interpretation."

Goals

Federal regulations, 15 C.F.R. Part 921.1(b), provide five specific goals for the reserve system:

- (1) Ensure a stable environment for research through long-term protection of National Estuarine Research Reserve resources;
- (2) Address coastal management issues identified as significant through coordinated estuarine research within the System;
- (3) Enhance public awareness and understanding of estuarine areas and provide suitable opportunities for public education and interpretation;
- (4) Promote Federal, state, public and private use of one or more Reserves within the System when such entities conduct estuarine research; and
- (5) Conduct and coordinate estuarine research within the System, gathering and making available information necessary for improved understanding and management of estuarine areas.

NERRS Strategic Goals 2005 – 2010

The reserve system began a strategic planning process in 1994 in an effort to help National Oceanic and Atmospheric Administration (NOAA) achieve its environmental stewardship mission to "sustain healthy coasts." In conjunction with the strategic planning process, Estuarine Reserve Division (ERD) and reserve staff has conducted a multi-year action planning process on an annual basis since 1996. The resulting three-year action plan provides an overall vision and direction for the reserve system. As part of this process, the reserve system developed a vision: Healthy estuaries and watersheds where coastal communities and ecosystems thrive; and mission: To practice and promote coastal and estuarine stewardship through innovative research and education using a system of protected areas. The following goals are outlined in the 2005-2010 Strategic Plan.

Goals:

- 1. Strengthen the protection and management of representative estuarine ecosystems to advance estuarine conservation, research, and education.
- 2. Increase the use of reserve science and sites to address priority coastal management issues.
- 3. Enhance peoples' ability and willingness to make informed decisions and take responsible actions that affect coastal communities and ecosystems.

Biogeographic Regions

NOAA has identified eleven distinct biogeographic regions and 29 sub-regions in the U.S., each of which contains several types of estuarine ecosystems (15 C.F.R. Part 921, Appendix 1). When complete, the reserve system will contain examples of estuarine hydrologic and biological types characteristic of each biogeographic region. As of 2006, the reserve system includes twenty-seven reserves and two reserves in the process of designation (Figure 1). The reserves are listed below by biogeographic region and subregion with their designation date denoted in parentheses.

Figure 1
National Estuarine Research Reserve System Bio-Geographic Regions and Sites



Reserve Designation and Operation

Under Federal law (16 U.S.C. Section 1461), a state can nominate an estuarine ecosystem for Research Reserve status so long as the site meets the following conditions:

- 1. The area is representative of its biogeographic region, is suitable for long-term research and contributes to the biogeographical and typological balance of the System;
- 2. The law of the coastal State provides long-term protection for the proposed Reserve's resources to ensure a stable environment for research;

- 3. Designation of the site as a Reserve will serve to enhance public awareness and understanding of estuarine areas, and provide suitable opportunities for public education and interpretation; and
- 4. The coastal State has complied with the requirements of any regulations issued by the Secretary [of Commerce].

Reserve boundaries must include an adequate portion of the key land and water areas of the natural system to approximate an ecological unit and to ensure effective conservation.

If the proposed site is accepted into the reserve system, it is eligible for NOAA financial assistance on a cost-share basis with the state. The state exercises administrative and management control, consistent with its obligations to NOAA, as outlined in a memorandum of understanding. A reserve may apply to NOAA's ERD for funds to help support operations, research, monitoring, education/interpretation, stewardship, development projects, facility construction, and land acquisition.

NERRS Administrative Framework

The Estuarine Reserves Division (ERD) of the Office of Ocean and Coastal Resource Management (OCRM) administers the reserve system. The Division establishes standards for designating and operating reserves, provides support for reserve operations and system-wide programming, undertakes projects that benefit the reserve system, and integrates information from individual reserves to support decision-making at the national level. As required by Federal regulation, 15 C.F.R. Part 921.40, OCRM periodically evaluates reserves for compliance with Federal requirements and with the individual reserve's Federally-approved management plan.

The Estuarine Reserves Division currently provides support for three system-wide programs: the System-Wide Monitoring Program, the Graduate Research Fellowship Program, and the Coastal Training Program. They also provide support for reserve initiatives on restoration science, invasive species, K-12 education, and reserve specific research, monitoring, education, and resource stewardship initiatives and programs.

Collaboration with Other NOAA Line Offices

The Reserve has collaborated with several other NOAA line offices including the NOAA Coastal Services Center, the NOAA National Centers for Coastal Ocean Science, the National Weather Service, the National Marine Fisheries Service, the NOS Office of Response and Restoration, the NOS Office of Ocean and Coastal Resource Management, the NOS Office of Coast Survey, the Cooperative Institute for Coastal and Estuarine Environmental Technology, and the National Marine Sanctuary Program. These collaborations have been key to development of a wide variety of Reserve programs and projects. The Reserve envisions building stronger collaborations with these and other NOAA offices in future years.

Regional Context for the Reserve

The Hudson River Estuary

The Hudson River Estuary extends from the Federal Dam in Troy south to the Verrazano Narrows outside New York City. The Estuary's surrounding watershed, known as the Hudson River Valley, includes the 153 mile-long, tidal, main stem of the Hudson River, as well as upper New York Harbor, the Hudson's tributaries, and the upland areas of the Hudson Valley, encompassing 5,200 square miles of the river's overall 13,400 square miles of watershed. Hudson River tides are semi-diurnal, with two highs and two lows within a 25-hour period, and the mean tidal range varies from 3.2 feet at West Point to about 5 feet at either end of the estuary. From Troy south, the estuary can be divided into four salinity zones, ranging from freshwater tidal to the progressively more saline oligohaline, mesohaline, and polyhaline zones (Yozzo et al., 2005).

The Hudson River Estuary has long been recognized as a valuable state and local resource, as well as an integral part of the North Atlantic coastal environment. The estuary serves as a spawning and nursery ground for important fish and shellfish species, such as striped bass, American shad, Atlantic and shortnose sturgeon, and blue crab. More than 200 species of fish are found in the Hudson and its tributaries. The estuary contains the only significant acreage of tidal freshwater wetlands within the state. These wetlands, along with the river's brackish tidal wetlands and stands of submerged aquatic vegetation, constitute essential habitat that support the Hudson's rich and biologically diverse web of life. More than 16,500 acres of river habitat from Troy to the southern Rockland-Westchester County border have been designated "significant coastal fish and wildlife habitat" by the New York State Department of Environmental Conservation (NYSDEC) and the New York Department of State. The NYSDEC New York Natural Heritage Program has identified numerous sites where rare plant and animal species and exemplary natural communities occur. Recently, bald eagles have successfully nested and raised their young for the first time in over 100 years along the shores of the river. The estuary also serves as an important resting and feeding area for other migratory birds such as osprey, a variety of songbirds and waterfowl (NYSDEC, 2007).

The Hudson Valley Region

The Hudson Valley is a complex and rapidly changing region. The estuary's north end is flanked by the cities of Albany and Troy. Numerous smaller communities are located along both banks of the river to the southern Rockland-Westchester lines. From here south, the greater New York metropolitan area, with its estimated population of 8 million, dominates the landscape. Nearly one-half of the population of New York State lives within the 15 counties bordering the estuary, with the largest proportion located in the New York City area. Part of New Jersey's major metropolitan area, likewise, borders the estuary. Yet wilderness areas occur within a half-hour of parts of the estuary, too. Landscapes in the valley range from steep, mountainous terrain to gently rolling hills as the river cuts through several geologic regions. Biodiversity in the Hudson Valley is enormously rich, constituting a disproportionate share of New York State's plant and animal species. The valley is one of the fastest growing regions in the United States, with considerable development pressure on the counties north of the NY Metropolitan area, especially following the September 11, 2001 attacks on the World Trade Center in New York City.

Human use of the estuary dates back 8,000-10,000 years before European settlement. Today the estuary is used for commercial navigation, recreation (including boating, fishing, swimming, and wildlife observation), commercial fishing, municipal drinking water supplies, and as a source of inspiration. Several major power generating facilities, manufacturing plants, petroleum terminals, cement and aggregate plants, resource recovery facilities, and various mining operations are located along the banks of the estuary. Railroad tracks hug the shores of the river on the east from Manhattan to Rensselaer County and on the west from Haverstraw State Park in Rockland County to central Ulster County.

The entire region began celebration of the Hudson-Fulton-Champlain Quadricentennial in 2009, the 400th anniversary of Henry Hudson's and Samuel de Champlain's voyages along the river and lake that bear their names, and the 200th anniversary of Robert Fulton's successful steamboat voyage and establishment of steam commerce on the Hudson River.

Scientific Understanding of the Hudson River

Understanding of the Hudson River Estuary ecosystem has advanced substantially in the last 30 years, thanks to the dedicated scientific work of hundreds of people, dozens of research institutions, the resources of the Hudson River Foundation, the efforts of New York State, and a major fish sampling program undertaken as a permit condition by a consortium of utility companies. The current state of knowledge is comprehensively summarized in *The Hudson River Estuary*, edited by Levinton and Waldman, 2006. Many emerging organizations also promise to contribute to the scientific understanding of the Hudson River estuarine ecosystem through its research and monitoring programs.

Within this context, a major focus of the Reserve's research and monitoring programs is to increase knowledge of all Hudson River estuarine habitats, many of which are vital to the functioning of the Hudson River ecosystem. These habitats are vulnerable to development, invasive species impacts, and the effects of climate change, especially sea level rise. Work by the Reserve and partners has examined habitat locations, functions, patterns and timing of their changes, and the driving natural and human forces affecting these attributes. As a result of over two decades of scientific work at the Reserve by scientific partners and Reserve staff, coupled with a major habitat-focused investment by the NYSDEC's Hudson River Estuary Program in concert with the Reserve, scientific understanding of location, functions, and changes in Hudson River estuarine habitats has grown dramatically. More detailed information about research at the Reserve is summarized in the *Ecological Profile of the Hudson River National Estuarine Research Reserve*, by Yozzo et al., 2005, as well as in the Reserve's regularly updated publications list.

A comprehensive habitat mapping program has resulted in geographic digital databases of plant communities in the Hudson's freshwater and brackish tidal wetlands and subtidal shallows, including submerged aquatic vegetation beds and floating water chestnut beds. Deepwater benthic areas have been mapped with sonar, and efforts are ongoing to map the shallows, which occupy the one-third of the estuary's surface area that is less than four meters deep. Lastly, baseline maps of the estuary shoreline types were recently completed. Prior to these efforts, only the largest tidal wetlands were mapped. Habitat change is being monitored in tidal wetlands and submerged aquatic vegetation beds about every five years.

The functions of Hudson River estuarine habitats have been assessed through a series of projects resulting in a significantly more in-depth understanding of ecosystem services (especially biochemical and habitat functions) provided by tidal wetlands and submerged aquatic vegetation beds. Similar studies are underway or planned, in partnership with the Hudson River Fisheries Unit and others, to expand our understanding of the myriad roles played by different deep-water benthic environments with respect to sediment transport, biochemistry, and habitat functions for different life stages of important species. Studies of the functions of different shoreline types are underway, as well.

Information about habitat location, characteristics, functions, and patterns of change are being used to promote protection of these vital resources. Reserve staff members have informed the work of state, local and federal regulators and land managers through training, distribution of databases, and the provision of technical assistance about river habitats.

Estuarine Literacy

We have few quantitative measures of the state of estuarine literacy in the Hudson River Valley. However, over the last four decades, a rich community of public and private organizations has developed to educate the public about the Hudson River Estuary, its ecosystem, and the role of humans in sustaining a healthy ecosystem. The Hudson River Sloop Clearwater pioneered estuarine education on the Hudson River with its onboard and later on-land programs which have served as models for many others. Several environmental and nature centers carry on vital education work at locations up and down the Hudson River Estuary. The Hudson River Foundation, through different grant funds, has supported many education programs, projects, and site enhancements. The NYSDEC Hudson River Estuary Program, through its education grant program, has fueled a resurgence of estuarine education services, facilities, and curricula, for instance the Cary Institute of Ecosystem Studies' high school web-based curriculum, The Changing Hudson. "Teaching the Hudson Valley", a program of the Hudson River Valley National Heritage Area that is managed by the National Park Service and other partners, provides training and grants to teachers to help them incorporate Hudson River Valley places into their teaching about ecology, history and culture. All of these efforts have helped create a richer awareness of the estuary among communities, schools, leaders, teachers, and the public.

Climate Literacy

In the last few years, the region has seen a growing public recognition of climate change threats and the urgency of need for effective planning, mitigation, and adaptation. An emerging community of organizations is rising to this challenge, many working to raise climate literacy. Notable among these are the Hudson River Estuary Program's Municipal Climate Change Partnership, NYS Climate Change Office, Sustainable Hudson Valley, the Nature Conservancy's Hudson River Landscape Program, the NYS Energy Research Development Agency.

At the same time, we are facing social challenges, including growth in total population and density in coastal counties, growth in underserved groups, growth of the built environment, diminishing budgets for education, and decreased human interactions with the natural world.

Within this context, the Hudson River Research Reserve is updating its education, training, and outreach programs in response to the critical challenges and threats of global climate change to the Hudson's tidal habitats, and seeking to advance leadership and provide relevant scientific information on this issue. This work is being linked to social science inquiries to better understand the status of estuarine literacy among key Reserve audiences, and to take advantage of new knowledge of what may motivate people to change their behaviors to adapt to and mitigate climate change.

Greatest Challenges for Conservation

The greatest physical threat to Reserve and other Hudson River Estuary coastal sites is sea level rise, compounded by other climate change effects such as increased storm intensity, greater flooding and storm surges, and the human response to these. Predictions for sea level rise in the Hudson River Valley are variable, but a 2-3 foot rise in sea level by 2100 may be possible given more rapid melting of land and sea ice. In the past, tidal wetland accretion rates have averaged about 8 inches per century, which will clearly not be sufficient to keep up with sea level rise unless there is a shift in tidal wetland accretion patterns. Land conservation priorities are being reassessed in light of climate change, although substantial uncertainty exists about the pace and timing of change. In the meantime, the Reserve is seeking to identify areas along the Hudson River Estuary where tidal marsh migration may most readily be promoted due to topography, land development patterns, and shoreline treatments. The Reserve is leading a regional effort to inform decision making at many levels of government about shoreline erosion mitigation strategies through a project that links ecosystem function studies with economic forecasts and public outreach.

Overview of Hudson River Reserve

The Hudson River Reserve encompasses about 5,000 acres of freshwater and brackish tidal wetlands and uplands distributed at four sites that span the middle 100 miles of the Hudson River Estuary (Figure 2). From north to south the sites are: Stockport Flats (Columbia County), Tivoli Bays (Dutchess County), Iona Island and Piermont Marsh (Rockland County). These sites are administered by multiple agencies; the boundaries for these sites and land ownership within them are depicted in (Figures 3-6).

Organizational Setting

Operation and management of Reserve programs and sites occurs through the cooperative efforts of five state agencies and NOAA, as well as a host of other partners. The involved state agencies are the New York State Department of Environmental Conservation (NYSDEC), the lead agency; the NYS Office of Parks, Recreation, and Historic Preservation (OPRHP); the NYS Department of State (DOS); the NYS Office of General Services (OGS); and the Palisades Interstate Park Commission (PIPC). The management structure for the Reserve was established in a 1982 Memorandum of Understanding among the five involved state agencies (Appendix 2). The memorandum established multilateral intent to support and implement the Reserve program, and it established common policies for management of lands in the Reserve. A memorandum of un-

derstanding between NYSDEC and NOAA (Appendix 3), which is periodically updated, sets forth mutual expectations regarding management and operation of the Reserve. Appendix 4 further describes agency roles in the administration and operation of the Reserve.

Figure 2 Locations of Hudson River NERR Sites on the Hudson River Estuary.

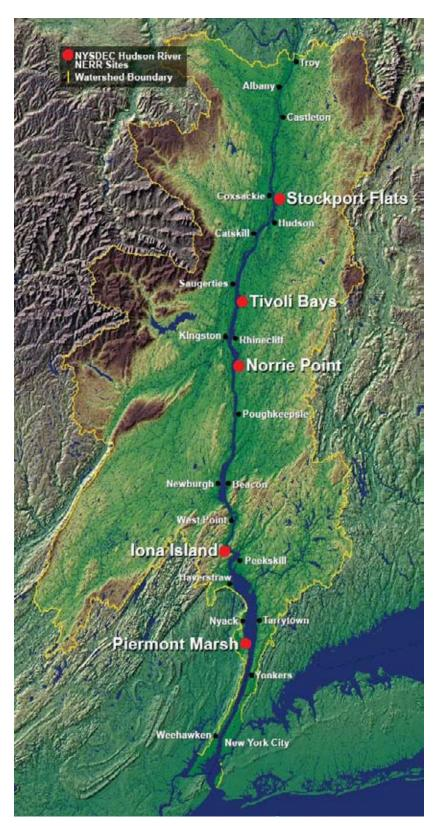


Figure 3
Land Ownership at Stockport Flats.

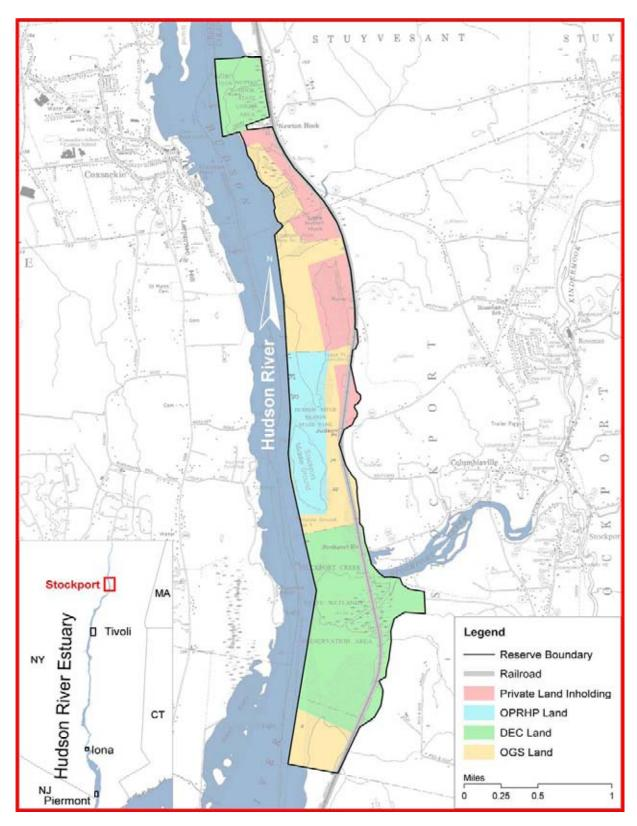


Figure 4 Land Ownership at Tivoli Bays.

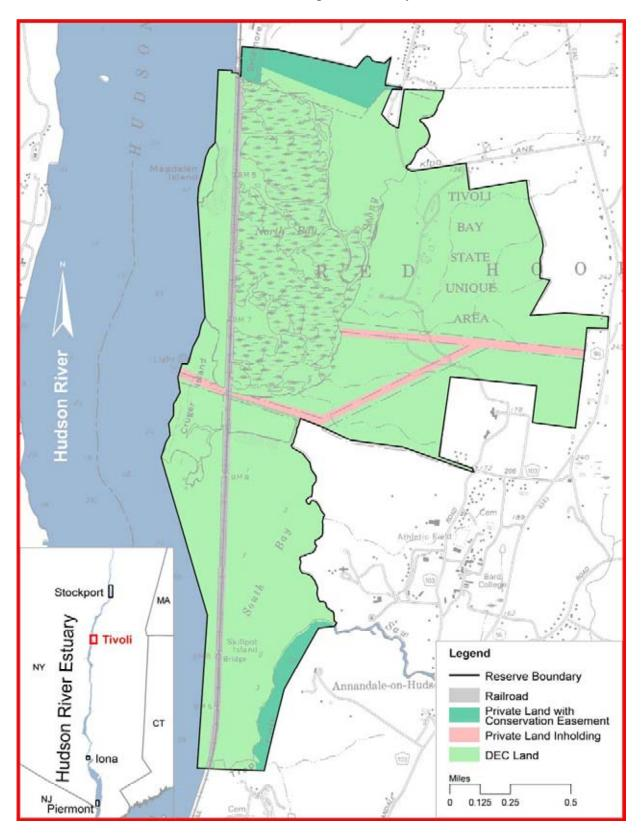


Figure 5
Land Ownership at Iona Island.

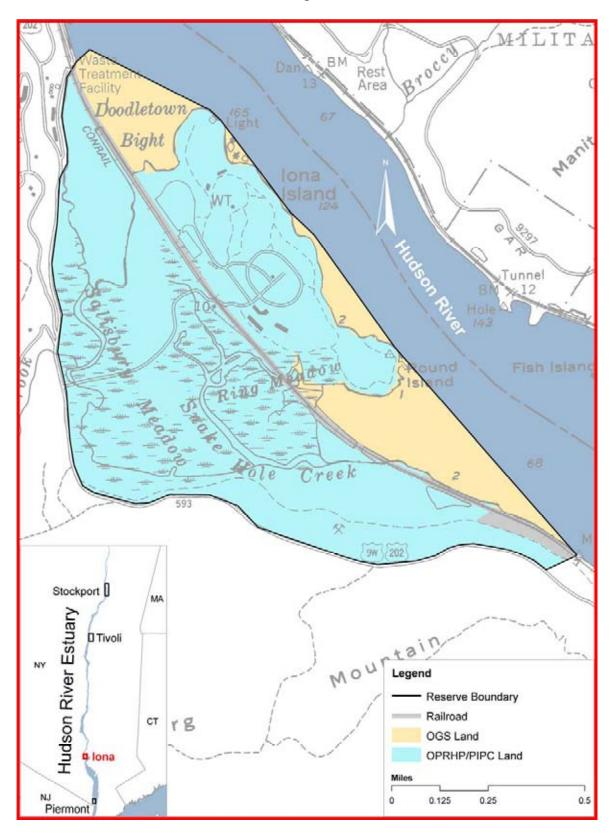
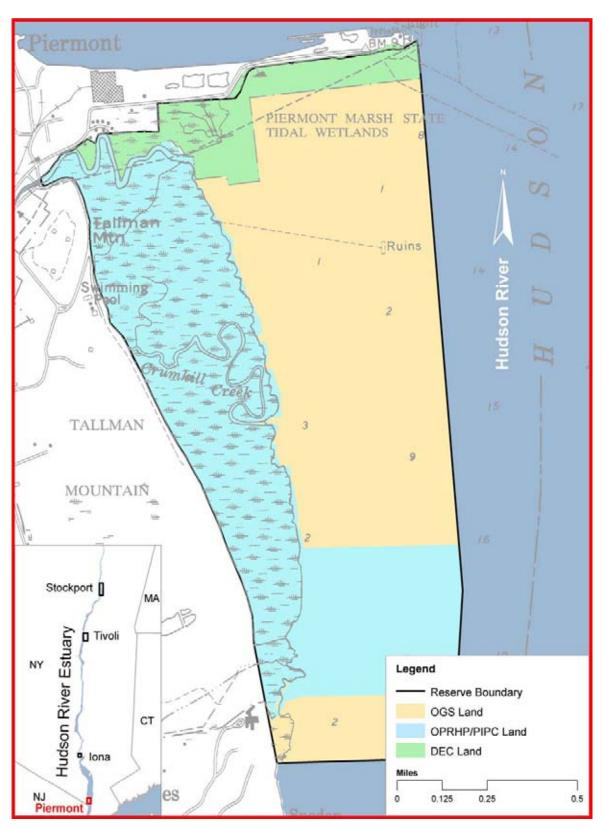


Figure 6
Land Ownership at Piermont Marsh.



As lead agency, NYSDEC is the principal state contact with NOAA for the Reserve program, as well as the recipient agency for NOAA capital, land acquisition, and operations financial assistance awards. NYSDEC hires and directs Reserve staff and carries out the Reserve programs in education, research and monitoring, resource protection and stewardship, and estuary training; operates the Norrie Point Environmental Center headquarters; prepares the Reserve management plan; coordinates implementation of the Reserve management plan; maintains records related to grants; prepares reports; and reviews management plan policies. NYSDEC participates in the development and implementation of management plans and manages land under its jurisdiction in conformance with this plan. NYSDEC is responsible for assisting other agencies in developing and reviewing management plans related to Reserve lands they maintain and effecting changes in these plans through Reserve staff input. NYSDEC actions undertaken within New York's coastal zone area must be consistent with state coastal management policies.

Within NYSDEC's matrix organization, the Reserve has both a programmatic home and an organizational home based on geography. The Reserve is programmatically housed in the Office of Natural Resources under the Division of Fish, Wildlife and Marine Resources, within the Bureau of Marine Resources' Marine Habitat Protection Section. The Bureau of Marine Resources is a central office unit that operates out of East Setauket, NY on Long Island. Organizationally, and for staff reporting purposes, the Reserve operates out of NYSDEC Region 3 in New Paltz, NY, and staff report through the Regional Supervisor of Natural Resources to the Regional Director. Organizational matrices are included in Appendix 5.

A key feature of the Reserve's organizational landscape is the NYSDEC Hudson River Estuary Program, a unique regional partnership leading the restoration of the Hudson River through implementation of the Hudson River Action Agenda. The Estuary Program, through its Action Agenda, grants to communities, and partnerships, seeks to address the priorities of sustainability, global warming, promoting smart growth and green communities, improving stewardship of and public opportunities to enjoy our natural assets, and building toxic free communities and a toxics free future. The Reserve is closely linked to the Estuary Program. Several Reserve projects and programs are consistent with and support the attainment of several goals of the Hudson River Action Agenda, including those related to conservation of river and shoreline habitats, restoration of fisheries, conservation of biodiversity, protection of streams, development of public access, promotion of public understanding of the Hudson River, and waterfront revitalization. The Reserve depends on the Estuary Program to fund one full-time contractual position, and the Reserve supervises the work of two other full-time Estuary Program staff. These and other federally funded Reserve contract staff positions are administered under NYSDEC Estuary Program contracts with either the Cornell University Water Resources Institute or the New England Interstate Water Pollution Control Commission.

The Hudson River Valley Greenway, which exists as both a state agency and a non-profit corporation, has been a vital partner to the Reserve. It has administered NOAA annual monitoring grants for over a decade, as well as other research and education projects supported with non-State funding. The Greenway also collaborates with the Reserve on matters of waterfront access, water and land trails, and training.

The New England Interstate Water Pollution Control Commission (NEIWPCC) has also been an

important administrative partner to the Reserve. NEIWPCC is a not-for-profit interstate agency that serves and assists its member states -- Connecticut, Maine, Massachusetts, New Hampshire, New York, Rhode Island, and Vermont – in matters related to surface water protection, wetlands restoration, nonpoint source pollution, water allocation, and underground storage tanks. Several Reserve staff members are NEIWPCC employees through a contract with the NYSDEC, administered by the Hudson River Estuary Program.

Operational Capacity

Staff

The Reserve is staffed by a complement of talented individuals with diverse training and experience that equip them to plan, operate and deliver effective education, training, stewardship, research and monitoring programs. Staff duties, status, and funding are included in Appendix 5. Only two full-time Reserve staff positions are State Civil Service – the reserve manager (Biologist 2) and education coordinator (Environmental Educator 2), and only one of these is statefunded. The Reserve lost a third (state-funded) Civil Service position (the research coordinator, a Biologist 1) in fall, 2007 when the incumbent left the Reserve and the position was eliminated by NYSDEC. The remaining four full-time Reserve staff positions are filled by contract employees, who are hired through a state contract with the New England Interstate Water Pollution Control Commission (NEIWPCC), based in Lowell, MA; the contract is administered by the NYSDEC Hudson River Estuary Program. One of the NEIWPCC contract employees, the research assistant, was promoted to fill the research coordinator position, eliminating the research assistant position, a full-time contract position. The Reserve is also staffed by a part-time, seasonal Civil Service maintenance position, a part-time NEIWPCC contract research assistant position, two 10-month and one 5-month Student Conservation Association interns, and a half-time employee hired through a NYSDEC contract with Cornell University. Two other staff positions, the benthic mapping coordinator and the habitat restoration coordinator, are NEIWPCC contract employees of the NYSDEC Hudson River Estuary Program who are assigned to the Reserve.

The Reserve needs the following additional staff to meet our NOAA obligations. First, a Research Assistant/System-Wide Monitoring Program (SWMP) technician is needed to fulfill the requirements of the SWMP program. In addition, NOAA requires that all core positions be state funded. At present, the Research Coordinator and Education Coordinator positions are on the federal grant. This has been a continuing issue in NOAA evaluations. At the last NOAA evaluation, December 2008, DEC executive staff identified two possible strategies for short-term solutions including use of private/trust funds and enforcement penalties to meet these shortfalls. New York State's dire budget situation may preclude progress in the near term.

The Reserve relies on state funding (e.g., general fund, environmental protection fund, invasive species management funds) and state resources (e.g., staff of the Division of Operations and Division of Fish, Wildlife, and Marine Resources) to operate NYSDEC-managed sites at Stockport Flats, Tivoli Bays, and Piermont Marsh. In addition Reserve operational capacity is supplemented by the staff and resources of other land management agencies that oversee lands at Stockport Flats (Hudson River Islands State Park, out of the OPRHP Saratoga-Capital District Region), Iona Island (Bear Mountain State Park, out of the OPRHP Palisades Region), and Pier-

mont Marsh (Tallman Mountain State Park, also out of the OPRHP Palisades Region).

Facilities

With the Reserve's move to the Norrie Point Environmental Center in January, 2007, and the completion of the research laboratory in spring, 2008, the Reserve at long last has the space and facilities it needs to accomplish its mission and goals. At the Norrie Center, two large meeting rooms, a wet classroom, and access to outdoor field laboratory areas enable the Reserve to operate diverse public, K-12, post-graduate, training and professional development activities. All staff members now have offices. Research and monitoring programs are expanding with the addition of a long-term monitoring station at Norrie and sufficient work space for staff, interns, and visiting scientists. Over the next two years, the Reserve will take steps to conserve energy and add sustainable energy sources, including installation of insulation, motion detectors for lights, and solar panels. The Reserve occupies the Norrie Point Environmental Center under the terms of a memorandum of understanding between NYSDEC and NYS OPRHP (Appendix 6). Both the OPRHP Taconic Region and the Margaret Lewis Norrie State Park are important partners in the operation and maintenance of the Norrie Point Environmental Center.

The Reserve maintains three boats and a fleet of canoes, and has three trucks and one car provided by the NYSDEC Region 3 office. One of the boats is berthed at the Norrie Point marina, located ¼ mile north of the Norrie Point Environmental Center and operated by the Margaret Lewis Norrie State Park. The Reserve currently lacks adequate storage facilities for its boats.

The Reserve maintains a presence in the Tivoli Village Hall at the Tivoli Bays Visitor Center, located just north of the Tivoli Bays site, under the terms of a letter of agreement (Appendix 7) with the Village of Tivoli. The Tivoli Bays Visitor Center houses the *Doorway to the Bays* interpretive exhibit and a collection of Hudson River books, and is the venue for a monthly public lecture series (Tivoli Bays Talks), "Live Wednesdays", and other programs.

Lastly, the Reserve continues to have a presence at the Bard College Field Station, the Reserve's headquarters from 1985 to 2007. The Reserve maintains a weather station, oversees limited research activity by staff and visiting scientists who use the Reserve's office and field station laboratories, and stores canoes used primarily for public programs at Tivoli North Bay inside the Field Station's security fence.

Reserve Site Descriptions

Site descriptions of the four Reserve sites appear below, however addition details about the sites and the Hudson River ecosystem may be found in the *Ecological Profile of the Hudson River National Estuarine Research Reserve*, by Yozzo et al., 2005.

Stockport Flats

Location and Ownership -- Stockport Flats is the northernmost site in the Reserve, located in Columbia County, a few miles north of the city of Hudson, in the towns of Stockport and Stuyvesant. Most of this site lies west of the east shore railroad line. Nearly all of the Stockport Flats'

1543 acres is in New York State ownership under the jurisdiction of the NYSDEC, OPRHP, and OGS. Three small parcels are private land inholdings. (See Figure 3). Stockport Flats and Nutten Hook appear on the U.S.G.S. 7.5 minute series Hudson North topographic quadrangle. Portions of the site are adjacent to the Hudson River Federal Navigation Channel.

Description -- Stockport Flats is a five-mile, narrow mosaic of landforms on the east side of the Hudson River, about 125 miles north of Manhattan. The north end of the site consists of Nutten Hook, a bedrock outcropping that juts into the river, sheltering a large, high-quality non-tidal swamp and adjoining freshwater tidal wetlands. The Scott Ice House, a barn and a caretaker's house, are located at Nutten Hook. Between Nutten Hook and Little Nutten Hook is nearly a mile of rich, floodplain forest bordered by vegetated tidal flats. The next two miles encompass Gay's Point and Stockport Middle Ground Island, both reforested dredge spoil deposits that are comprise the Hudson River Islands State Park. Proceeding south is the mouth of Stockport Creek, a large tributary stream; a portion of the upland bluff south of Stockport Creek; the dredge spoils and expansive tidal wetlands between Stockport Creek and Priming Hook; and the northern end of Priming Hook, another dredge spoil feature. Figure 7 depicts land types and land use within and adjacent to this site. Details about public access appear in Appendix 8.

Special Designations – Stockport Flats includes, or is included in, many specially designated areas.

- The Scott Ice House at Nutten Hook is listed on both the National Register of Historic Places and the State Register of Historic Places. The site and an access lane from Route 9J are protected by a conservation easement held by Scenic Hudson Land Trust.
- The Hudson River Islands State Park lies wholly within the Stockport boundary. It is managed in accordance with the OPRHP's "Hudson River Islands State Park Interim Management Guide".
- Stockport Flats was identified by New York Audubon as the Stockport Flats Important Bird Area because it supports significant populations of bird species that require freshwater tidal marshes, as well as species listed as endangered, threatened, or of special concern.
- The Stockport Creek and Flats Significant Coastal Fish and Wildlife Habitat, designated by the NYS DOS, includes most of this Reserve site, as well as areas to its south and east. It is recognized for its vast expanses of shallows and flats, and its inclusion of the tidal Stockport Creek, the second largest unobstructed tidal and freshwater stream on the Hudson River. It is characterized as a high diversity habitat of excellent quality that has experienced limited disturbance.
- Stockport Flats is part of the Columbia-Green North Scenic Area of Statewide Significance, which is also designated by the DOS.

Tivoli Bays

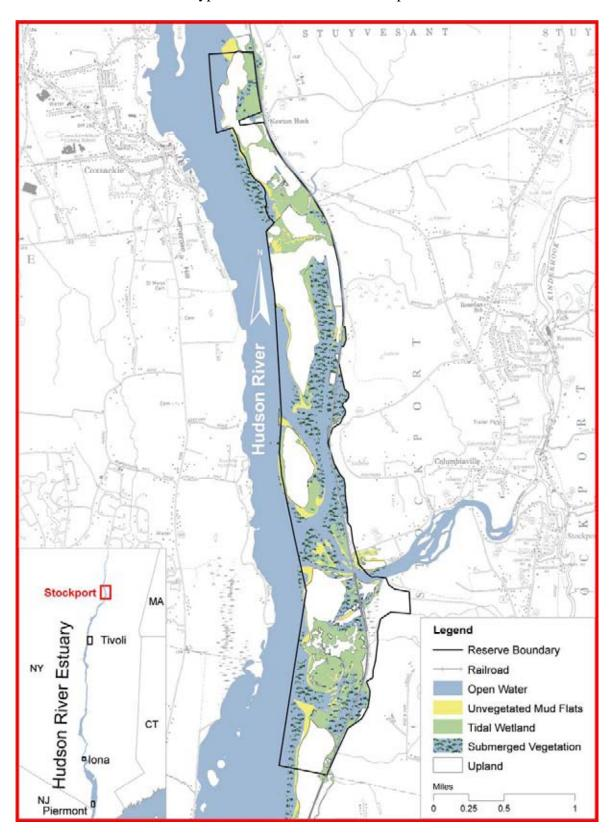
Location and Ownership -- Tivoli Bays is a 1722-acre site in the Dutchess County Town of Red Hook that extends two miles along the east shore of the Hudson River between the villages of Tivoli and Barrytown, about 100 miles north of Manhattan. The Hudson is tidal freshwater at the Tivoli Bays, with an average tidal range of 3.9 feet. The Stony Creek has a watershed area of 22.2 square miles draining into Tivoli North Bay and the Saw Kill has a watershed area of 22.0 square miles draining into Tivoli South Bay. This site is managed by NYSDEC as the Tivoli Bays Wildlife Management Area, the Tivoli Bays State Nature and Historical Preserve, and as part of the Reserve. Two parcels of the site are private lands with a conservation easement. In addition, one parcel is a private land inholding. (See Figure 4).

Description -- The Tivoli Bays site includes two large coves on the east shore of the Hudson River inside the railroad tracks, including Tivoli North Bay, a large intertidal marsh, and Tivoli South Bay, a large, shallow cove with mudflats exposed at low tide. The site also includes an extensive upland buffer area bordering Tivoli North Bay; sections of upland shoreline along Tivoli South Bay; Cruger Island and Magdalen Island, two bedrock islands west of the railroad; extensive subtidal shallows, and the mouths of two tributary streams, the Stony Creek and Saw Kill. Figure 8 depicts land types and land use within and adjacent to this site. Details about public access appear in Appendix 8. From 1985 to 2007, the Reserve was headquartered at the Bard College Field Station, located at the mouth of the Saw Kill where it enters Tivoli South Bay.

Special Designations – The Tivoli Bays has many special designations.

- The Tivoli Bays is a large and diverse habitat for many migratory and resident dabbling ducks, raptors, songbirds, and wading birds, some of which are threatened or endangered. As a result, it has been designated by New York Audubon as the Tivoli Bays Important Bird Area, based on the documented occurrence of several breeding marsh birds. It was also designated by NYSDEC a New York Bird Conservation Area in recognition of its unique breeding marsh bird community, its prominence as a staging area for migrating waterfowl, and its upland forest and shrub areas which provide migratory stopover habitat for many songbirds.
- The Tivoli Bays is part of the North and South Tivoli Bays Significant Coastal Fish and Wildlife Habitat, designated by the NYS DOS. It is recognized as being a large mosaic of freshwater tidal habitats, including shallows, lower marsh, upper marsh, tidal swamp forest, rocky shore, and tidal creek that are important to a variety of fish, turtles, birds, and mammals.
- In 2007, on the 25th anniversary of the Reserve, the Tivoli Bays was designated by NYSDEC as the first Natural Heritage Area in New York State. The designation of the Tivoli Bays Natural Heritage Area made the protection of rare plants, fauna, and natural habitats a key management priority of the site.

Figure 7
Land Type and Use in and Near Stockport Flats.



- Tivoli Bays is part of the Estates District Scenic Area of Statewide Significance, which is also designated by the NYS DOS. The Tivoli Bays sub-unit is recognized as an "unspoiled landscape of marsh and islands, offering extensive views of the Hudson and western shore." The Tivoli Bays is also included in the Mid-Hudson Historic Shorelands Scenic District designated under Article 49 of the Environmental Conservation Law.
- The Tivoli Bays is part of the Hudson River National Historic Landmark District, and is
 included in the Sixteen Mile Historic District, which is listed in the National and State
 Registers of Historic Places. Most of the estates within this historic corridor were associated with the Livingston family.

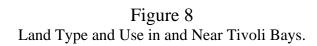
Iona Island

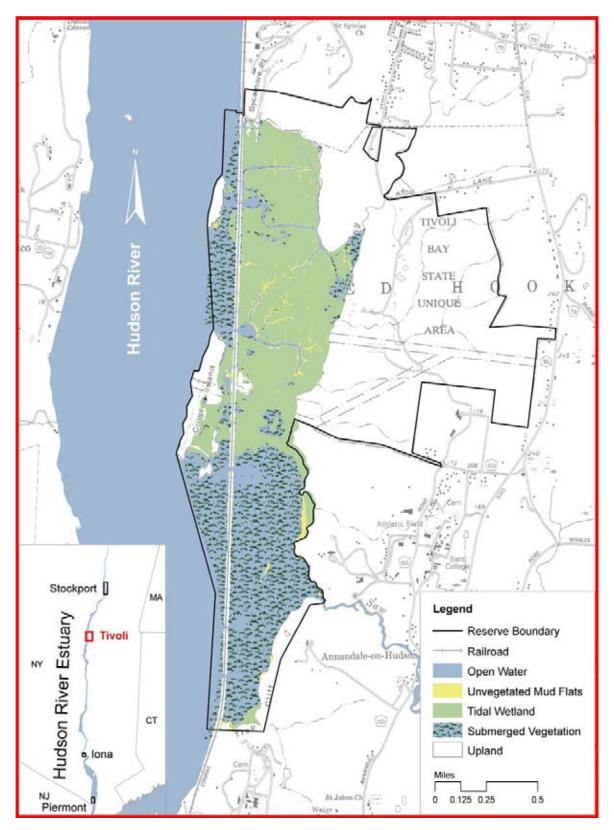
Location and Ownership -- Iona Island is located in the Town of Stony Point in Rockland County, six miles south of West Point. The 556-acre site is part of Bear Mountain State Park, an element in the Palisades Interstate Park System. Iona Island and its associated tidal wetlands have been designated a National Natural Landmark by the National Park Service, and as a New York State Important Birding Area. This site is under the jurisdiction of the Palisades Interstate Park Commission. Iona Island appears on the Peekskill U.S.G.S. 7.5 minute series topographic quadrangle.

Description -- Iona Island is a rocky, bedrock island in the midst of the Hudson Highlands bordered to the west and southwest by 270 acres of wetlands -- Salisbury and Ring Meadows, two large tidal marshes; the mouth of Doodletown Brook, a high gradient freshwater stream; and Doodletown Bight, an expanse of shallows and mudflats. A separate island, Round Island, was attached to the south end of Iona Island with fill in the early 20th century. The marshes and shallows occupy about one mile of river bed between Iona Island and the west shore. The salinity of the Hudson River at Iona ranges from slightly brackish (6 ppt) to fresh water. Although the adjacent Hudson River channel is over 140 feet deep, most of the site is very shallow, ranging from 1 to 3 feet deep. The tidal range here is about 2.8 feet. Doodletown Brook is the principal tributary to the site, and drains 2.9 square miles. Figure 9 depicts land types and land use within and adjacent to this site. Details about public access appear in Appendix 8.

Special Designations – Iona Island has many special designations.

• Iona Island and its environs support marsh-nesting birds, waterfowl, warblers, shorebirds, bald eagles, amphibians, reptiles and fish spawning and nursery areas. It was designated a bird sanctuary in 1947 by the Palisades Interstate Park Commission to protect wintering bald eagles. In 1997, it was designated by the National Audubon Society as the Doodletown and Iona Island Important Bird Area, based on the importance of the site for wintering bald eagles, songbirds, and marsh birds. It was also designated by NYSOPRHP the Iona Island/Doodletown Bird Conservation Area in 1998 for its habitat for eagles and migratory birds.



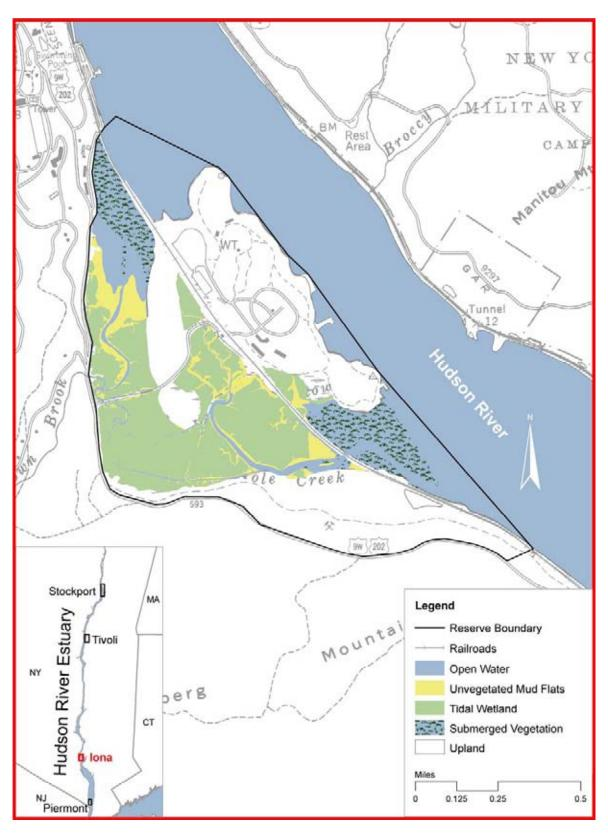


- The marshes included in the Iona Island Reserve site are part of the Iona Island Marsh Significant Coastal Fish and Wildlife Habitat, designated by the NYS DOS. This tidal marsh complex is the third largest in the lower estuary. At the time of designation, it was recognized as being important as nesting habitat for marsh and other birds, as well as being highly diverse habitat of excellent quality that had experienced modest disturbance.
- Iona Island is a National Natural Landmark, designated by the National Park Service.
- Iona Island is part of the Hudson Highlands Scenic Area of Statewide Significance, designated by the NYS DOS. The Iona Island Marsh and Iona Island sub-units are recognized for the juxtaposition of expanses of water and wetlands and rugged rocky island topography, all against a backdrop of steep mountain slopes. The road across Iona Island is designed a scenic road under Article 49 of the Environmental Conservation Law.

Other Issues – For the first half of the 20th Century, the United States operated the Iona Island Naval Ammunition Depot, with over a hundred buildings assembling and shipping arms for both world wars. Because of these operations and the associated risk of residual contamination, the United States Army Corps of Engineers (USACE) investigated the site under the Defense Environmental Restoration Program in 2007-2008, with particular attention to a 1903 explosion site. Surface soil and sediment samples were collected and analyzed for select metals and explosives. Surface soil samples had concentrations of lead that surpassed those suitable for human health criteria and lead was deemed a chemical of potential concern (COPC). Antimony, copper, and lead exceeded background surface soil concentrations and ecological screening criteria, and were labeled chemicals of potential ecological concern (COPECs). The sediment samples showed antimony and lead to be COPC and that antimony, copper, lead, nickel, and zinc were COPECs. There were no explosives found in any surface soil or sediment samples.

A more detailed investigation into soil and sediment analysis will be conducted in future site assessments. Neither time critical removal action nor non-time critical removal action was necessary for materials at the 1903 explosion site. Site inspections preceding 2007 have revealed munitions related items and munitions debris however; additional inspection as of December 2007 indicated no Munitions and Explosives of Concern or Munitions Debris. Additional studies are recommended to focus on munitions, but not Hazardous Toxic and Radiological Waste issues. No immediate human health risk has been identified.

Figure 9
Land Type and Use in and Near Iona Island.



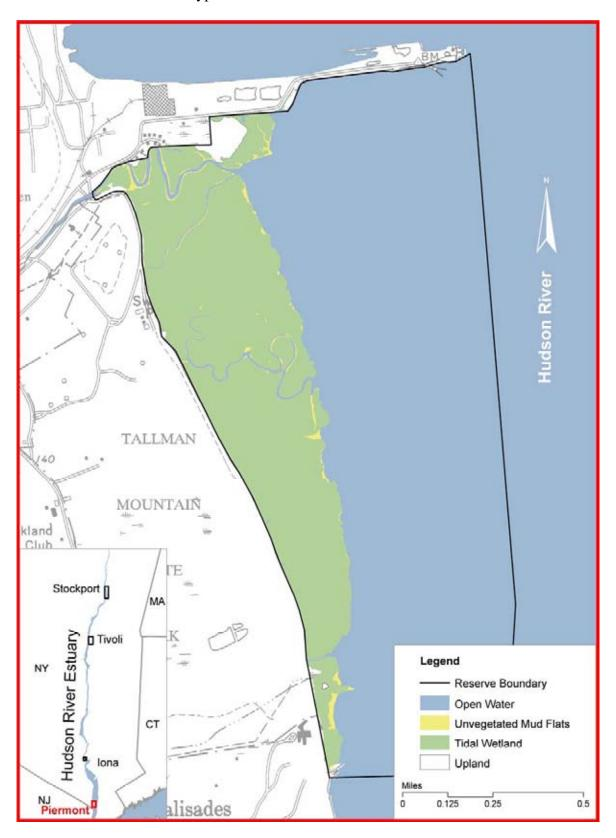
Piermont Marsh

Location and Ownership -- Piermont Marsh is located on the west shore of the Tappan Zee in the Town of Orangetown in Rockland County, about 25 miles north of Manhattan. The site lies at the southern edge of the Village of Piermont, four miles south of Nyack, and occupies two miles of shoreline south of the mile-long Erie Pier. Most of Piermont Marsh is part of Tallman Mountain State Park, an element of the Palisades Interstate Park system. The small section of marsh north of the Sparkill Creek is under DEC jurisdiction. Piermont Marsh appears on the Nyack U.S.G.S. 7.5 minute topographic quadrangle. Figure 10 depicts land types and land use within and adjacent to this site. Details about public access appear in Appendix 8.

Description – Piermont Marsh's 1,017 acres include the mouth of Sparkill Creek, an extensive brackish marsh dominated by Phragmites australis, and extensive adjacent tidal shallows. The salinity of the Hudson River at Piermont is generally brackish, although it ranges from fresh water to 12 ppt. The average tidal range is 3.2 feet. The Sparkill Creek discharges into the north end of the marsh, draining 11.1 square miles of developed watershed.

Special Designations – Piermont Marsh is designated the Piermont Marsh Significant Coastal Fish and Wildlife Habitat by the NYS DOS for its extensive brackish tidal marsh bordered by shallows and mudflats that are important for resident, breeding, and migratory birds and a host of other vertebrates and invertebrates.

Figure 10 Land Type and Use in and Near Piermont Marsh.



II. FEDERAL PROGAM GUIDELINES

Research and Monitoring Plan [§921.50]

The reserve system provides a mechanism for addressing scientific and technical aspects of coastal management problems through a comprehensive, interdisciplinary, and coordinated approach. Research and monitoring programs, including the development of baseline information, form the basis of this approach. Reserve research and monitoring activities are guided by the reserve system research and monitoring plan 2006-2011 which identifies goals, priorities, and implementation strategies. This approach, when used in combination with the education and outreach programs, will help ensure the availability of scientific information that has long-term, system-wide consistency and utility for managers and members of the public to use in protecting or improving natural processes in their estuaries. Research at the Hudson River Reserve is designed to fulfill the Reserve System goals as defined in program regulations. These include:

- Address coastal management issues identified as significant through coordinated estuarine research within the System;
- Promote Federal, state, public and private use of one or more reserves within the System when such entities conduct estuarine research; and
- Conduct and coordinate estuarine research within the System, gathering and making available information necessary for improved understanding and management of estuarine areas.

Reserve System Research Funding Priorities

Federal regulations, 15 C.F.R. Part 921.50 (a), specify the purposes for which research funds are to be used:

- Support management-related research that will enhance scientific understanding of the Reserve ecosystem,
- Provide information needed by reserve managers and coastal ecosystem policy-makers, and
- Improve public awareness and understanding of estuarine ecosystems and estuarine management issues.

The reserve system has identified the following five priority research areas to complement the funding priorities outlined above:

- 1. Habitat and ecosystem processes
- 2. Anthropogenic influences on estuaries
- 3. Habitat conservation and restoration
- 4. Species management
- 5. Social science and economics

Reserve System Research Goals

The reserve system research goals are embedded in Goal 2 of the Reserve System Strategic Plan 2005-2010, 'Increase the use of reserve science and sites to address priority coastal management issues,' and are outlined in the 2006-2011 Reserve System Research and Monitoring Plan. They

include:

- Biological, chemical, physical, and ecological conditions of reserves are characterized and monitored to describe reference conditions and to quantify change.
- Scientists conduct research at reserves that is relevant to coastal management needs and increases basic understanding of estuarine processes.
- Scientists have access to NERRS datasets, science products and results.
- The scientific, coastal management and education communities, as well as the general public, use data, products tools, and techniques generated at the NERRS.

Currently, there are two reserve system-wide efforts to fund estuarine research. The Graduate Research Fellowship Program (GRF) supports students to produce high quality research in the reserves. The fellowship provides graduate students with funding for 1-3 years to conduct their research, as well as an opportunity to assist with the research and monitoring program at a reserve. Projects must address coastal management issues identified as having regional or national significance; relate them to the reserve system research focus areas; and be conducted at least partially within one or more designated reserve sites. Proposals must focus on the following areas: 1) Eutrophication, effects of non-point source pollution and/or nutrient dynamics; 2) Habitat conservation and/or restoration; 3) Biodiversity and/or the effects of invasive species; 4) Mechanisms for sustaining resources within estuarine ecosystems; or 5) Economic, sociological, and/or anthropological research applicable to estuarine ecosystem management.

Students work with the research coordinator or manager at the host reserve to develop a plan to participate in the reserve's research and/or monitoring program. Students are asked to provide up to 15 hours per week of research and/or monitoring assistance to the reserve; this training may take place throughout the school year or may be concentrated during a specific season.

Secondly, research is funded through the Cooperative Institute for Coastal and Estuarine Environmental Technology (CICEET), a partnership between NOAA and the University of New Hampshire (UNH). CICEET uses the capabilities of UNH, the private sector, academic and public research institutions throughout the U.S., as well as the 27 reserves in the reserve system, to develop and apply new environmental technologies and techniques.

System-Wide Monitoring Program

It is the policy of the Hudson River Reserve to implement each phase of the System-Wide Monitoring Plan initiated by ERD in 1989, and as outlined in the reserve system regulations and strategic plan:

- Phase I: Environmental Characterization, including studies necessary for inventory and comprehensive site descriptions;
- Phase II: Site Profile, to include a synthesis of data and information; and
- Phase III: Implementation of the System-wide Monitoring Program.

The System-wide Monitoring Program provides standardized data on national estuarine environmental trends while allowing the flexibility to assess coastal management issues of regional

or local concern. The principal mission of the monitoring program is to develop quantitative measurements of short-term variability and long-term changes in the integrity and biodiversity of representative estuarine ecosystems and coastal watersheds for the purposes of contributing to effective coastal zone management. The program is designed to enhance the value and vision of the reserves as a system of national references sites. The program also takes a phased approach and focuses on three different ecosystem characteristics.

- 1. Abiotic Variables: The monitoring program currently measures pH, conductivity, salinity, temperature, dissolved oxygen, turbidity, water level and atmospheric conditions. In addition, the program collects monthly nutrient and chlorophyll *a* samples and monthly diel samples at one System-Wide Monitoring Program (SWMP) data logger station. Each reserve uses a set of automated instruments and weather stations to collect these data for submission to a centralized data management office.
- 2. Biotic Variables: The reserve system is focusing on monitoring biodiversity, habitat and population characteristics by monitoring organisms and habitats as funds are available.
- 3. Watershed and Land Use Classifications: This component attempts to identify changes in coastal ecological conditions with the goal of tracking and evaluating changes in coastal habitats and watershed land use/cover. The main objective of this element is to examine the links between watershed land use activities and coastal habitat quality.

These data are compiled electronically at a central data management "hub", the Centralized Data Management Office (CDMO) at the Belle W. Baruch Institute for Marine Biology and Coastal Research of the University of South Carolina. They provide additional quality control for data and metadata and they compile and disseminate the data and summary statistics via the Web (http://cdmo.baruch.sc.edu) where researchers, coastal managers and educators readily access the information. The metadata meets the standards of the Federal Geographical Data Committee.

Education Plan [§921.13(a)(4)]

The reserve system provides a vehicle to increase understanding and awareness of estuarine systems and improve decision-making among key audiences to promote stewardship of the nation's coastal resources. Education and interpretation in the reserves incorporates a range of programs and methodologies that are systematically tailored to key audiences around priority coastal resource issues and incorporate science-based content. Reserve staff members work with local communities and regional groups to address coastal resource management issues, such as non-point source pollution, habitat restoration and invasive species. Through integrated research and education programs, the reserves help communities develop strategies to deal successfully with these coastal resource issues.

Formal and non-formal education and training programs in the NERRS target K-12 students, teachers, university and college students and faculty, as well as coastal decision-maker audiences such as environmental groups, professionals involved in coastal resource management, municipal and county zoning boards, planners, elected officials, landscapers, eco-tour operators and professional associations.

K-12 and professional development programs for teachers include the use of established coastal and estuarine science curricula aligned with state and national science education standards and frequently involves both on-site and in-school follow-up activity. Reserve education activities are guided by national plans that identify goals, priorities, and implementation strategies for these programs. Education and training programs, interpretive exhibits and community outreach programs integrate elements of NERRS science, research and monitoring activities and ensure a systematic, multi-faceted, and locally focused approach to fostering stewardship.

Reserve System Education Goals

The National Estuarine Research Reserve System's mission includes an emphasis on education, interpretation, and outreach. Education policy at the Hudson River Reserve is designed to fulfill the reserve system goals as defined in the regulations (15 C.F.R Part 921(b). Education goals include:

- Enhance public awareness and understanding of estuarine areas and provide suitable opportunities for public education and interpretation;
- Conduct and coordinate estuarine research within the system, gathering and making available information necessary for improved understanding and management of estuarine areas.

Reserve System Education Objectives

Education-related objectives in the Reserve System Strategic Plan 2005-2010 include:

- 1. People are aware of the ecological, economic, historical, and cultural importance of estuarine resources.
- 2. People understand how human choices and natural disturbances impact social, economic, and estuarine ecological systems.
- 3. People apply science-based information when making decisions that could impact coastal and estuarine resources.

Reserve System Coastal Training Program

The Coastal Training Program (CTP) provides up-to-date scientific information and skill-building opportunities to coastal decision-makers who are responsible for making decisions that affect coastal resources. Through this program, National Estuarine Research Reserves can ensure that coastal decision-makers have the knowledge and tools they need to address critical resource management issues of concern to local communities.

Coastal Training Programs offered by reserves relate to coastal habitat conservation and restoration, biodiversity, water quality and sustainable resource management and integrate reserve-based research, monitoring and stewardship activities. Programs target a range of audiences, such as land-use planners, elected officials, regulators, land developers, community groups, environmental non-profits, business and applied scientific groups. These training programs provide

opportunities for professionals to network across disciplines, and develop new collaborative relationships to solve complex environmental problems. Additionally, the CTP provides a critical feedback loop to ensure that professional audiences inform local and regional science and research agendas. Programs are developed in a variety of formats ranging from seminars, hands-on skill training, participatory workshops, lectures, and technology demonstrations. Participants benefit from opportunities to share experiences and network in a multidisciplinary setting, often with a reserve-based field activity.

Partnerships are important to the success of the program. Reserves work closely with State Coastal Programs, Sea Grant College extension and education staff, and a host of local partners in determining key coastal resource issues to address, as well as the identification of target audiences. Partnerships with local agencies and organizations are critical in the exchange and sharing of expertise and resources to deliver relevant and accessible training programs that meet the needs of specific groups.

The Coastal Training Program requires a systematic program development process, involving periodic review of the reserve niche in the training provider market, audience assessments, development of a three to five year program strategy, a marketing plan and the establishment of an advisory group for guidance, program review and perspective in program development. The Coastal Training Program implements a performance monitoring system, wherein staff report data in operations progress reports according to a suite of performance indicators related to increases in participant understanding, applications of learning and enhanced networking with peers and experts to inform programs.

III. MISSION, GOALS, AND OBJECTIVES

Mission

Improve the health and vitality of the Hudson River Estuary by protecting estuarine habitats through integrated education, training, stewardship, restoration, and monitoring and research programs.

Goals and Objectives

GOALS OF THE HUDSON RIVER NERR

- 1. Increase scientific understanding of HR Estuary habitats.
- 2. Increase estuarine literacy to promote active stewardship and environmentally sustainable behaviors and decisions.
- 3. Increase informed decision-making to protect and enhance Hudson River habitats.
- 4. Enhance stewardship of the land and water ecosystems within the Reserve.
- 5. Enhance Reserve operational capacity and facilities to enable the Reserve to support programmatic goals

1. Increase scientific understanding of HR Estuary habitats

Objective 1: All Hudson River aquatic and shoreline habitats are mapped and inventoried to document their location, distribution and characteristics.

Objective 2: Habitat functions of selected estuarine habitats are characterized to inform resource management decisions.

Objective 3: Spatial and temporal changes in estuarine habitats, as well as tributaries to Reserve sites, are characterized.

Objective 4: Human impacts on Hudson River habitats are identified along with the means to reduce these impacts.

Objective 5: Social science and assessment tools are developed and used to advance habitat protection and ecosystem management.

Objective 6: Scientists, managers and educators are provided access to original data and synthesized scientific information about the Reserve and Hudson River habitats.

Objective 7: Research on Reserve priority topics is conducted at Reserve sites and elsewhere in the estuary.

Objective 8: Reserve research programs are coordinated with those of key research partners.

Objective 9: Reserve research programs are coordinated with and supportive of other Reserve programs.

2. Increase estuarine and climate literacy to promote active stewardship and environmentally sustainable behaviors and decisions.

Objective 1: The general public enjoys, understands and appreciates Hudson River Estuary habitats and realizes that personal choices affect water quality, estuarine ecosystem health and severity of future climate change.

Objective 2: Key community groups understand threats to the Hudson River Estuary's health (particularly the effects of climate change), acquire knowledge for more informed lifestyle choices and act as better estuary stewards.

Objective 3: K-12 students learn about the Hudson River Estuary and make connections between their actions and the health of the estuary and its habitats.

Objective 4: Post-secondary students increase their awareness of issues affecting the Hudson River Estuary ecosystem and learn about resources available, including current scientific research, to address these issues.

Objective 5: Teachers and non-classroom environmental educators routinely incorporate Hudson River issues, lessons, examples, and data into formal instruction for students at all levels.

Objective 6: Reserve education programs are coordinated with those of key education partners.

Objective 7: Reserve education programs are coordinated with and supportive of other Reserve programs.

3. Increase informed decision-making to protect and enhance Hudson River habitats.

Objective 1: Decision-makers have an increased awareness of climate change impacts and increasingly plan for adaptation.

Objective 2: Decision makers include science-based information about protection and restoration of Hudson River habitats in planning and management documents, regulatory decision-making, and project implementation.

Objective 3: Decision-makers have an increased knowledge and capacity to protect upland and aquatic biodiversity.

Objective 4: Estuary Training Program events and activities address the needs of key audiences and result in positive outcomes.

Objective 5: Reserve training programs are coordinated with those of key outreach and training partners.

Objective 6: Reserve training programs are coordinated with and supportive of other Reserve programs.

4. Enhance stewardship of the land and water ecosystems within the Reserve.

Resource Protection Plan

Objective 1: Natural and cultural resources in the Reserve are protected.

Objective 2: Human impacts on Reserve sites are managed.

Objective 3: Reserve stewardship programs are coordinated with those of partners and other Reserve programs.

Habitat Restoration Plan

Objective 1: Selected high priority invasive species are managed at Reserve sites to restore and maintain natural communities.

Objective 2: Ecologically-based shoreline erosion control techniques are applied to enhance shoreline function at Reserve sites.

Objective 3: Secondary channel restoration is implemented where possible to restore or improve vegetated shallow and intertidal habitats.

Land Acquisition Plan

Objective 1: Significant and sensitive natural resources areas in and around the Reserve are protected through land acquisition.

Objective 2: Reserve boundaries are adjusted to reflect recent or future land acquisitions.

5. Enhance Reserve operational capacity and facilities to enable the Reserve to support programmatic goals and objectives

Administration and Operations Plan

Objective 1: The Reserve's staff is of sufficient size and capabilities to administer and deliver effectively its mandated and assigned programs.

Objective 2: Reserve component sites and facilities are managed effectively with adequate interand intra-agency coordination at the site level.

Facilities Plan

Objective 1: The Reserve increases the energy efficiency of operations at the Norrie Point Environmental Center.

Objective 2: The Reserve insures effective management of on- and off-site Reserve facilities to support research, education, and resource protection objectives.

Objective 3: The Reserve supports clean-up of deteriorated Reserve facilities.

Access Plan

Objective 1: Public access is provided to Reserve sites to an extent compatible with conservation of the Reserve's natural resources and ecological integrity.

Objective 2: Access to Reserve sites is monitored and managed to minimize negative human impacts.

IV. RESEARCH AND MONITORING PLAN:

Increasing scientific understanding of Hudson River Estuary habitats

Background

The four Reserve sites embrace a diversity of biological and geophysical features, and are influenced by a wide variety of land use and development in surrounding lands throughout the 152-mile span of the estuary. In addition, through its work on habitat elements of the Hudson River Estuary Action Agenda, Reserve inventory and assessment efforts of the past decade have extended to all waters of the Hudson River Estuary, from the Verrazano Narrows Bridge to the Troy Dam. These projects, accomplished through broad collaborations, have targeted real gaps in scientific knowledge of the Hudson and have created a significant legacy and foundation for future management and scientific investigation.

Introduction to Reserve System Research Program

The NERRS research framework provides a mechanism for addressing scientific and technical aspects of coastal management problems through a comprehensive, interdisciplinary, and coordinated approach. Research and monitoring programs, including the development of baseline information, form the foundation of this approach, and are guided by national plans that identify system-wide goals, priorities, and implementation strategies and by the Hudson River Estuary Action Agenda, which focuses on local and regional needs.

Ecological understanding of our ecosystem is gained through research and monitoring, with a special focus on the relationships between ecosystem components and human activities. The latter can be either detrimental (i.e., unchecked development and loss of riparian areas) or restorative (i.e., enhancement of aquatic habitats or management of invasive species). In either case, scientific information is necessary for the best decisions on how to protect and enhance estuarine habitats and resources. This information is conveyed to the public and decision-makers through education and training programs described in more detail in chapters V and VI.

Ecological Profile of the Hudson River NERR

For more than 20 years, the research and monitoring conducted at the Reserve has contributed greatly to our understanding of the Hudson River ecology. Published in 2005, the *Ecological Profile of the Hudson River National Estuarine Research Reserve* provides a synthesis of this information and recommendations for research and monitoring over the next decade. At the same time, we will remain open and flexible to changing coastal management information needs and seek to address these.

Hudson River NERR Research and Monitoring Program

Research and Monitoring Objectives

Objective 1: All Hudson River aquatic and shoreline habitats are mapped and inventoried to document their location, distribution and characteristics.

Objective 2: Habitat functions of selected estuarine habitats are characterized to inform resource management decisions.

Objective 3: Spatial and temporal changes in estuarine habitats, as well as tributaries to Reserve sites, are characterized.

Objective 4: Human impacts on Hudson River habitats are identified along with the means to reduce these impacts.

Objective 5: Social science and assessment tools are developed and used to advance habitat protection and ecosystem management.

Objective 6: Scientists, managers and educators are provided access to original data and synthesized scientific information about the Reserve and Hudson River habitats.

Objective 7: Research on Reserve priority topics is conducted at Reserve sites and elsewhere in the estuary.

Objective 8: Reserve research programs are coordinated with those of key research partners.

Objective 9: Reserve research programs are coordinated with and supportive of other Reserve programs.

Strategies for Completing Baseline Inventory of Estuarine Habitats (Objective 1)

The Reserve has extended its research and monitoring capabilities estuary-wide and has taken the lead on coordinating Hudson River aquatic habitat inventory projects for the state under the Hudson River Estuary Program, in partnership with several public and private research institutions. To date, tidal wetlands larger than ½ acre, vegetated subtidal shallows, and river bottom areas more than 3 meters deep have been mapped using a combination of remote sensing (aerial photography, acoustic techniques) and field investigations. Baseline mapping of shoreline types is complete from the Tappan Zee Bridge north to the Troy Dam. Pilot investigations of shallow water mapping techniques are planned. The following strategies will be used to complete the baseline inventory of Hudson River habitats.

Shallow Water Mapping - The Reserve, in partnership with the Hudson River Estuary Program, will work with the Benthic Mapping Project partners to pilot shallow-water mapping techniques and complete mapping of about one-half of the Hudson's shallows using federal funds administered by the Coastal Services Center. The Reserve will seek funding to complete mapping the Hudson's shallows, which constitute about one-third of the Hudson River bottom, and to promote use of these data in storm surge modeling.

Shoreline and Near-Shore Upland Mapping - The Reserve will seek to complete the detailed mapping of shoreline types throughout the estuary from Manhattan to the Tappan Zee using its field-tested Hudson River Shoreline mapping protocol. The Reserve will also work with the

NYSDEC Division of Water and the Hudson River Estuary Program to foster partnerships that will enable detailed mapping of upland topography in the vicinity of the shoreline in order to improve the resolution of topographic maps. This may involve use of Light Detection and Ranging (LiDAR) tools and products, and associated flood prediction models, which will be used to forecast shoreline and near-shore areas that are vulnerable to increased submergence and flooding associated with climate change. This information will be used to promote conservation of areas that are likely to become estuarine habitats in the future.

Strategies for Determining Hudson River Habitat Functions (Objective 2)

The submerged, inter-tidal and shoreline communities of the Hudson River are rich and diverse, and they provide myriad benefits to creatures that live in and along the estuary. The habitat requirements of these life forms typically vary by species, life stage and season. Although the functions of some habitats are becoming better known, considerable work remains to elucidate many details. While these information needs extend beyond the capacity of the Reserve and its 5-year planning horizon, the following strategies will further our scientific understanding and management framework. All of this work will further habitat protection goals in the Hudson River Action Plan.

Invertebrate Community Maps for the River Bottom – The Reserve will seek funding to map invertebrate communities to identify fish and crustacean food sources. This work will build on pilot studies conducted under the benthic mapping project (by SUNY Stony Brook and Cary Institute of Ecosystem Studies scientists) to link benthic communities to geophysical attributes of the river bottom, as well as on the Hudson River Biocriteria Project, which sought to identify biological indicators of environmental conditions in the estuary.

Definition of Fish Habitats - Reserve staff have been working with the NYSDEC Hudson River Fisheries Unit and other fisheries scientists and ecologists to understand the distribution of sturgeon and crabs in their physical environment. In 2008 the Reserve staff worked with Rutgers University scientists to conduct a pilot survey of sturgeon spawning grounds with the autonomous vehicle REMA. Reserve staff will be working with the NYSDEC Hudson River Fisheries Unit and their contractors to map spawning grounds of several species of interest in the estuary. The Reserve will also seek to advance knowledge of habitat use by fish according to species, life stage and season.

Habitat Functions of Submerged Aquatic Vegetation (SAV) - Reserve staff worked with a team of scientists and educators (Cornell University, Cary Institute of Ecosystem Studies, and New York Sea Grant) to develop a synthesis document that summarizes and details habitat values and characteristics of Hudson River submerged aquatic vegetation. This work is part of the Reserve's biological monitoring phase (Phase II) work under the System Wide Monitoring Program (SWMP). Staff will continue work with this SAV team and others to advance knowledge of submerged aquatic vegetation functions.

Hudson River Tidal Wetlands Habitat Function – Reserve staff will seek to advance knowledge of tidal wetlands habitat function by continued development and verification of the Hudson River Wetland Functional Assessment Method to guide restoration planning and post restoration

success evaluation. This project is also performed in conjunction with Phase II of SWMP.

Hudson River Shorelines Habitat Function – Reserve staff are collaborating with research partners (Cary Institute of Ecosystem Studies) to determine habitat function for fish and invertebrates at several shoreline sites representing six common shoreline types that occur in the Hudson River Estuary. This work is being incorporated into a 6-year project, supported by the Cooperative Institute for Coastal and Estuarine Environmental Technology, to identify best approaches for mitigating shoreline erosion along sheltered coasts.



Reserve research staff sampling fish as part of Shorelines Habitat Function Study. Photo credit: Dan Miller.

<u>Strategies for Assessing Spatial and Temporal Change of Hudson River Habitats</u> (Objective 3)

The Reserve maintains several long-term, continuous data sets to test research hypotheses, identify short-term variability and long-term trends in estuarine ecosystem health, and provide a source of hypotheses on fundamental ecological relationships and coastal management questions. Over the next five years, Reserve staff will seek funding and partners to continue monitoring key attributes.

Monitoring Weather and Water Quality – The Reserve will continue to implement the NERRS SWMP and the Reserve's monthly water quality sampling program, as well as participating in an estuary-wide observing system launched in 2008.

To capture the natural variability and long-term trends in surface water quality, the four Reserve sites and five major tributaries to the sites will continue to be included in monthly nutrient and water quality monitoring, as they have since 1991. A fifth site, the Norrie Point and its adjacent tributary (the Indian Kill), were added in July, 2008 to the monthly sampling program.

SWMP generates both water quality and weather data at the Tivoli Bays at a higher resolution than the monthly monitoring. Under SWMP, we record parameters continually at 15-minute intervals at two paired locations: Tivoli North Bay and its tributary the Stony Creek, and Tivoli South Bay and its tributary the Saw Kill. At these sites we track the variability of all surface waters entering and leaving the tidal marsh system, and generate information that helps us interpret the trends we have observed in the long-term Reserve data record.



Reserve research staff monitoring water quality. Photo credit: Chris Bowser.

To further characterize weather and water quality conditions at the Reserve, two additional high resolution weather and water quality monitoring sites were established at Norrie Point and Piermont Pier in 2008. The Norrie Point site, located at the Reserve's headquarters, is operated by Reserve staff. The Piermont Pier site, located at the northern boundary of the Piermont Marsh

reserve site, is operated by Columbia University's Lamont Doherty Earth Observatory. The three high resolution sites are part of the Hudson River Environmental Conditions Observing System (HRECOS), a collaborative partnership among several public and private entities to characterize conditions along the main stem of the Hudson River Estuary. These data are made available to the public through the Hudson River Environmental Conditions Observing System website (http://www.hrecos.org).

Wetland Vegetation Monitoring at Reserve Sites - The Reserve will continue to monitor tidal and sub-tidal wetland plant communities at each Reserve site to identify trends in plant community coverage, including the spread of invasive plant species (i.e., common reed, purple loose-strife, and Eurasian water chestnut). Aerial photography acquired in 2005 is being analyzed and used to update the plant community inventory of the Reserve, and used to direct research on and management of tidal wetlands and their invasive species. In addition, if CICEET-funded research at Cornell University demonstrates the feasibility of doing so, we will use satellite imagery in place of aerial photography in future remote sensing efforts. Funding will be sought to collect new data in 2010.

Submerged Aquatic Vegetation (SAV) Monitoring in the Estuary —Air photos acquired in 2007 are being analyzed and used to update the inventory of SAV and assess change in this vital community. If federal or state funding permits, the Reserve will expand the SWMP Phase II biological monitoring component to characterize short-term habitat variability in SAV, especially invertebrate community dynamics and plant biomass in native beds (e.g., those dominated by Vallisneria americana). In partnership with the Cary Institute of Ecosystem Studies, the Hudson River Estuary Program and New York Sea Grant, the Reserve will help implement an SAV volunteer field-monitoring program carried out by kayakers.

Fish Population Monitoring at the Tivoli Bays - The Reserve will continue a program at the Tivoli Bays to monitor populations, assess the inter-annual variability and document long-term trends in resident and anadromous fish populations at the freshwater tidal marshes at the Tivoli Bays. This program was begun in 2001 in partnership with Bard College at Simon's Rock.

Crab and Other Invertebrate Monitoring – The Hudson River Estuary is experiencing multiple invasions of invertebrate species, including Chinese mitten crab, Asian clam, and quagga mussel. Chinese mitten crabs (Eriocheir sinensis), a highly invasive species in freshwater systems, were first observed in the Reserve in June, 2008. Reserve staff and others will plan and implement a monitoring program to track the presence of various life stages at Reserve sites and their ecological impacts. Asian clam (Corbicula fluminea) and quagga mussel (Dreissena rostriformis bugensis) were discovered in the freshwater tidal Hudson in 2008, and are expected to compete with native and introduced bivalves. Reserve staff, working with other scientists, will be looking for these species at Reserve sites and documenting their impacts. This work will be closely coordinated with the New York State Invasive Species Office and with regional Partnerships for Regional Invasive Species Management.

Breeding Bird Monitoring at Reserve Sites – In 2004 and 2005, the Reserve oversaw a study that assessed change over an 18-year period in breeding bird communities at four Hudson River tidal marshes, documenting a dramatic decline at one site coincident with expansion of an inva-

sive variant of *Phragmites australis*. The Reserve will seek to monitor change in marsh breeding bird populations at the Iona Island, Tivoli Bays, and Stockport Flats sites in 2010, building on 1987 and 2005 surveys, as resources permit.

Hudson River Estuary Historical Artifacts -- An unanticipated by-product of the benthic mapping project has been the discovery of hundreds of underwater archaeological sites, including shipwrecks. University, state and federal agency partners are collaborating to investigate some of these sites with higher resolution sonars and diving. A pilot study underscored the difficulty of investigating these wrecks in turbid water with extremely poor visibility and 5-knot currents. This information will be used to plan the preservation and interpretation of this rich legacy.

Strategies for Increasing Knowledge of Human Impacts on Habitats (Objective 4)

The Hudson River estuary has a long history of environmental perturbation including shoreline modifications, dredging, filling, and pollution (i.e., organic and inorganic pollutant, nutrients, sediments, heavy metals, and Polycyclic Aromatic Hydrocarbons (PAHs). Since it was settled by Europeans almost 400 years ago, little of the Hudson ecosystem remains unaffected. The degree of human influence on the aquatic habitats of the Hudson must be understood to help us make future decisions on managing the existing resources and restoring what has been lost or altered.

Watershed Impacts on Hudson River Habitats – The Reserve will seek to increase understanding of watershed impacts on Hudson River habitats by identifying watershed sources of point and non-point surface water pollutants and changes in land use patterns. This will be accomplished through collaborative research and monitoring efforts with other organizations such as USGS and other federal agencies, state agencies, county soil and water districts, and academic and research partners. The Reserve will continue to track the significant increase in chloride concentration in Hudson River tributaries.

Contaminant Effects on Hudson River Habitats – The Reserve will continue monitoring contaminant levels in the Reserve aquatic habitats and biota as resources and opportunities arise. Two Reserve sites are included in the National Mussel Watch, conducted by NOAA. We will also continue to collaborate with other programs (e.g., U.S. Geological Survey, the U.S. Fish and Wildlife Service, and the NYS DEC) to increase scientific understanding of trends and the impacts of contaminants on Hudson River habitats.

Impacts of Phragmites Control on Hudson River Habitats – The Reserve will increase understanding of the feasibility and effects of controlling invasive stands of *Phragmites australis*.

Restoration Science -- Reserve staff will promote consistent and effective strategies to determine feasibility, guide design and implement habitat restoration projects throughout the Hudson River estuary. The Reserve will continue to develop and incorporate research and monitoring efforts aimed at filling restoration science information gaps.

Impacts of Residential Developments – The Reserve will seek partners to study environmental impacts, including biological and water quality impacts, of recent and proposed developments on

the Hudson River Estuary.

Strategies for Advancing Social Science and Assessment (Objective 5)

The Reserve has, in recent years, begun to address the issue of resilient ecosystems, including the human dimensions of resilience, in its work. The Reserve hosted or participated in a series of workshops regarding human-ecosystem interactions, and staff members recognize the value, use, and necessity of incorporating socioeconomic findings into long-term planning and management of the Reserve, the watershed, and the coast.

The Reserve sites occupy an urban-rural gradient, and provide an important research opportunity for social scientists and others who wish to conduct research regarding climate change adaptation in rural and urban communities, as well as a host of other social ecological questions regarding natural resource planning and management in human-dominated ecosystems.

Social Network Analyses and Community Characterizations – The Reserve will seek to engage partners to conduct stakeholder inventory and analyses, generate databases for social network analysis, and undertake network analyses at multiple scales within the watershed. Initial community characterizations have been completed for Reserve sites and may be completed for other tributaries and their sub-watersheds. Key partners for this work are the NOAA Coastal Services Center and researchers at several institutions.

Social Science Research Needs – The Reserve will focus its social science research work on shoreline property owners and shoreline stakeholders, as part of the "Mitigating Shoreline Erosion along the Hudson River Estuary's Sheltered Coasts" project. Shoreline landowners will be characterized and research conducted to determine values, behaviors and motivations. Research on other shoreline stakeholders will be similarly conducted. The Reserve will also encourage research fellows to pursue social science studies that support Reserve other priority issues.

Building Capacity -- The Reserve, through its Training Program and partners, will seek to develop a network of resource managers who have a greater understanding of the role of social science in ecosystem management and that can use these methods to address climate change, sea level rise and watershed links. An initial training was held in fall 2007, which covered an introduction to social science, community characterization and community based social marketing. Future workshops or roundtables would delve more deeply into these topics, such as data sources and methods for community characterization and the human ecosystem framework. This increased understanding of the value of social science methods and results will create a demand for research.

Workshops may be convened to assess the state of ecosystem management-oriented social science work, identify gaps, and develop an agenda for future work.

Strategies for Ensuring Scientific Information Synthesis, Access, and Dissemination (Objective 6)

The Reserve seeks to convey relevant scientific information in a timely way to decision-makers,

and to maintain its capacity as a reliable resource for current scientific knowledge on Hudson River estuarine aquatic habitat issues. This involves synthesizing much of the work described above. It also entails maintaining contacts with and knowledge of the needs of a range of target audiences, including research scientists, the coastal management community, aquatic resource users, municipal officials, and politicians.

Hudson River NERR Site Profile - The Reserve's Site Profile describes the state of scientific knowledge about the Reserve's long-term research sites as of 2005. This report is available to scientists, Reserve site managers, educators and other interested parties.

Estuary Mapper – The most complete and accessible library of benthic mapping data resides at the New York State Geographic Information System Clearinghouse. To access this, go to http://www.nysgis.state.ny.us/ and select "New NYSDEC Data". Benthic Mapper (http://benthic.info) also provides on-line access to a subset of the Hudson River bottom mapping information. In partnership with the Hudson River Estuary Program, the NYSDEC Division of Information Services, and mapping project partners, Benthic Mapper will be expanded to include all benthic mapping information that may be released, tidal wetlands and submerged aquatic vegetation coverages, and shoreline data as the new on-line "Estuary Mapper". When it is completed, the public will be able to create maps of sections of the estuary that are of interest. In addition, the Reserve will seek to expand its website to enable professionals and the public to access all Reserve program data and products.

New York Ocean and Great Lakes Atlas – The Reserve will continue to work with the New York Ocean and Great Lakes Ecosystem Conservation Council staff to include spatial data on Hudson River habitats to increase public access to these data.

Publications List - The Reserve will make the Reserve's research publications list and selected publications more accessible to the scientific community by increasing on-line access.

System-Wide Monitoring Data -- Reserve research staff will submit data and metadata gathered under the NERRS System-Wide Monitoring Program in a timely way. The national SWMP data and related information are available to the public through the Central Data Management Office's website (http://cdmo.baruch.sc.edu). High resolution (15 minute) weather and water quality data are also transmitted in real time to the NOAA Geostationary Satellite Server (GOES) satellite from stations at Tivoli Bays and Norrie Point. These data are pooled into an observing network of 4 additional stations that represent a collaborative effort with partner institutions, and are made available to the public through the Hudson River Environmental Conditions Observing System website (http://www.hrecos.org).

Publication in Peer-Reviewed Literature – Reserve staff will continue to author, co-author and encourage collaborators to develop manuscripts for publication of significant research and monitoring findings and results. Projects likely to lead to publications include benthic mapping, SAV mapping and functional assessment, tributary trends in chloride transport, historical environmental conditions analysis, shoreline habitat function, and eel distribution and restoration.

Research Forums – The Reserve will continue to convene workshops to tackle cross-cutting questions that will result in syntheses of the state of knowledge on these questions, for example: Linking Hudson River Fish to Mapped Habitats.

Presentations at Regional and National Science Forums - Reserve staff will continue to present key research and monitoring findings at regional and national science conferences sponsored by nationally recognized science organizations including the Estuarine Research Federation, Northeast Natural History Society, Restore America's Estuaries, and the American Fisheries Society.

Strategies for Promoting Reserve Sites as Platforms to Conduct Estuarine Research (Objective 7)

The four sites of the Reserve are among only a few places on the Hudson River where both the necessary infrastructure and expertise exist to support both short- and long-term research focusing on priority coastal management issues. The following list identifies necessary elements of this support to ensure we continue to provide opportunities to a wide range of research scientists.

Infrastructure for Research – The Reserve will maintain facilities, equipment, tools, a reference library, databases, and other resources necessary to facilitate research and monitoring. The Reserve has completed a state-of-the-art 1,000 sq. ft. lab facility at Norrie Point, with space for estuarine scientists to conduct research. In addition, the Reserve maintains access to the Bard College Field Station for work related to the Tivoli Bays.

Long-term Monitoring of Habitats, Water and Weather – The Reserve will continue to collect long-term environmental and water quality data to provide the long-term context for short-term hypothesis-driven research.

Research Coordination and Management – Research staff will coordinate and manage research projects at the Reserve sites in order to streamline scientific efforts and avoid research site conflicts and disturbances.

Research Promotion – Reserve staff will promote use of the Reserve by researchers representing public and private research entities for research projects consistent with local and national research priorities and the protection of estuarine resources. The Reserve will facilitate research by providing laboratory space for visiting scientists at the Norrie Point Environmental Center, boat access to reserve sites, and data access though both the Centralized Data Management Office and the Hudson River Environmental Conditions Observing System. Reserve staff will increase awareness of scientific opportunities and research resources through participation in scientific and other meetings, networking through the fellowship programs, publications, and outreach to scientists and their institutions.

Fellowships – Three graduate and undergraduate fellowship programs have contributed greatly to the wealth of research being conducted at the Reserve. These are the NOAA Graduate Research Fellowship Program, the Tibor T. Polgar Fellowship Program, and the New York Sea Grant / Hudson River NERR Cooperative Fellowship Program.

Since its inception, the NOAA Graduate Research Fellowship Program has supported graduate

students in research on national priority topics or relevant to regional ecosystem management.

The Polgar Fellowship Program was established in 1985 and is a cooperative program between the Reserve and the Hudson River Foundation. Eight undergraduate and graduate students have been supported each year to conduct original research in the Hudson River estuary. In 2009, the 25th anniversary of the Polgar Fellowship Program, 200 research projects will have been supported.

The New York Sea Grant / Hudson River National Estuarine Research Reserve Cooperative Fellowship program has been jointly funded to support one graduate student per year to conduct thesis research at Reserve sites.

Strategies for Promoting Coordination with Key Research Partners (Objective 8)

The Reserve will continue to maintain and expand partnerships that are integral to the success of the research and monitoring programs. These have been critical for directing our research focus, attracting research science and funding, implementing research and monitoring programs, and extending research and monitoring results to decision-makers and managers.

Hudson River Estuary Program -- Through its research and monitoring programs, the Reserve seeks to further the NYSDEC Hudson River Estuary Program's Hudson River Action Plan Goal 2, River and Shoreline Habitats: "Conserve, protect, and where possible, enhance critical river and shoreline habitats to assure that the life cycles of key species are supported for human enjoyment and to sustain a healthy ecosystem." Estuary Program financial support and project collaboration has enabled substantial work on the identification, mapping, change analysis, and functional assessment of key aquatic habitat types, such as submerged aquatic vegetation, tidal wetlands, shoreline, and river bottom.

Other Agency Partners – Several other NYSDEC staff and NYS agency partners play an important role in planning, stimulating, funding, conducting or overseeing research and monitoring at the Reserve, for instance marsh breeding bird studies (NYSDEC, PIPC), invasive species studies (OPRHP, PIPC), sediment contaminant sampling (NYSDEC). Scientific staff and interns at the PIPC Trailside Museum and Zoo have been active in conducting biodiversity-related research at Iona Island.

Cary Institute of Ecosystem Studies - Cary Institute of Ecosystem Studies staff have advised and supported Reserve research and monitoring programs for over two decades, serving in leadership roles on the Reserve's research advisory committee, providing access to the analytical laboratory's services and equipment for water monitoring, undertaking independent work, and collaborating on specific projects, such as monitoring of submerged aquatic vegetation and functional assessment of shoreline habitats. The Rachel L. Carson Analytical Facility of the Cary Institute processes all nutrient samples for the Reserve's System Wide Monitoring Program. Cary Institute also hosts the Polgar Fellowship Program's final presentations once a year.

Hudson River Foundation – The Hudson River Foundation has served a vital role in the Reserve's research program as co-sponsor and underwriter of the Polgar Fellowship Program,

which has supported a remarkably wide-ranging body of Hudson River research, much of it at Reserve sites. Many of these projects were continued as masters or PhD theses, or stimulated separately funded research programs.

The Nature Conservancy – The Reserve has partnered with the Nature Conservancy on valuable work on future scenario development and sea level rise adaptation planning. The project *Rising Waters* is a collaborative planning effort led by the Nature Conservancy that is designed to highlight all the interests that will be affected by climate change and find solutions that will protect both people and the environment, using a scenario-building methodology. The Nature Conservancy is also collaborating with the Reserve on the shoreline erosion project, described above.

New York Sea Grant Program – New York Sea Grant (NYSG) has also been an important partner as co-sponsor and underwriting partner of the New York Sea Grant / Hudson River National Estuarine Research Reserve graduate fellowship program. NYSG's research agenda has informed development of the Reserve's research agenda, and NYSG has supported other projects in the Hudson that have contributed to knowledge of Reserve sites.

Other Research Partners -- The Reserve staff has also collaborated with scientists from a host of other research institutions doing work in the Hudson River Estuary. These are too numerous to name in entirety, but include: Bard College Center for Environmental Policy; Columbia University's Lamont-Doherty Earth Observatory and other divisions; Cornell University's Center for the Environment, Institute for Resource Information Systems, and Department of Natural Resources; Hudsonia, Ltd.; Marist College; Queens College; Rensselaer Polytechnic Institute; Rutgers University; State University of New York (SUNY) College of Environmental Science and Forestry; SUNY New Paltz; SUNY Stony Brook Marine Sciences Research Center; Stevens Institute of Technology; University of Illinois; University of New Brunswick's Environment and Sustainable Development Research Centre; and Yale School of Forestry and Environmental Studies, New Haven, CT.

Strategies for Integrating Research with Other Hudson River Reserve Programs (Objective 9)

Collaboration and Integration with Environmental Education – Reserve research staff will work closely with the Reserve education staff to ensure the latest scientific information is available to them in formats appropriate for multiple audiences. The Reserve will also ensure that in all research projects managed by Reserve staff, educators will be represented on the project teams. Reserve education staff and other partners such as New York Sea Grant Extension and Cornell Cooperative Extension, and the Hudson River Estuary Program will represent these interests.

Collaboration and Integration with Coastal (Estuary) Training Program - Reserve research staff will also work closely with the Reserve training staff to ensure the latest scientific information is available for decision maker training activities. The Reserve will also ensure that in all research projects managed by Reserve staff, training interests will be represented on the project teams.

Collaboration and Integration with Stewardship Program – Reserve research staff will work

closely with stewardship staff to ensure current scientific understanding is applied to invasive species management, such as monitoring the results of the removal of the common reed, *Phragmites australis* at Tivoli North Bay. Research staff will also collaborate on resource protection projects, such as managing human impacts on trails by monitoring the spread of terrestrial invasive species.

V. EDUCATION AND INTERPRETATION PLAN:

Increasing estuarine and climate literacy to promote active stewardship and environmentally sustainable behaviors and decisions

Background

The Hudson River Valley is the acknowledged birthplace of environmental awareness and public advocacy in the United States and supports a rich community of public and private organizations devoted to protecting the Hudson River Estuary. In keeping with this legacy, the Hudson River Research Reserve seeks to meet the critical challenges facing the Hudson's tidal habitats, including global climate change, as well as invasive species and development. The Reserve's education program will capitalize on its network of four field sites, a new waterfront headquarters at the Norrie Point Environmental Center, the program's ready access to emerging estuarine science, and the supply of excellent collaborators who share this mission. The education program strives to encourage environmental literacy in students and the public at large by providing opportunities for direct experience with the Hudson River Estuary. In an era of decreased human connection with the natural world, the education program chooses to provide high quality, indepth programming rather than high quantity, large-scale events.

The Reserve's goal is to increase estuarine and climate literacy in order to promote active stewardship and environmentally sustainable behaviors and decisions. While realizing that behavior change is a slow and incremental process, the Reserve encourages self-awareness about sustainable behavior choices as part of our routine program evaluations. To this end, the Reserve will continue to use evaluation tools and data to refine our programs and more tightly couple our programming with the desired outcomes.

Introduction to Reserve System Education Program

The National Estuarine Research Reserve System (NERRS) provides a vehicle to increase understanding and awareness of estuarine systems and improve decision-making among key audiences to promote stewardship of the nation's coastal resources. Education and interpretation in the reserves incorporates a range of programs and methodologies that are systematically tailored to key audiences around priority coastal resource issues and incorporate science-based content. Reserve staff members work with local communities and regional groups to address coastal resource management issues, such as non-point source pollution, habitat restoration and invasive species. Through integrated research and education programs, the reserves help communities develop strategies to deal successfully with these coastal resource issues.

Formal and non-formal education and training programs in the NERRS target K-12 students, teachers, university and college students and faculty, as well as local community members and coastal decision-maker audiences such as environmental groups, professionals involved in coastal resource management, municipal and county zoning boards, planners, elected officials, landscapers, eco-tour operators and professional associations.

K-12 and professional development programs for teachers include the use of established coastal and estuarine science curricula aligned with state and national science education standards and

frequently involve both on-site and in-school follow-up activity. Reserve education activities are guided by national plans that identify goals, priorities, and implementation strategies for these programs. Education and training programs, interpretive exhibits and community outreach programs integrate elements of NERRS science, research and monitoring activities and ensure a systematic, multi-faceted, and locally focused approach to fostering stewardship.

Hudson River NERR Education Program

Education Objectives

Objective 1: The general public enjoys, understands and appreciates Hudson River Estuary habitats and realizes that personal choices affect water quality, estuarine ecosystem health and severity of future climate change.

Objective 2: Key community groups understand threats to the Hudson River Estuary's health (particularly the effects of climate change), acquire knowledge for more informed lifestyle choices and act as better estuary stewards.

Objective 3: K-12 students learn about the Hudson River Estuary and make connections between their actions and the health of the estuary and its habitats.

Objective 4: Post-secondary students increase their awareness of issues affecting the Hudson River Estuary ecosystem and learn about resources available, including current scientific research, to address these issues.

Objective 5: Teachers and non-classroom environmental educators routinely incorporate Hudson River issues, lessons, examples, and data into formal instruction for students at all levels.

Objective 6: Reserve education programs are coordinated with those of key education partners.

Objective 7: Reserve education programs are coordinated with and supportive of other Reserve programs.

Strategies for General Public Education (Objective 1)

Programs and products for the general public will increase awareness of estuarine habitats in the Hudson and highlight the Reserve's core research topics such as water quality monitoring, tidal wetlands and submerged aquatic vegetation, river bottom communities, invasive species, habitat restoration, and climate change impacts. The following types of programs will be offered:

Public Canoe Programs -- Guided canoe trips will be offered at three or more Hudson River tidal wetlands to provide a memorable introduction to these Hudson River habitats. In addition, canoe trips will be scheduled for organized groups, such as summer campers, scouts, senior citizens and other audiences, as resources permit

Norrie Point Education Programs -- Monthly weekend public programs will be offered at Norrie Point, including an annual science fair for National Estuaries Day. Periodic evening lectures will be offered to enhance public knowledge of Hudson River history and current scientific research.

Norrie Point Interpretive Exhibits -- Existing indoor exhibits will remain accessible during regular office and meeting hours. Outdoor exhibits are planned to allow full-time public access to interpretive information. As future staffing allows, we will explore the value of expanding public weekend hours at Norrie Point Environmental Center during the summer months.



Interpretive exhibits at the Norrie Point Environmental Center. Photo credit: Chris Bowser.

Tivoli Bays Visitor Center Interpretive Exhibits and Education Programs -- The Tivoli Bays Visitor Center will be staffed for regular programs such as: monthly Tivoli Bays Talks and Family Saturdays, weekly seasonal Live Wednesdays and the Tivoli Summer Recreation Program. Service to the community is enhanced through close coordination with the Village of Tivoli and the Tivoli Free Library. The Reserve will strive to maintain the visitor center as a viable community center and, as resources permit, expand the audiences served.

Interpretive Panels and Kiosks at Reserve Sites -- Coordinated signage is critical to stressing a common identity for the four Reserve sites, stretched out over 100 miles and managed by a variety of state and interstate agencies. Efforts continue to develop a uniform 'look' to each kiosk

and add additional site-specific interpretation, particularly at Norrie Point.

Interpretive Materials – Public demand continues for select printed information including program calendars, site maps, and science bulletins and the Reserve will continue to produce these for distribution at Reserve centers and events. However, recognizing that demand is shifting to web-based information and in an effort to conserve resources, the Reserve is putting less emphasis on printed materials.

Web Sites – The Reserve maintains an on-line presence via both NYSDEC and NERRS web sites. The NYSDEC Reserve page (http://www.dec.ny.gov/lands/4915.html) provides a basic introduction to the Reserve's four sites, and detailed information about education and research programs. The NERRS web page (http://www.nerrs.noaa.gov/HudsonRiver) includes information about the Reserve's four sites, programs, and opportunities. Reserve will seek to expand and update content on both web sites.

Regional Festivals and Events -- The Hudson River Estuary is home to a number of regional festivals and events sponsored by government agencies and private environmental organizations. Prime examples are: "A Day in the Life of the Hudson River Estuary", the Great Hudson River Paddle, the Hudson River Valley Ramble, and National Estuaries Day. The Reserve will participate in a reduced number of events as staffing allows. Particular attention will be paid to the Hudson-Fulton-Champlain Quadricentennial in 2009 because it is the largest regional event of this decade.

Strategies for Community Education (Objective 2)

Climate change poses one of the largest threats to the health and viability of the Hudson River Estuary, with predictions of more severe episodes of flooding and drought, loss of shallow water habitat due to sea level rise, and decrease in biodiversity. Community education will focus on climate change mitigation and adaptation efforts, using the following strategies:

Collaboration with Key Partners -- The Reserve will coordinate closely with the Hudson River Estuary Program and the DEC Climate Change Office to identify core concepts necessary for public understanding of climate change in the Hudson Valley, and will coordinate climate change outreach to audiences pivotal to effective community response.

Norrie Point Energy Conservation Model – The Norrie Point Environmental Center was one of the first significant projects of Franklin Delano Roosevelt's Civilian Conservation Corps program in the 1930s. The Reserve plans to continue this legacy of innovation by collaborating with NYS DEC and the NYS Office of Parks, Restoration and Historic Preservation to model significant, effective ways to conserve energy while maintaining a historic structure.

This emphasis on responsible use of energy and resources will also be modeled in conferences and workshops held at Norrie Point Environmental Center for many constituencies.

Waterfront Community Education – The Reserve will target waterfront communities with information about river habitats and shoreline management options in order to promote protection

of river habitats and community adaptation to sea-level rise and other climate change impacts.

Strategies for K-12th Grade Education (Objective 3)

Place-based education has been shown to be effective in providing a meaningful context for student learning. Today's students, both traditional and home-schooled, will need to understand basic connections between human and natural systems in order to navigate environmental and economic challenges. The Reserve will provide direct student access to the Hudson River Estuary and relevant estuary data in the following ways:

Emphasis on Middle/High School Program Development: The Reserve will use market analyses and needs assessments of Hudson River based middle/high school programs to identify gaps in available services. In particular, the Reserve will coordinate program development with the DEC Hudson River Estuary Program (currently creating interdisciplinary, standards-based K-12 Hudson River lesson plans), the Cary Institute of Ecosystem Studies (currently creating a webbased, high school curriculum called The Changing Hudson), and local school district administrators and teachers. The Reserve will not focus on elementary education as this audience is already well-served by other Hudson River education providers and is less appropriate for research-based programming.

Education programs will routinely reference the wide array of Hudson River Estuary research projects undertaken within the Hudson River Research Reserve and estuary-wide. Specific lessons will develop case studies of recent and current Hudson River Estuary challenges which will utilize water quality and weather monitoring data generated by the NERRS System Wide Monitoring Program (SWMP), the broader partnership of the Hudson River Environmental Conditions Observing System (HRECOS), and data generated by other Hudson River Estuary organizations such as the Beacon Institute and the Beczak Environmental Center.

Student Science -- The Reserve will collaborate with the DEC Hudson River Estuary Program to create meaningful student science opportunities. Reserve educators help coordinate the estuary-wide monitoring event, "A Day in the Life of the Hudson River Estuary", and coordinate high school research on migratory fish in Hudson River tributaries.

The Citizen-Science Eel Project gives students and community members the chance to become scientists by tracking the migration of juvenile American eels each spring. Tiny "glass eels" are caught in nets, counted, weighed, and released, plus other environmental factors like temperature and tides are measured. The project's methods are based on current scientific research, and the American eel is of particular interest because of noted declines all along the east coast.

A short video of the project is available at DEC-TV: http://www.dec.ny.gov/dectv/dectv76.html

Site-based Programs at Norrie Point Environmental Center -- Norrie Point combines outstanding access to shallow water habitats of the Hudson River Estuary with excellent educational facilities. Spring and fall site visits for middle and high school students stress a hands-on look at the physical, chemical and biological parameters in the estuary.



I Fish NY program at the Norrie Point Environmental Center. Photo credit: Chris Bowser.

Distance Learning Opportunities -- The Reserve recognizes that constraints of time and budget increasingly limit student access to educational field trips. The Reserve is exploring different options for bringing science and the estuary into the classroom. The Reserve will expand on pilot efforts to videoconference with local classrooms. This will position the Reserve to join a growing videoconferencing network among school districts and Hudson Valley education facilities, such as Beczak Environmental Center in the lower estuary and Esopus Meadows Environmental Center in the upper estuary.

Use of Hudson River Monitoring Data in Education – The Reserve will continue its efforts to translate and produce new educational resources that integrate monitoring and research results. The Reserve developed SWaMPing the Classroom, web-based access to System Wide Monitoring Program (SWMP) data for middle school students which is set in a watershed context to allow students to connect land use with water quality. As new data acquisition projects arise, the Reserve will continue to develop new applications of these data, for instance from the Hudson River Environmental Conditions Observing System (HR ECOS). As opportunities arise, data will be highlighted in exhibits, lesson plans, and distance learning modules.

<u>Strategies for Post-secondary Education</u> (Objective 4)

The Environmental Consortium of Hudson Valley Colleges and Universities serves to focus attention on the Hudson River Estuary as a study area. The Reserve will continue to serve post-

secondary audiences, with increased capacity resulting from access to Norrie Point Environmental Center. In particular, the Reserve will enhance collaborations with Dutchess County Community College and Marist College, which have resumed use of Norrie Point for Hudson River studies.

Field Opportunities -- Reserve staff will provide field trips into tidal habitats at Reserve sites for institutions hosting Hudson River courses.

Lecture Opportunities -- Reserve research staff will provide post-secondary students with access to up-to-date scientific data and emerging scientific issues through presentations at scientific symposia and college classes.

Student Research Opportunities -- The Reserve will provide several research fellowship opportunities to post-secondary students (see Research chapter). These opportunities will be enhanced by the addition of Norrie Point Environmental Center as a platform for student research and study.

Strategies for Professional Development of Educators (Objective 5)

Within the context of teaching to state and national education standards, Reserve education staff will encourage a sense of place among teachers by providing local data and connection with the Hudson River Estuary. This goal will be accomplished through the following means:

Field-based Experiences for Teachers -- The Reserve has been an integral partner in various Hudson River summer teacher institutes, due to its access to the full range of tidal habitats on the estuary and a fleet of canoes to allow access to those habitats. The Reserve will continue to partner with organizations such as Hudson River Sloop Clearwater, Inc., NYS Sea Grant, NYS Department of Environmental Conservation, the National Park Service Teaching the Hudson Valley, and others.

Partnerships in Hudson River Professional Teacher Development -- The Reserve will collaborate with partners such as Cornell University and NYS Sea Grant and NYS Department of Environmental Conservation to deliver professional development opportunities for teachers, such as workshops on Hudson River Submerged Aquatic Vegetation. In addition, we anticipate that the wet classroom and conference rooms at Norrie Point will be valuable training platforms for other Hudson River programs, such as the Hudson River Educator Workshops offered by the Hudson River Estuary Program.

Teachers on the Estuary -- Our improved facilities at Norrie Point Environmental Center enable the Reserve to participate more fully in the emerging program requirements of NERRS Teachers on the Estuary (TOTE) program.



Teachers learning to collect core samples at the Norrie Point Environmental Center. Photo credit: Brittany Burgio.

Strategies for Promoting Coordination with Key Education Partners (Objective 6)

Reserve education programs are coordinated with those of key education partners, including local school districts and state and county agencies, and a rich community of environmental organizations devoted to protecting the Hudson River through research, education and advocacy. The Reserve has developed its education program in collaboration and coordination with several key players in Hudson River education, including:

Hudson River Estuary Program -- The Reserve enjoys a very close relationship with the NYSDEC Hudson River Estuary Program. Through its education programs, the Reserve seeks to further the Estuary Program's Hudson River Action Plan Goal 8: "Promote public understanding of the Hudson River, including the life it supports and its role in the global ecosystem, and ensure that the public understand the challenges the Hudson River faces and how they can be met."

The Reserve contributes to Action Plan Goal 8 in the following ways. The Reserve coordinates closely its K-12 education program development with the Hudson River Estuary Program to avoid duplication of effort and enhance the level of service available to schools in the region. The Reserve education coordinator participates in the Estuary Program's education advisory committee, which meets 2-3 times per year. The Reserve education coordinator also participates in the review of education grant applications submitted to the Estuary Program on an annual basis. Reserve staff members frequently attend Estuary Program staff meetings, and co-sponsor

programs. Reserve staff members are active participants and organizers of the Estuary Program's "Day in the Life of the Hudson River Estuary".

DEC Environmental Education Facilities -- The Reserve collaborates with the two DEC education centers in the Hudson River Valley: the Five Rivers Environmental Education Center and the Stony Kill Farm Environmental Education Center, providing field experiences and ecological information on Hudson River habitats for teachers via professional development programs. Most recently, the Reserve has joined a work group of DEC educators to advance educational efforts on climate change.

Other Hudson River Education Programs -- In the last decade, the Reserve has collaborated with the following educational and/or scientific organizations in the Hudson River Estuary, either providing training for staff members, serving as a resource for program development or coordinating joint program efforts: Columbia University's Lamont Doherty Earth Observatory, Hudson River Sloop Clearwater, New York Sea Grant, Scenic Hudson, Dutchess County Board of Cooperative Educational Services (BOCES), Ulster County BOCES, Cary Institute of Ecosystem Studies, Cornell University Center for the Environment, Bard College Center for Environmental Policy, National Audubon Society, Greene County Soil and Water Conservation District, Hudson River Maritime Museum, and others. The Reserve will continue to explore opportunities to support excellent environmental education in the Hudson River Estuary, for instance working with emerging partners such as the Beacon Institute for Rivers and Estuaries.

Strategies for Integrating Education with Other Hudson River Reserve Programs (Objective 7)

Among regional education partners in the Hudson Valley, the Reserve's education program is unique in its direct access to emerging estuarine research and stewardship programs that affect Hudson River tidal habitats. The Reserve education program integrates with other Reserve programs in a variety of ways. Educators routinely identify education topics by consulting with and engaging Reserve research and stewardship staff and partners. In addition, where possible, education programs are designed to generate data that may be useful to scientific, stewardship, and training programs. For example:

- Reserve educators routinely inform the public about current research and stewardship projects during guided canoe programs.
- Non-education staff members attend public canoe programs as 'expert guests' to allow better public understanding of science and the work of scientists.
- Scientists and stewards are invited to give public lectures to improve public understanding of their work and gain insight into their connection to the larger community.
- Glass eel surveys by high school students and community volunteers in four Hudson River Estuary tributaries help inform our stewardship efforts to evaluate the impacts of dam removal and the introduction of eel ladders. In addition, students gain an appreciation of and enthusiasm for the value of scientific study.
- Our formal education programs target middle/high school and post secondary students
 who are more receptive to and capable of understanding the Reserve's water quality and
 weather monitoring programs.

- Estuary Training Program efforts to encourage local control of invasive species such as Mile-a-Minute weed include visits to local schools.
- Collaboration with willing teachers on enhanced experiences for their students, such as glass eel surveys and videoconference sessions, are advancing the development of estuarine literacy among key role models in the education community.

VI. ESTUARY TRAINING PROGRAM:

Increasing informed decision-making to protect and enhance estuarine habitats

Background

The Hudson River Valley embraces diverse ecosystems that support extraordinary biodiversity and ecosystem richness. A collection of public agencies, private organizations, communities, and individuals promote the health of the Hudson River Estuary, and the choices made by a wide range of decision-makers within and beyond the estuary influence it profoundly. The Hudson River Estuary Training Program seeks to enhance the scientific knowledge, technical capacity, and skills of professionals involved in making decisions that affect the habitats, shore lands, water quality and other natural resources of the Hudson River Estuary.

Introduction to Reserve System Coastal Training Program

The NERRS Coastal Training Program (CTP) provides up-to-date scientific information and skill-building opportunities to coastal decision-makers who are responsible for making decisions that affect coastal resources. Through this program, National Estuarine Research Reserves can ensure that coastal decision-makers have the knowledge and tools they need to address critical resource management issues of concern to local communities.

Coastal Training Programs offered by reserves relate to coastal habitat conservation and restoration, biodiversity, water quality and sustainable resource management and integrate reserve-based research, monitoring and stewardship activities. Programs target a range of audiences, such as land-use planners, elected officials, regulators, land developers, community groups, environmental non-profits, business and applied scientific groups. These training programs provide opportunities for professionals to network across disciplines, and develop new collaborative relationships to solve complex environmental problems. Additionally, the CTP provides a critical feedback loop to ensure that professional audiences inform local and regional science and research agendas.

Programs are developed in a variety of formats ranging from seminars, hands-on skill training, participatory workshops, lectures, and technology demonstrations. Participants benefit from opportunities to share experiences and network in a multidisciplinary setting, often with a reserve-based field activity.

Partnerships are important to the success of the program. Reserves work closely with State Coastal Programs, Sea Grant College extension and education staff, and a host of local partners in determining key coastal resource issues to address, as well as the identification of target audiences. Partnerships with local agencies and organizations are critical in the exchange and sharing of expertise and resources to deliver relevant and accessible training programs that meet the needs of specific groups.

Hudson River NERR Estuary (Coastal) Training Program

The Hudson River Estuary Training Program (ETP) was created in 2002, and involves collaboration among the Reserve's training, education, stewardship, research, and monitoring staff. It is guided by a steering committee and supported by many partners to create and offer its programs. The goal of the ETP is to enhance informed decision-making on priority estuarine issues by providing training and access to scientific and technical information to audiences that influence the management of estuary resources. Estuary training program priorities closely parallel the habitat protection and management priorities of the Reserve and the NYSDEC Hudson River Estuary Program. ETP priorities include: promoting adaptation to climate change, protecting and restoring Hudson River aquatic and shoreline habitats, protecting biodiversity, and reducing watershed impacts on Hudson River habitats. The ETP maintains flexibility to address newly emerging issues or unexpected changes in priorities when appropriate.

Providing training and access to scientific and technical information includes not just the biogeo-physical sciences but also the social sciences, so that decision makers understand the human side of estuarine issues. The Reserve has, in recent years, begun to address the issue of resilient ecosystems, including the human dimensions of resilience, in its work. Staff recognizes the value, use, and necessity of incorporating socioeconomic findings into long-term planning and management of the Reserve, the coast, and the watershed.

Besides scientific content training, decision makers need the process and technical skills to help them do their jobs, in areas such as project design and evaluation, ecosystem based management, meeting facilitation, conflict management and geo-spatial skills. These needs will be identified by both informal and formal needs assessments. The ETP works with its partners, including NOAA CSC to provide all its training activities.

Training Objectives

Objective 1: Decision-makers have an increased awareness of climate change impacts and increasingly plan for adaptation.

Objective 2: Decision makers include science-based information about protection and restoration of Hudson River habitats in planning and management documents, regulatory decision-making, and project implementation.

Objective 3: Decision-makers have an increased knowledge and capacity to protect upland and aquatic biodiversity.

Objective 4: Estuary Training Program events and activities address the needs of key audiences and result in positive outcomes.

Objective 5: Reserve training programs are coordinated with those of key outreach and training partners.

Objective 6: Reserve training programs are coordinated with and supportive of other Reserve programs.

<u>Strategies for Promoting Awareness of Climate Change Impacts and Adaptation Planning</u> (Objective 1)

In the last few years, the region has seen a growing public recognition of climate change threats and the urgency of need for effective planning, mitigation, and adaptation. Climate change poses one of the largest threats to the health and viability of the Hudson River Estuary, with predictions of more severe episodes of flooding and drought, loss of shallow water habitat due to sea level rise, and decrease in biodiversity. The Training Program staff will continue to work with community of organizations who are seeking to raise climate literacy and to engage organizations and individuals to take action for adaptation.

There is a need for technical information dissemination, process and content training, audience needs assessments, coordination with other providers, forums on topics to advance scientific consensus (for instance in how to model projected sea levels and storm surges). Audiences for this work include watershed coordinators, municipal officials, natural resources managers, shoreline stakeholders, planners and engineers.

Shoreline Erosion Mitigation Project – The Reserve has undertaken a significant climate change adaptation project, entitled: "Mitigating Shoreline Erosion along the Hudson River Estuary's Sheltered Coasts". The ETP will work on tasks described under the project's Goal 2, "Transfer new knowledge and tools to relevant stakeholders." The Reserve will assess the needs of shoreline property owners and other stakeholders, develop communication and training programs to enhance awareness of shoreline and sea level issues, and communicate through workshops, the results of the joint fact-finding process to refine the shoreline erosion mitigation research agenda to shoreline stakeholders, constituencies, and policy-makers. Shoreline stakeholders include experts, consultants, regulators, property owners and managers, planners, municipal officials and the general public.

Hudson Valley Climate Partnership – The Reserve participates in a coordinated group of state agencies, nonprofits and local government leaders committed to climate change awareness, adaptation and mitigation. Training staff will collaborate with the partnership in providing relevant training. All Reserve staff members have roles in addressing some aspect of climate change awareness and response. The manager and training staff participate in training about climate change and climate adaptation for decision-makers and in the Rising Waters scenario planning project of The Nature Conservancy. The Reserve manager chairs the climate research partnership and serves on the New York State Sea Level Rise Task Force. The Reserve co-sponsors meetings and workshops on these initiatives.

NERRS Climate Change Strategy -- Training staff will participate in nationwide NERRS initiatives on climate change, including promoting and delivering training to decision makers and assessing the knowledge and resource gaps of decision-maker audiences.

<u>Strategies for Promoting River and Shoreline Habitat Protection</u> (Objective 2)

Protection of Hudson River habitats is accomplished through a broad array of programs and entities. The individuals and organizations that make decisions that affect habitats require science-based information and products in order to develop and implement land management, waterfront revitalization, habitat restoration, and watershed plans; ecosystem management frameworks; climate change adaptation and mitigation measures; and best management practices.

The Estuary Training Program is included in the NYSDEC Hudson River Action Agenda, under Goal 2, River and Shoreline Habitats. Under this goal, ETP has the task of providing training to 1000 decision makers by 2009 and 3000 by 2015, in collaboration with other NYSDEC outreach staff.

River Habitat Training -- Reserve staff conduct workshops every 2-3 years for federal, state, and local regulators and resource managers on Hudson River habitats. In these workshops, Reserve staff trainers provide the latest scientific information about the location, ecological functions, and status of Hudson River tidal wetlands, submerged aquatic vegetation, river bottom, and shorelines. Workshop presenters discuss protection strategies, and encourage participants to apply this information to regulatory and management decisions.

Shoreline Erosion Mitigation Project – As described above, the Reserve has undertaken a substantial project, entitled: "Mitigating Shoreline Erosion along the Hudson River Estuary's Sheltered Coasts". Implementation of this project is also a significant strategy for promoting river and shoreline habitat protection. The Reserve will continue to evaluate non-structural alternatives for shoreline stabilization and provide outreach and education to communities on their benefits.

River and Shoreline Habitat Restoration – Reserve scientists are involved in feasibility studies for restoration of river habitats (such as natural shoreline and marshes), resources (such as oysters) and access to habitats for migratory fish (including American eel) by tributary barrier mitigation. As these feasibility studies are completed, trainers will establish workshops targeting restoration practitioners and resource managers to disseminate the results. Stewardship staff and partners will pursue funding to construct restoration demonstration sites to illustrate designs, construction techniques, and methods for monitoring ecological function. These sites will be used in training programs for shoreline stakeholders, consultants, regulators, watershed coordinators, and land and resource managers.

Access to Information and Data about Hudson River Estuary Habitats – The Reserve and many other entities in the Hudson Estuary have geographic databases of Hudson River habitats and information on Hudson River habitat inventories, ecosystem values of habitats, and habitat trends.

Strategies for Increasing Protection of Upland and Aquatic Biodiversity (Objective 3)

Managers of lands in the watershed of the Hudson Estuary, and especially those who manage lands along and near the estuary, have indicated their interest in the following training topics: invasive and native species management, habitat restoration, protecting biodiversity, sustainable

practices, natural resource inventory and stewardship, visitor use conflict resolution, land management planning, and communication and outreach. The Reserve's training programs will seek to protect biodiversity by increasing the capacity of land and natural resource managers to recognize and protect Hudson habitats and control invasive and nuisance species.

Land Manager Capacity Building -- The training program will continue to use formal and informal needs assessments to refine our understanding of the training needs of managers of lands on or near the Hudson River Estuary. Training programs will focus on both expanding their knowledge of resources and management issues, including ecosystem-based management, and enhancing organizational and process skills that will help them accomplish projects more effectively.

Visitor Use – Many Hudson Valley land managers have participated in the NOAA Coastal Services Center course, "*Managing Visitor Use*", when it was offered by the Reserve and partners. Visitor use impacts on the resources of both the Reserve and other lands continue to be an issue, and training on this topic will be offered periodically as needed.



Visitor Impact Assessment field training. Photo credit: Emilie Hauser

Invasive Species Partnerships -- Under the guidance of the New York State Invasive Species Council, formed in 2007, regional partnerships are being formed throughout the state to implement initiatives to protect native species and prevent the spread of invasive plants and animals. Reserve staff has been active in the establishment of the Lower Hudson and Capital District Partnerships for Regional Invasive Species Management (PRISM). The training program will partner with these PRISMs on training and outreach efforts.

Invasive Species Response – Land managers, a key audience of the Estuary Training Program, have a need for training and information on invasive species management. The training program supports the mile a minute vine project of the Hudson Valley, a collaboration of state agencies and non-profits dedicated to controlling the spread of this vine, which has invaded the lower Hudson estuary, including Iona Island. Resident Canada geese, though not technically an invasive species, affect visitor experiences and can affect biodiversity and water quality. Land managers benefit from an understanding of control strategies based on geese biology. Phragmites control on Reserve lands can serve as case studies for training programs. The training program will maintain flexibility to provide science based information and training on newly discovered invasive species, such as the Chinese mitten crab (*Eriocheir sinensis*), working in collaboration with the PRISMs.

Biodiversity Protection – The training program collaborates with the Hudson River Estuary Program outreach staff to provide training on biodiversity protection. Trainings on native plants and protection of small wetlands are planned.

Technical Assistance – The Training staff provides technical assistance to land managers on implementing invasive plant and nuisance wildlife management efforts and conducting outreach programs. Technical assistance includes answering inquires by telephone and email, participating in working groups, list serves and other forums, providing additional current information, research results and translated science and other support which helps training audiences carry out their work.

Strategies for Attaining Estuary Training Program Relevance and Excellence (Objective 4)

We seek to provide decision-makers with activities and forums which are targeted to their needs and help fulfill the goals and priorities of the Hudson River NERR. The ETP will provide well planned, timely, informative training activities which give participants a chance to learn from and network with peers and experts. As a result of the trainings, participants will apply the knowledge and skills they learn in the training activities to their work or volunteer activities and will recommend the Training Program to others.

Market Surveys – A formal training market analysis was performed in 2003. Reserve training staff will remain up-to-date on the training market by networking and literature review, in order to avoid duplication, fill training gaps and identify partners.

Needs Assessments – Audience needs assessments are essential to planning and developing training activities. The Reserve will conduct needs assessments to acquire necessary data on audience knowledge and experience levels, barriers and bridges to applying new techniques and

skills, duration and time of year for activities and other logistical information. Needs assessment data may be found in the literature or collected by Reserve staff or consultants. Audiences can be assessed formally through online surveys, telephone interviews, focus groups or facilitated workshops, or less formally through observation and networking and surveys attached to workshop evaluations.

Evaluation – Program evaluation provides feedback on successes and failures and informs adaptive management of the ETP. Performance data will be collected for training activities and technical assistance based on the NERRS CTP Performance Monitoring Manual. Periodically evaluations will be conducted by follow-up survey or interviews with participants and partners to measure the effectiveness of the training program; including how participants applied the knowledge and skills they learn in the training activities.

Advisory Committees – As required by the NERRS CTP implementation phase guidelines, the training program is advised by a steering committee. The steering committee is comprised of the Reserve Manager and staff from Hudson River Estuary Program, NYS Sea Grant, NYS Department of State Coastal Resources Division and Hudson River Valley Greenway. Members of the committee provide expertise in planning and evaluating training activities, promote the program, and provide guidance are target audiences and issues and topics. In addition, workshop committees are periodically created to advise ETP staff on specific training activities. Members help in the planning the agenda and activities, recommend or provide expert speakers, promote the event. They may provide venues and logistical assistance.

Professional Development of Training Staff -- Staff members are encouraged to enhance their professional development through training and attendance at professional meetings at the national and regional level and by reading relevant literature.

Strategies for Promoting Coordination with Key Training Partners (Objective 5)

The ETP will continue to partner with a variety of organizations that provide training content and instructors, training venues, connection to audiences and expertise in planning and designing training activities.

NYSDEC Hudson River Estuary Program -- The Reserve training staff provides training workshops to further the NYSDEC Hudson River Estuary Program's Hudson River Action Plan Goal 2, River and Shoreline Habitats: "Conserve, protect, and where possible, enhance critical river and shoreline habitats to assure that the life cycles of key species are supported for human enjoyment and to sustain a healthy ecosystem." Training staff members collaborate with Estuary Program outreach staff on training programs such as biodiversity, watershed protection and climate change. Reserve training staff also provide technical assistance on audience needs assessment and program evaluation. The Estuary Program sits on the ETP advisory committee.

Other Agency Partners - Several other NYSDEC staff and New York State (NYS) agency partners play or will play important roles in the evolution and implementation of the Estuary Training Program. Within NYSDEC, this includes the Division of Fish, Wildlife and Marine Resources; the Division of Lands and Forests; the Division of Water; and the New York State Cli-

mate Office. Other agency partners include the NYS Division of Coastal Resources and Water-front Revitalization; the NYS Office of Parks, Recreation, and Historic Preservation; the Palisades Interstate Park Commission; the NYS Sea Level Rise Task Force; the NYS Ocean and Great Lakes Ecosystem Conservation Council; and the Hudson River Valley Greenway.

NOAA Coastal Services Center – The Coastal Services Center's has excellent training courses and tools that the Training Program has and will continue to use. These tools and courses either address priority issues or help decision makers achieve objectives associated with priority issues. The ETP will utilize these courses as needed and as available, refer decision makers to the support tools, and when necessary arrange for CSC staff to provide information sessions on the use of these tools.



NOAA Coastal Services Center train Hudson River Estuary Program in evaluation tools and techniques.

Photo credit: Emilie Hauser

New York Sea Grant Program -- The ETP will continue to collaborate with the New York Sea Grant program, especially the Hudson Estuary Specialist, on social sciences and collaborative processes issues for the shoreline erosion mitigation project and on other social and natural science training projects.

Other Training Partners -- The Reserve has collaborated with many other organizations in an effort to bring quality training programs to the Hudson Estuary; these include Hudson River Environmental Society, The Nature Conservancy and Sustainable Hudson Valley. Future collaborations may include Partnerships for Regional Invasive Species Management, Cary Institute of Ecosystem Studies, Coastal Training Programs at other Reserves and New England Interstate Water Pollution Control Commission.

Strategies for Integrating Training with Other Hudson River NERR Programs (Objective 6)

Collaboration and Integration with Education Program – The Reserve training staff works with education staff to ensure that the content of training workshops is utilized in educational programs and displays. Some training programs, particularly on invasive plants and nuisance wildlife are attended by members of the community. Training program efforts to encourage local control of invasive species such as mile-a-minute vine include visits to local schools. Education staff attends training program activities.

Collaboration and Integration with Stewardship Program – Reserve training staff will work closely with stewardship staff to ensure current scientific understanding that is applied to Reserve management, can be highlighted in training for other land managers, such as monitoring human impacts on trails; the results of the removal of the common reed at Tivoli North Bay and Iona Island; and pilot bio- control of mile-a-minute vine at Iona Island.

Collaboration and Integration with Research Program — Reserve training staff also work closely with the Reserve research staff to ensure the latest scientific information is available for decision maker training activities. The Reserve will also ensure that in all research projects managed by Reserve staff, training interests will be represented on the project teams. Examples include results of water quality monitoring and river observing, habitat function and trends, fish passage and invasive species monitoring, control and management.

VII. STEWARDSHIP PLAN:

Enhancing stewardship of the land and water ecosystems within the Reserve

Background

Stewardship of the Hudson River Reserve's land and water ecosystems rests in the hands of a host of management agencies and public users who undertake a wide variety of actions to promote stewardship of Reserve sites and resources. This Stewardship Plan groups these activities into three sub-plans: the Resource Protection Plan, the Habitat Restoration Plan, and the Land Acquisition Plan, which appear as separate sections below.

Resource Protection Plan

The regulations of the NERRS allow for multiple uses of Estuarine Research Reserves to the degree compatible with each reserve's management plan and consistent with the mission and goals of the NERRS. This management plan focuses on maintaining Reserve sites as field laboratories to support research and education.

Public access is encouraged on those parts of the Reserve that are publicly owned or that have received private landowner permission for access, as long as it is not to the detriment of the resource, or does not interfere with approved research. Public access is restricted in key resource protection areas. Future identification of resources of concern may result in delineation of areas of additional protection based on need to maintain natural conditions and preserve resources.

Resource Protection Objectives

Objective 1: Natural and cultural resources in the Reserve are protected.

Objective 2: Human impacts on Reserve sites are managed.

Objective 3: Reserve stewardship programs are coordinated with those of partners and other Reserve programs.

Strategies for Protecting Natural and Cultural Resources at Reserve Sites (Objective 1)

Resource Protection Policies and Authorities -- The Reserve's boundaries include areas that fall under a number of different jurisdictions of local, State and federal agencies, coordination and cooperation among all authorities is essential. Some of the state and federal authorities and policies directly affecting the Reserve are listed in Appendix 3.

Allowable Uses -- Allowable public uses of the Reserve vary by site and management authority. Tables 1 and 2 list public uses and whether they are allowable uses, uses requiring a permit and restrictions on use. On-site signs and kiosks and Reserve brochures inform the public of existing area use regulations.

Surveillance and Enforcement -- State agencies with jurisdiction over lands within Reserve sites coordinate enforcement of state regulations for those lands. For enforcement purposes, DEC will enact area use regulations on all New York State Office of General Services (OGS) lands within the Reserve, except those within the Hudson River Islands State Park, which will be overseen by OPRHP. Reserve and other agency staff (and site stewards, where present) will assist in surveil-lance by notifying the enforcement authorities about any public use problems or criminal actions at the Reserve sites observed during the course of their duties.

State agencies with jurisdiction over lands within Reserve sites have designated enforcement units to patrol sites and enforce public use regulations and other applicable laws. On DEC lands, State Forest Rangers routinely patrol sites and enforce all applicable laws. Under the Criminal Procedures Law, forest rangers are sworn peace officers who have the authority to enforce all laws of the state, but are principally involved in natural resources enforcement on DEC lands.

Table 1
Public Use Regulations at the Stockport Flats Reserve

	Nutten Hook	Hudson River Islands	Stockport Marshes
		State Park ¹	
Nature study	A	A	A
Hiking	A	A	A
Canoeing	A	A	A
Boating	A	A	A
Picnicking	A	A	A
Camping	NP	A	NP
Swimming	NP	NP	NP
Fires	NP	A^2	NP
Hunting	A,SL	A,SL	A,SL
Trapping	A,SL	NP	A,SL
Fishing ³	A,SL	A,SL	A,SL
Collecting ⁴	P	P	P
All-terrain vehicles	NP	NP	NP
Personal watercraft	NP	NP	NP
Off-road biking	NP	NP	NP

Key: A Allowed, no permit needed

- P By permit only
- SL Requires New York State license
- NP Not permitted or allowed
- 1 Day use sanitary facilities available
- 2 Fires allowed only in picnic grills
- 3 State fishing license required on tributaries to the Hudson River
- 4 Collection of plants, animals, artifacts, or other materials is strictly controlled and requires one or more New York State permits.

Table 2
Public Use Regulations at Tivoli Bays, Iona Island, and Piermont Marsh

	Tivoli Bays	Iona Island	Piermont Marsh
Nature study	A	A	A
Hiking	A	P^1	A^1
Canoeing	A	P	A
Boating	A^2	NP	A
Picnicking	A	NP	A^3
Camping	NP	NP	NP
Swimming	NP	NP	NP
Fires	NP	A^4	A^4
Hunting	A,SL	NP	NP
Trapping	A,SL	NP	NP
Fishing ⁵	A,SL	NP	A,SL
Collecting ⁶	P	P	P
All-terrain vehicles	NP	NP	NP
Personal watercraft	NP	NP	NP
Off-road biking	A	NP	A^7

- Key: A Allowed, no permit needed (unless posted otherwise)
 - P By permit only
 - SL Requires New York State license
 - NP Not permitted or allowed
 - 1 On trails only
 - 2 Mechanical power only
 - 3 Day use and grill facilities are located in Tallman Mountain State Park
 - 4 Fires allowed only in picnic grills
 - 5 State fishing license required on tributaries to the Hudson River
 - 6 Collection of plants, animals, artifacts, or other materials is strictly controlled and requires one or more New York State permits.
 - 7 Along Tallman Mountain bike trail

New York State Park Police are sworn police officers who have the authority under the Criminal Procedures Law to enforce all laws of the state. Park Police are principally involved in parks and recreation enforcement on State Park lands within the Reserve. Environmental Conservation

Officers are principally involved in enforcement of Environmental Conservation Law on all lands in New York State. Similarly, State Police and County Sheriffs enforce general criminal laws statewide. A seasonal part-time assistant forest ranger patrols the Tivoli Bays component during the summer season. The assistant ranger is an important presence for the public as both an enforcement authority as well as site contact for questions and assistance. This seasonal position is provided at the state's discretion and levels of service have recently been reduced. Continued state support for this position is a high priority.

Strategies for Managing Human Impacts on Sites (Objective 2)

Human use of and alterations to Reserve sites must be managed wisely to avoid negative impacts on the natural and cultural resources present at Reserve sites, ecological values, and visitor experiences. Human impact assessment is a new area of inquiry for the Reserve. Staff members are in the process of building expertise and developing approaches for monitoring and managing human impacts. Through Estuary Training Program workshops on visitor impact assessment and management, the Reserve is also seeking to build capacity within its partners and other land managers within the Hudson Valley. This ongoing initiative is being jointly undertaken with the NOAA Coastal Services Center, the National Park Service Rivers and Trails Program, and the Hudson River Estuary Program.

Trail Assessment and Repair -- Reserve stewardship staff, in partnership with the National Park Service Rivers and Trails Program, developed a methodology and completed an assessment of the trail conditions at the Tivoli Bays. A baseline database of trail conditions was established, and will be used to evaluate future trail conditions. Student Conservation Association staff and community volunteers will be used to monitor and repair trails as needed.

Historical Assessment – Reserve stewardship staff members, working with the NYSDEC Agency Historic Preservation Officer, encourage and support professional work on inventories and research about archaeological and historic resources at Reserve sites.

Adopt-a-Resource Agreements – NYSDEC has a policy that provides for volunteers to adopt a resource and maintain it according to the terms of an agreement with DEC. Adopt-a-resource agreements will be used in the future at the Reserve to secure stewardship of specific resources and areas, and to provide clarity for volunteers and law enforcement officials about their respective roles. In September 2008, NYSDEC established an adopt-a-resource agreement with an existing set of dedicated volunteers for monitoring of archaeological sites at the Tivoli Bays.

Volunteer Clean-ups -- The Reserve will welcome and promote community-based on-site trash clean-up on an annual basis. These events will be promoted by interns and carried out by volunteers.

Strategies for Coordinating Stewardship Projects with other Partners and Programs (Objective 3)

The Reserve land management and restoration staff will work with other DEC, OPRHP, PIPC agency staff and non-profit and citizen partners to coordinate stewardship projects and programs at Hudson River NERR sites. Much of this work will center on invasive species management, discussed in more detail in the next section, as well as public access management. Reserve land management and restoration staff will also coordinate with other Reserve staff internally to insure that current scientific information is being used to plan stewardship projects, stewardship activities become integrated with education and training programs, and stewardship-related research opportunities are identified.

Habitat Restoration Plan

Reserve sites have been affected negatively by invasive plant species, altered hydrology, land use patterns, and dredging and filling activities associated with construction of the federal navigation channel and railroad dikes. While many of these effects are irreversible, three types of restoration present opportunities for enhancing ecosystem function in the Reserve. These are control of selected invasive plant species, application of soft shoreline techniques and establishment of vegetated shallow and intertidal habitats through secondary channel restoration at Reserve sites.

Restoration Objectives

Objective 1: Selected high priority invasive species are managed at Reserve sites to restore and maintain natural communities.

Objective 2: Ecologically-based shoreline erosion control techniques are applied to enhance shoreline function at Reserve sites.

Objective 3: Secondary channel restoration is implemented where possible to restore or improve vegetated shallow and intertidal habitats.

Strategies for Managing Invasive Species at Reserve Sites (Objective 1)

Invasive Species Inventory at Reserve Sites -- Reserve staff and contractors will complete an inventory of invasive species at Reserve sites in 2009. Staff will identify those species whose spread is most detrimental to estuary habitat function and upland ecosystem integrity, and those that are most likely to be manageable at Reserve sites. Based on this work and an assessment of available resources, control strategies will be articulated in annual work plans. This work will also be informed by previous marsh inventories that indicate that the common reed, Phragmites australis, has spread at an exponential rate through Piermont Marsh and Iona Island, resulting in a loss of biodiversity and alteration of ecosystem functions. Although Phragmites australis is native to the eastern U.S., scientists have documented the presence of an exotic and more invasive genetic variant from Europe.

Invasive Upland Plants at Iona Island – Two aggressively invasive plants have become established on the uplands at Iona Island. Black swallow-wort (*Cynanchum louiseae*) is a perennial, twining, herbaceous vine that forms extensive patches and crowds out native plants. In shady uplands at Iona Island, it is threatening the occurrence of the state rare small-flowered crowfoot, *Ranunculus micranthus*. Although hand removal will be attempted, effective control of large stands will need to be developed, and may include repeated mowing and herbicides, followed by over-seeding with native grasses.

Mile-a-minute vine (*Persicaria perfoliata*) is an herbaceous, annual, trailing vine that has became established at the south end of Iona Island over the last decade. PIPC staff and Reserve will seek to map, promote scientific investigation of, and manage these plants at Iona Island to avoid their further spread and associated loss of biodiversity.

Alternative Methods for Control of Mile-a-Minute Vine - Several biological control experiments were begun in 2009 to explore alternate methods for controlling the invasive mile-a-minute vine at Iona Island, including two grazing projects and a host-specific weevil.

The goal of targeted grazing is to bring the plants to a non-dominant state in highly infested areas so that other native species can grow. Under the supervision of Ed McGowan at PIPC, a goat grazing project was initiated using goats provided by Ken Kleinpeter of the Glynwood Center. Goats placed in fenced-in plots where mile-a-minute is present fed on the vines. A similar grazing experiment using Romney sheep is also planned for Iona Island. Caroline Girard, a Polgar fellowship recipient under the supervision of Gary Kleppel from SUNY Albany, plans to study the impact of targeted sheep grazing on mile-a-minute, and compare the effectiveness of sheep and goat grazing.

A highly host-specific biological control method will be employed at Iona Island in summer, 2009. Native to Eastern Asia, the weevil *Rhinoncomimus latipes* Korotyaev feeds on mile-aminute vine. Research at the University of Delaware has demonstrated the feeding specificity of this insect, and it was approved for release in New York in 2009. Much like the targeted grazing experiments, the goal is to bring mile-a-minute to a non-dominant state to allow native plant species to once again grow in these heavily infested areas.

Phragmites Removal at Tivoli North Bay -- Experimental removal of three stands of *Phragmites* in Tivoli North Bay began in summer, 2006. Three additional stands were treated in 2007, with minor spot treatments in 2008. The project is designed to eradicate non-native Phragmites in the bays and to monitor the recovery of native marsh plant species following removal. NYSDEC staff members are now able to conduct low-intensive management of stray plants on an annual basis. Documentation of the recovery of the marsh, post-removal will provide important information for designing the removal and managing the recovery of future *Phragmites* removal projects within Reserve boundaries.



Treated Phragmites stand at Tivoli North Bay.

Future Phragmites Removal at Reserve Sites -- With information gained from the pilot Phragmites removal project at Tivoli North Bay, staff will seek to engage state agency partners in the development of Phragmites control projects in tidal wetlands at all Reserve sites. Recovery goals for each site will vary as native vegetation communities vary among the component sites from brackish water marsh to freshwater wetland plant communities. In 2007, a NYSDEC Aquatic Invasive Species Control grant was awarded to the Friends of the Palisades Park for control of 10 acres of Phragmites australis at Iona Island in 2008-2010, following management and monitoring protocols piloted at the Tivoli Bays. Exponential expansion of Phragmites at Iona Island has been coincident with dramatic declines in marsh bird populations and nesting (Wells et al., 2008).

Strategies for Shoreline Function Enhancement at Reserve Sites (Objective 2)

Assessment of Shoreline Restoration Potential -- Shorelines in the Hudson River Estuary from the Tappan Zee Bridge to the Federal Dam at Troy have been mapped and classified by Reserve staff. Classification includes identifying natural, engineered, stable and eroding shoreline reaches. Reserve staff will identify reaches of engineered and eroding shore within the Reserve, and evaluate the potential at these sites for restoration of natural shoreline ecosystem function. This work will draw on the Reserve's ongoing research project to identify the ecosystem functions of different types of estuarine shoreline, and to develop recommendations for shoreline management along the Hudson River Estuary's relatively sheltered coasts in the context of accelerated sea level rise.

Pilot Shoreline Restoration Projects -- Where the assessment described above identifies a potential for enhancement of habitat function, the Reserve will seek funds to implement restoration projects. These will serve as demonstration projects for other shoreline managers. These projects will be closely monitored to determine net environmental benefit of each project. Information obtained through these efforts will be applied to regional shoreline restoration and enhancement efforts.

Strategies for Restoring Vegetated, Shallow and Intertidal Habitats at Reserve Sites (Objective 3)

Identification of Candidate Sites for Secondary Channel Restoration – Analysis of historic channel morphology dating to 1890 has identified secondary channels as a structural component of the upper Hudson River Estuary that was virtually eliminated by dredge and fill activities. These habitats were predominately shallow and intertidal areas which were likely among the most productive in the estuary. Restoration of secondary channels is a logical means of restoring shallow and intertidal vegetated habitats because the channels are isolated from higher energy regimes of the main channel and offer on-site restoration dredge spoil disposal alternatives. This work will identify navigation dredge spoil areas within the Reserve that could support secondary channel habitat restoration. Analysis of sites will be used in information sessions to build stakeholder agreement on restoration potential and subsequent actions.

Restoration of Vegetated, Shallow and Intertidal Secondary Channel Habitats – With information developed from candidate site selection processes, restoration of secondary channel habitat

will be pursued through a process involving regional, state, federal and NGO stakeholders. An advisory team composed of stakeholders will direct restoration research, design and implementation of at least one project. Restoration projects conducted with the Reserve will serve as a model for secondary channel restoration throughout the upper Hudson River Estuary.

Land Acquisition Plan

The Reserve encourages the protection of essential habitat within its sites, as well as essential buffer and habitat adjoining such essential habitat. Reserve boundaries are periodically adjusted to reflect current ownership patterns. The Reserve seeks to encompass an adequate portion of key land and water areas of the natural system to approximate an ecological unit and to represent the range of natural diversity in the Hudson River Estuary. Because of the magnitude of the Hudson River Estuary system, Reserve sites necessarily represent sub-units of the larger ecological setting.

Reserve System Acquisition Policies

Boundaries for HRNERR component sites must include "an adequate portion of the land and water areas of the natural system to approximate an ecological unit and to insure effective conservation" (Federal Register, Vol. 52, No. 209, Section 921.11). These areas must be discrete enough to be effectively managed, but large enough to make long-term research possible.

Core areas are defined in NOAA's *Guidelines for Establishing Proposed Boundaries for National Estuarine Reserves* (Section 921.11) as areas which contain "critical estuarine ecological units for research purposes, encompassing a full range of physical, chemical, and biological factors contributing to the diversity of fauna, flora, and natural processes occurring within the estuary." The core area is "so vital to the functioning of the estuarine ecosystem that it must be under a level of control sufficient to ensure the long term viability of the reserve for research on natural processes...[These areas] should encompass resources that are representative of the total ecosystem which, if compromised, could endanger the research objectives of the reserve."

Hudson River NERR Core and Buffer Areas

Within HRNERR, core areas include all inter-tidal and subtidal lands, and critical area buffers along stream corridors and estuarine shorelines, especially those with slopes greater than 10 percent. These buffers will be delineated as part of the site management planning process. Buffer widths will be calculated using the Wong and McClune model (or a similar model) that takes into account slope, soil type and particle size, filtration efficiencies and vegetation cover in calculating appropriate wetland buffer widths.

Under NOAA guidelines, a reserve buffer zone is defined as an area adjacent to or surrounding the core area on which the integrity of the core depends. The reserve buffer area protects the core and provides additional protection for estuarine-dependent species, including those that are rare or endangered. It may include areas suitable for research and/or education facilities. Within HRNERR, buffer lands include all upland areas above mean high tide that are not part of the core area.

Land Acquisition Objectives

Acquisition strategies at the Hudson River NERR will ensure adequate management oversight and protection for resources within reserve boundaries. Expenditure of federal and state funds will be minimized by giving priority to non-fee acquisition strategies, such as conservation easements, management agreements, and memoranda of understanding, provided a sufficient level of management control may be established with the fee owner.

The Reserve boundary embraces a mosaic of ownerships, including lands owned in fee by New York State and under the jurisdiction of one of four custodial state agencies; private lands encumbered by conservation easements held by the DEC; one parcel of state land encumbered by a conservation easement held by Scenic Hudson, Inc.; and lands in private ownership that the state wishes to acquire in fee. Current ownership boundaries and jurisdictions at the sites are identified on figures 3-6.

Objective 1: Significant and sensitive natural resources areas in and around the Reserve are protected through land acquisition.

Objective 2: Reserve boundaries are adjusted to reflect recent or future land acquisitions.

Strategies for Land Acquisition (Objective 1)

Either fee ownership or conservation easement encumbrances are sought on several parcels of core and buffer lands associated with Stockport Flats and the Tivoli Bays to ensure adequate protection and management oversight. In addition, DEC will request from OGS transfers of jurisdiction on two parcels of underwater lands and formerly underwater filled lands pursuant to Article 2, Section 3(4) of the Public Lands Law. The Fordham Point parcel is at Stockport Flats and a second parcel is at Piermont Marsh. These parcels are described below.

Stockport Flats -- The Reserve boundary at Stockport Flats was extended one mile north of Gay's Point in 1989. The site now includes Little Nutten Hook, Nutten Hook, and the lands between. About half of the 260-acre expansion is upland, accessible via two at-grade railroad crossings; the remainder is tidal or formerly tidal wetlands. Most of the expanded area is state-owned under the jurisdictions of DEC and OGS. DEC was able to acquire an in-holding in 2005 of 38.4 acres of core area at Priming Hook, plus about 200 acres of upland buffer. DEC also received a transfer of jurisdiction of two parcels of land presently and formerly underwater at Nutten Hook, including a 32.34 acre parcel that abuts the west shore of Nutten Hook, and an 8.37-acre parcel that abuts the northeast shoreline.

DEC will seek to acquire in fee approximately 81.2 acres of shoreline between Nutten Hook and Little Nutten Hook, primarily west of the railroad and within the boundary of the Reserve. This parcel is part of a Significant Coastal Fish and Wildlife Habitat, and is included in the Nutten Hook boundary expansion. It will provide exceptional opportunities and access for on land and shoreline education programs. These opportunities are not present to the south at the Stockport Flats component because of water or railroad barriers. Fee simple acquisition is sought to ac-

quire full, unrestricted access to the uplands, and to ensure that no development occurs west of the railroad. Although no appraisal has been conducted by the DEC, the cost is estimated to be about \$200,000-\$400,000. While a conservation easement would preclude development, liability issues would limit the extent of public access if ownership remains private.

DEC will seek to acquire three core area parcels east of Gay's Point. These are also known as the Gay Grant (83.8 acres), the Judson Grant (13.1 acres), and the Alvord Grant (6.3 acres). These areas were described in detail in the 1982 Final Environmental Impact Statement (FEIS) for the Reserve. Current owners are not willing sellers, however DEC will attempt to re-open negotiations on a periodic basis. These parcels remain important core area parcels for research purposes. Fee simple ownership is required to insure the long-term availability and accessibility of these areas for research. Although no appraisals have been conducted by the DEC, the costs are estimated as follows: 1) Gay Grant, about \$75,000 to \$125,000; 2) Judson Grant, about \$20,000 to \$30,000; and Alvord Grant, about \$15,000 to \$25,000.

DEC also will seek to acquire by fee simple acquisition three parcels adjacent to and across the river from Stockport Flats: the 124-acre Rasmussen property at Vosburgh Swamp (Greene County), the 112-acre Tafano property north of Vosburgh Swamp, and the 37-acre Bock property located west of Vosburgh Swamp. These properties may become candidates for inclusion in the Reserve in the future.

In addition, DEC will seek a transfer of jurisdiction from OGS on approximately 120 acres of underwater lands immediately west of the proposed 81.2 acre fee acquisition between Little Nutten Hook and Nutten Hook, described above. This transfer may take place once DEC is the riparian land owner of the 81.2 acres.

Tivoli Bays – In the last decade, the NYS OGS transferred jurisdiction to DEC of underwater lands at the Tivoli Bays, including approximately 590 acres east and west of the railroad tracks at Tivoli North Bay and about 335 acres east and west of the railroad tracks and adjacent to the existing conservation easement south of the Saw Kill.

DEC is in the process of acquiring lands in-holdings at the Tivoli Bays that are currently owned by Central Hudson Energy Group, Inc. The lands are comprised of four parcels that total approximately 62.5 acres as are as follows: 4.3 acres, 51.85 acres, 5.26 acres, and 1.09 acres that together form a 200-foot wide, Y-shaped strip traveling west from NYS Route 9G through the Wildlife Management Area to North Bay and across Cruger Island to the Hudson River. It is anticipated that a land trust will pre-acquire the parcels and hold the lands until the DEC is able to purchase them. Although no appraisal has been conducted by the DEC, the cost is estimated to be about \$250,000.

DEC proposes to acquire a conservation easement on approximately 70 acres of upland along the shore of Tivoli South Bay, north of the Saw Kill. DEC also proposes to acquire a conservation easement on approximately 10 acres of underwater lands and upland buffer at the extreme south end of Tivoli South Bay. Once easements are acquired, DEC will seek to include these key lands in the Reserve boundary.

Conservation easements have been identified as the most cost-effective means of attaining a sufficient level of long-term control over these shoreline properties, which are part of the Reserve's core area. The uplands are adjacent to intensively-studied wetlands and are currently the focus of research on upland impacts on the wetlands. Management agreements will not provide a sufficient level of control. Although the owner is an unwilling seller, DEC will attempt to re-open negotiations on a periodic basis. Conservation easements cost about 90% of the full fee value.

Piermont Marsh -- DEC will be initiating a request to OGS for a transfer of jurisdiction of approximately 100 acres of its underwater lands south of Piermont Pier, between the lands currently under DEC and PIPC jurisdiction.

Strategies for Boundary Expansion (Objective 2)

No boundary expansion is being sought at present.

VIII. ADMINISTRATION, OPERATIONS, FACILITIES, & ACCESS:

Enhancing Reserve operational capacity and facilities to support program objectives

Background

The successful implementation of Reserve goals and objectives rests on an effective administrative structure, which provides for adequate staffing, facilities, and funding, as well as the cooperation of public and private agencies involved in Reserve operations, facility management, and provision of access to Reserves sites. Administrative of the Reserve is both enriched and complicated by the fact that it consists of four sites, subsections of which are administered by different public agencies. Interagency collaboration is an essential underpinning of effective Reserve operations. This chapter includes three sub-plans: the Administration and Operations Plan, the Facilities Plan, and the Public Access Plan, which appear in separate sections below.

Introduction to Reserve System's Operational and Facility Requirements

The National Estuarine Research Reserve System (NERRS) program required New York State to commit to funding and filling core staff positions adequate to carry out the System's mission and national programs, and to deliver the programs described in this management plan.

Administration and Operations Plan

The New York State Department of Environmental Conservation is the lead state agency for the Reserve. The mutual commitment of NYSDEC and NOAA to long-term operation of the Reserve is described in a memorandum of understanding, which is included as Appendix 3. State and Federal agency roles are described in Appendix 4. Within the State, the Reserve is a regionalized NYSDEC program with activities in both NYSDEC Region 3 (where Piermont Marsh, Iona Island, and Tivoli Bays are located) and NYSDEC Region 4 (where Stockport Flats is located). Day-to-day supervision of the Reserve Manager is by the Region 3 Supervisor of Natural Resources, who reports to the NYSDEC Regional Director.

Because NYSDEC is a "matrix" organization, the Reserve also has a programmatic home in the Division of Fish, Wildlife and Marine Resources, which is part of the Office of Natural Resources in the Central Office in Albany, New York. Within the Division, the Reserve falls under the Bureau of Marine Resources, in the Marine Habitat Protection Section, both of which are located on Long Island in East Setauket. Budget services are principally the domain of central office staff. Policy direction is jointly provided by the central office and the region. Organizational charts for the Reserve are provided in Appendix 5.

Administration and Operations Objectives

Objective 1: The Reserve's staff is of sufficient size and capabilities to administer and deliver effectively its mandated and assigned programs.

Objective 2: Reserve component sites and facilities are managed effectively with adequate interand intra-agency coordination at site the level.

Strategies for Adequate Reserve Staff Capacity (Objective 1)

An adequate Reserve staff is essential to implement the management plan and to achieve the Reserve's program objectives. As of 2009, the Reserve staff includes 10 permanent positions. Funding for Reserve staff is secured through annual federal and state funding sources. Staff positions, primary responsibilities and funding source as of 2009 are described in Appendix 5.

The Reserve needs the following additional staff to meet our NOAA obligations. First, a Research Assistant/System-Wide Monitoring Program (SWMP) technician is needed to fulfill the requirements of the SWMP program. In addition, NOAA requires that all core positions be state funded. At present, the Research Coordinator and Education Coordinator positions are on the federal grant. This has been a continuing issue in NOAA evaluations. At the last NOAA evaluation, December 2008, DEC executive staff identified two possible strategies for short-term solutions including use of private/trust funds and enforcement penalties to meet these shortfalls. New York State's dire budget situation may preclude progress in the near term.

Sufficient Staff to Attain Program Objectives – The Reserve will continue to seek NOAA operations funding and state funds to support selected technical staff and interns. The Reserve will also continue its relationship with the NYSDEC Hudson River Estuary Program for support of selected technical staff and SCA interns. With the move to Norrie Point Environmental Center, we anticipate the need to create a volunteer coordinator position to facilitate volunteer participation in the Center's programs, as well as in other research, education and stewardship activities.

Staff Capacity Development -- Reserve staff capacity will be developed through professional training in safety, project management, and technical skills. Staff members are encouraged to enhance their professional development through training and attendance at professional meetings at the national and regional level. Seminars and thematic staff meetings are held to immerse staff in important topics and issues. Safety training remains a very high priority, and all staff members are expected to attend a 2-day wilderness first aid training every two years.

Strategies for Increasing Agency Collaborations on Site Management (Objective 2)

Interagency and Intra-agency Coordination on Site Management – The Reserve will seek to promote good inter- and intra-agency communication and enhanced collaboration on site management by instituting bi-annual meetings of management partners for each site. Reserve staff will seek to participate in site management planning activities at each site and to involve appropriate partner agency staff in its site management activities. The Reserve manager will seek to meet regularly with the NYS Office of Parks, Recreation, and Historic Preservation (OPRHP) Taconic Region staff regarding Norrie Point management.

Facilities Plan

Facilities Objectives

Objective 1: The Reserve increases the energy efficiency of operations at the Norrie Point Environmental Center.

Objective 2: The Reserve insures effective management of on- and off-site Reserve facilities to support research, education, and resource protection objectives.

Objective 3: The Reserve supports clean-up of deteriorated Reserve facilities.

Strategies for Increasing Energy Efficiency at Norrie Point (Objective 1)

The Norrie Point Environmental Center was renovated with substantial financial and logistical support from NOAA, NYSDEC and OPRHP from 2005 to 2008. Phase 1 of the renovation was completed in January, 2007, enabling the Reserve to relocate its headquarters to this building. Phase 2 of the renovation, the research laboratory, was completed in May, 2008. Next the Reserve seeks to undertake a series of improvements to install alternative energy sources and to conserve energy.



Norrie Point Environmental Center, Staatsburg, New York. Photo credit: Dan Miller

Norrie Point Energy and Other Enhancements -- The highest priority for Reserve facilities is to install solar power (and possibly geothermal power) and undertake a series of modifications to conserve energy. Other future construction projects include parking area renovation, storage unit maintenance, and the creation of boat storage facilities.

Construction Plan and Estimated Costs – Phase III of the construction is to enhance the building's energy efficiency and install alternative energy sources in order to reduce our carbon footprint, diminish our operating costs, and add a new interpretive and educational component to our education and training programs. NOAA funding (\$300,000) was received in 2008 to install solar panels on the building's south-facing roof, new energy-efficient (architectural, low E) windows, insulating shades to reflect sun in summer and retain heat in winter, additional wall and ceiling insulation, and replacement exterior siding at the Norrie Point Environmental Center.

<u>Photovoltaic System</u>: An initial plan for photovoltaic cells provided for a 25 kilowatt system installed on the south facing roof, with PV modules laid out in 2 rows of 38 PV modules in portrait, covering an area of about 12 feet x 103 feet. Specifications will be finalized according to the final project plan; engineering plans and bid documents will be produced by NYS engineering staff and/or a contractor to New York State. A 2007 cost estimate indicated that the total PV share will cost \$250,000, with half of the cost reimbursed by NYSERDA, leaving a federal share of \$125,000.

<u>Windows & Shades</u>: Existing old windows (76 casement windows) will be modified to provide better heat retention. Double-cell shades with an R value of at least 4 will be acquired. The estimate for windows and shades is \$67,120.

<u>Siding & Insulation</u>: Norrie Point currently loses substantial heat due to deteriorated wood siding and insufficient insulation. Added insulation for walls and ceilings, including an air seal for under the roof, is estimated to cost \$35,000. Replacement siding (cedar shake or board and batten) is estimated to cost \$65,000. The subtotal for siding and insulation is \$100,000.

<u>Lighting</u>: Existing building lighting is a combination of new and old recessed fluorescent fixtures, with some decorative globe lights. Old fixtures will be replaced with new, high energy efficiency fluorescents, and light sensors will be installed where feasible to enable automatic dimming of lights in unoccupied rooms. The lighting cost estimate is \$7,880.

Construction Schedule --

	Project Element	Completion Date
	Complete final energy plan	September 1, 2008
	Develop bid documents (drawings, specifications, & transmittals)	February 28, 2009
Solicit proposals and award construction contracts		October 1, 2009
	Construction	June 30, 2010
	Performance monitoring (outside award period)	June 30, 2011

Future Construction Needs – Additional state and federal funding will be sought by OPRHP and NYSDEC to renovate the parking area and other auxiliary facilities at the Norrie Point Environmental Center to insure staff safety, efficient operations and continued public access; and to provide sufficient storage space for reserve boats, including the whaler, the skiff, the electroshocking boat, and the canoe fleet.

Strategies for Insuring Effective Management of Existing Facilities (Objective 2)

The Reserve's other construction and facility development priorities include the following. State and/or federal funds will be sought to accomplish these projects, if needed. Estimated costs appear in parentheses.

Bard College Field Station -- The Reserve will continue to maintain office and lab space at the Bard College Field Station, albeit at a reduced level. This space will be used for Reserve related activities, especially research and monitoring activities, including work by Reserve staff and research fellows and interns. The Reserve manager and/or research coordinator will meet at least twice a year with the Bard College Field Station Director to insure ongoing communication about field station usage and participate in any Bard College Field Station committee meetings. Continued use of this facility is by virtue of the 1984 NOAA and NYSDEC contractual agreement that governed the investment of public funds in the renovation and expansion of the original building, and specified the long-term use of the building.

Tivoli Bays Visitor Center -- The Reserve will continue to maintain exhibits in the Tivoli Bays Visitor Center, according to the terms of the letter of agreement (Appendix 7) between the Village of Tivoli and NYSDEC. Reserve staff will meet bi-annually with Village of Tivoli officials to maintain effective communications. In addition, Reserve education staff will continue to host public programs and maintain staff on a part-time basis in the visitor center. The Reserve may seek state and/or federal funds to make improvements as necessary to the exhibit space. Lastly, the Reserve will continue to partner with the Tivoli Free Library to augment the Hudson River Collection of books and other library materials.

Nutten Hook Ice House and Barn -- The R. and W. Scott Ice House was one of the largest independently owned ice houses on the Hudson River. The ice house foundation and powerhouse chimney are considered to be the most intact and interpretable examples of this once-dominant water-based Hudson River industry. The Ice House is on the National Register of Historic Places, as well as its NYS counterpart, and is encumbered by conservation easement held by the non-profit environmental organization Scenic Hudson, Inc.

Since 1991, substantial State, Federal, and volunteer resources have been dedicated to stabilizing the ice powerhouse, the shoreline, the ice house perimeter, and the barn. The shoreline was stabilized with riprap and trees, and the surface below the powerhouse was stabilized with a concrete grout. The powerhouse masonry walls were stabilized and capped, and security fencing was installed in powerhouse windows and doorways to prevent access and reduce the potential for injury and vandalism. Five crack monitors are maintained on the powerhouse structure to detect shifts and changes. Two interpretive panels were installed to depict the history of the ice house and ice harvesting industry. Vegetation is routinely cleared around the 200' x 300' peri-

meter of icehouse foundation. New roof, windows, and doors were installed on the barn, and the exterior siding is maintained. The Reserve will continue to maintain and interpret these structures with NYSDEC operational funding.

Nutten Hook Ferry Landing – The Nutten Hook to Coxsackie ferry operated in the 19th century from the south end of Nutten Hook. Today the site is a wooded parcel underlain by fill contained by deteriorated timber cribbing. Funds will be needed in 2009-2011 to support site improvements and shoreline stabilization (\$100,000).

Strategies for Addressing Deteriorated Reserve Facilities (Objective 3)

Investigation of Iona Island Naval Munitions Depot – Iona Island was used from 1900 to 1947 by the U.S. Navy as the main supply and preparation ammunition depot in the New York District. In 2007, the U.S. Army Corps of Engineers' Military Munitions Response Program initiated a site investigation of Iona Island to explore the potential for munitions constituents, munitions and explosives of concern, and other related hazards. The initial reconnaissance phase of the site investigation, which included literature research and site sampling, concluded that while there appear to be no explosives at the site, both soil and sediments are contaminated with several metals at levels that exceed human health, ecological, and background screening criteria. Given these potential risks to humans and "ecological receptors", the site report recommended that additional studies focus on both munitions constituents, and munitions and explosives of concern. The Reserve will continue to monitor the performance of this work, and to coordinate it with ongoing stewardship and research programs.

Hamersley Barn -- A prominent structure on the Tivoli Bays uplands off Kidd Lane is the large masonry barn, which was constructed circa 1918 for L. Gordon Hamersley, and later became part of the Ward Manor retirement community. The building is listed on the National Register of Historic Places as a contributing feature in the Hudson River National Historic Landmark District. Demolition of the Hamersley Barn at the Tivoli Bays is a priority project due to liability and contamination associated with this historic, but derelict, structure. Its historic status stems from its presence in a historic shore lands district. Portions of the structure have previously burned, and the building contains asbestos. The estimated cost for asbestos abatement, demolition, and removal of the barn was \$600,000 in 1998. The structure has been formally documented and has met state and federal requirements for mitigation of loss of a historic structure.

Access Plan

Public access provisions for the Reserve are established on a site-by-site basis, as the Reserve is a multi-component site. This allows for balanced access to the Reserve with all sites contributing in aggregate. The existing Memorandum of Understanding among the five involved New York State agencies stipulate that "Multiple uses of Reserve lands are encouraged to the extent such uses are compatible with the program and its purpose as expressed in the management plan. These areas are being managed to facilitate ecological research and education. Uses and/or levels of use which are not compatible with the use of the Reserve as a natural field laboratory shall be prohibited or limited, to the greatest extent feasible, by the agency having jurisdiction."

Access Objectives

Objective 1: Public access is provided to Reserve sites to an extent compatible with conservation of the Reserve's natural resources and ecological integrity.

Objective 2: Access to Reserve sites is monitored and managed to minimize negative human impacts.

Strategies for Providing Public Access (Objective 1)

Public access to Reserve sites will be controlled in order to protect each site's ecological integrity and provide a stable environment for research and public education. Traditional uses which do not conflict with Reserve goals will be encouraged, and will be allowed to continue as permitted under local and state laws, and according to the current access rules and schedules established by site property owners. Lands in private ownership within the Reserve are not open to the public unless expressly allowed by the owner, nor are they subject to Reserve access rules and schedules.

For properties which are not adequately protected, the Reserve will work with the site property owner to document needs and develop modified access rules and schedules on a temporary, seasonal, or permanent basis in order to curtail any activity that threatens to disturb natural conditions or ongoing research and education activities.

Further detail about access to Reserve sites is provided in Appendix 8.

Strategies for Managing Human Impacts (Objective 2)

The Reserve will seek to build its capacity and that of its management partners in visitor impact assessment and management related to upland and aquatic habitats in the Reserve.

Training for Land Managers -- The Reserve, through the Estuary Training Program and collaboration with its partners, will continue to build land manager capacity to manage resources using an ecosystem-based management approach, control invasive species, and assess visitor impacts.

Human Impacts on Reserve Trails -- Recent work by Reserve stewardship staff established standards and a baseline for monitoring the degree of human impacts on trails at the Tivoli Bays. The standards are based on current trail conditions at the Tivoli Bays, and were created because of the site's highly erosive clay soils. A monitoring plan was established for Tivoli Bays' trails, and conditions will be monitored every 3-5 years. Stewardship staff members have identified potential mitigation strategies for visitor use impacts to be used in the event of trail deterioration. This protocol may be modified for use at other Reserve sites in the future.

Recreational Impacts on Reserve Wetlands and Waterways – The Reserve has funded initial work on recreational impacts of visitors to Reserve sites. One graduate project assessed the impacts of different densities of recreational kayaking on visitor experience. The Reserve will seek

to attract other research that will better establish the range and magnitude of a variety of visitor impacts, and to guide future access decisions. In addition, the Estuary Training Program has hosted three workshops conducted by the NOAA Coastal Services Center that seek to build internal staff expertise, regional interest, and a learning community around visitor impact assessment.



Tivoli North Bay public canoe launch. Photo credit: Dan Miller.

IX. HUDSON RIVER NERR PROGRAM INTEGRATION

Key Focus

The Hudson River NERR seeks to integrate its myriad activities and resources to promote wise estuary habitat stewardship – both at Reserve sites and estuary-wide.

Habitat stewardship issues are prioritized through examination of our own research, emerging issues, exploration of community needs, and agency priorities, such as those articulated in the 2005 New York State DEC Hudson River Action Plan, which states:

"The diverse and varied habitats of the estuary have changed dramatically since 1609, when Henry Hudson first sailed up the river to Albany. Wetlands and shallows have been filled, miles of shoreline have been altered, and changing land use patterns in the watershed have contributed to degraded water quality. The key habitats of the estuary -- the wetlands, the aquatic plant beds, the shoreline, and the very bottom of the river itself -- need to be characterized, and, where necessary, conserved or restored. In addition, invasive species, such as water chestnut and zebra mussels have displaced native species, disrupting food webs and the complex ecosystem. Preventing the introduction of invasive species is critically important, because once they are established, it is difficult or impossible to eradicate them."

How Integration Happens

Integration among Reserve staff and program areas occurs very deliberately, often in response to emerging opportunities and partnerships. In addition, Reserve staff members seek to have a high level of integration with other partners, including state agency partners, private entities, municipalities, scientists, educators, non-profits, and others. Chapters 4-7 each have concluding sections that describe how Reserve programs are integrated both internally and externally. In addition, the Reserve uses the following mechanisms of cross-program integration:

- Thematic staff meetings allow for cross program integration, information exchange and collaboration in order to promote estuary-wide and site-specific habitat stewardship.
- Teams of research, education, outreach, and stewardship staff members participate in development of integrated habitat projects that embrace several aspects of our programs, typically including communications, education programs and products, decision-maker workshops, and stewardship decision-making that is geared toward specific end users.
- Teams of Reserve staff and outside researchers and educators join forces and meet regularly to develop and implement strategies to carry out large, estuary-wide habitat projects.
- Significant research findings, such as rapidly rising salt levels in representative Hudson River tributaries, are recognized by Reserve staff and swiftly integrated into Reserve communication and outreach programs to be conveyed to decision-makers and the public.

- Reserve staff and partners host interdisciplinary forums to clarify scientific information needs, explore stewardship and management challenges, focus attention on emerging issues, and identify communication and education priorities.
- Stewardship, research, and outreach staff jointly develop guidance and training on shoreline treatments, habitat protection, and invasive species management.
- Education staff solicit technical input and program participation in public lecture series, exhibit development, and educational curricula and programs.
- Reserve staff identify technical information needs among regulators and managers and seek to develop the requisite information through Reserve programs, partnerships and outside researchers to support habitat stewardship.

Program Integration to Support Hudson River Habitat Stewardship

The following examples highlight the Reserve's efforts to integrate its programs in order to achieve habitat stewardship both at its sites and estuary-wide:

Reduction of Visitor Impacts on Reserve Trails – Begun as a few graduate research projects, this effort grew into a continuing Estuary Training Program workshop series for Hudson River land managers. It is also incorporated on an ongoing basis into site management and stewardship activities. In future years, visitor impacts on trails at the Tivoli Bays will be mitigated by seasonal stewardship staff.

Phragmites Management -- Research and monitoring identified rapid spread and negative effects of an invasive strain of the common reed, *Phragmites australis*, and is being used to justify control and management of *Phragmites* at Reserve sites. The *Phragmites* story has been and will continue to be integrated into canoe and field programs, Tivoli Bays Visitor Center exhibits, and workshops on invasive species. Future workshops for land managers will make use of the Tivoli Bays control site as a demonstration project, and project monitoring data will inform future research and adaptive management of common reed.

Hudson River Estuary Submerged Aquatic Vegetation (SAV) Protection – A regional workshop on the state of knowledge of SAV was convened by the Institute of Ecosystem Studies in the early 1990s. Workshop participants highlighted the lack of information about Hudson River SAV distribution, patterns of change, ecological importance, and vulnerability to human impacts. In response to this, the Reserve helped establish a long-term partnership to address these gaps. A multi-disciplinary team of four institutions has worked together to integrate research, monitoring, education, outreach, and management. The team focusing on submerged aquatic vegetation was recently recognized with a state award for its integrated efforts.

As a result of coordinated outreach and training, many federal and state regulators have an enhanced appreciation of SAV resource values, and the tools to protect them, as evidenced by survey and workshop evaluation results. Also, members of the public are becoming aware that these are not mere "weed beds", but vitally important to fisheries and the Hudson River ecosystem.

Future work will involve monitoring of and communication about change in SAV bed distribution, composition, and function, and the management implications of these changes. Support will continue for a volunteer monitoring program recently established by the SAV team.

Benthic Habitat Protection -- With the invasion of zebra mussels in the Hudson River Estuary, an increase in in-river development projects, and the need to identify critical fish habitat, the Reserve determined there was a need for a comprehensive inventory of the river bottom and its attributes. Associated with this was the need to raise the level of public awareness of the largely invisible river bottom, and to provide decision-makers with tools and information to manage the bottom well.

The Reserve hosted a seminal workshop on river bottom mapping, and several staff have participated in a multi-party, long-term partnership dedicated to building this information and putting it into play in management, education, scientific, and historic preservation arenas. Future projects are likely to include the development of on-line and place-based education tools and exhibits about the river bottom, as well as guidance for river bottom project review.

X. LITERATURE CITED

- Frumhoff, P. C., J. J. McCarthy, J. M. Melillo, S. C. Moser, and D. J. Wuebbles. 2007. <u>Confronting Climate Change in the U.S. Northeast: Science, Impacts, and Solutions</u>. Cambridge, MA: Union of Concerned Scientists.
- Levinton, Jeffrey S., and John R. Waldman, Editors. 2006. *The Hudson River Estuary*. New York: Cambridge University Press.
- National Research Council. 2007. *Mitigating Shore Erosion along Sheltered Coasts*. New York: National Academies Press.
- New York State Department of Environmental Conservation. 2007. *Hudson River Estuary Action Agenda 2005-2009*, Hudson River Estuary Program.
- Yozzo, David J., Jessica L. Andersen, Marco M. Cianciola, William C. Nieder, Daniel E. Miller, Serena Ciparis, and Jean McAvoy. 2005. *Ecological Profile of the Hudson River National Estuarine Research Reserve*. New York State Department of Environmental Conservation.

Appendix 1 Code of Federal Regulations

§ 921.13 Management plan and environmental impact statement development.

- (a) After NOAA approves the state's proposed site and application for funds submitted pursuant to §921.12, the state may begin draft management plan development and the collection of information necessary for the preparation by NOAA of an EIS. The state shall develop a draft management plan, including an MOU. The plan shall set out in detail:
- (1) Reserve goals and objectives, management issues, and strategies or actions for meeting the goals and objectives;
- (2) An administrative plan including staff roles in administration, research, education/interpretation, and surveillance and enforcement;
- (3) A research plan, including a monitoring design;
- (4) An education/interpretive plan;
- (5) A plan for public access to the Reserve;
- (6) A construction plan, including a proposed construction schedule, general descriptions of proposed developments and general cost estimates. Information should be provided for proposed minor construction projects in sufficient detail to allow these projects to begin in the initial phase of acquisition and development. A categorical exclusion, environmental assessment, or EIS may be required prior to construction;
- (7)(i) An acquisition plan identifying the ecologically key land and water areas of the Reserve, ranking these areas according to their relative importance, and including a strategy for establishing adequate long-term state control over these areas sufficient to provide protection for Reserve resources to ensure a stable environment for research. This plan must include an identification of ownership within the proposed Reserve boundaries, including land already in the public domain; the method(s) of acquisition which the state proposes to use—acquisition (including less-than-fee simple options) to establish adequate long-term state control; an estimate of the fair market value of any property interest—which is proposed for acquisition; a schedule estimating the time required to complete the process of establishing adequate state control of the proposed research reserve; and a discussion of any anticipated problems. In selecting a preferred method(s) for establishing adequate state control over areas within the proposed boundaries of the Reserve, the state shall perform the following steps for each parcel determined to be part of the key land and water areas (control over which is necessary to protect the integrity of the Reserve for research purposes), and for those parcels required for research and interpretive support facilities or buffer purposes:
- (A) Determine, with appropriate justification, the minimum level of control(s) required [e.g., management agreement, regulation, less-than-fee simple property interest (e.g., conservation easement), fee simple property acquisition, or a combination of these approaches]. This does not preclude the future necessity of increasing the level of state control;
- (B) Identify the level of existing state control(s):
- (C) Identify the level of additional state control(s), if any, necessary to meet the minimum requirements identified in paragraph (a)(7)(i)(A) of this section;
- (D) Examine all reasonable alternatives for attaining the level of control identified in paragraph (a)(7)(i)(C) of this section, and perform a cost analysis of each; and
- (E) Rank, in order of cost, the methods (including acquisition) identified in paragraph (a)(7)(i)(D) of this section.
- (ii) An assessment of the relative cost-effectiveness of control alternatives shall include a reasonable estimate of both short-term costs (e.g., acquisition of property interests, regulatory program development

including associated enforcement costs, negotiation, adjudication, etc.) and long-term costs (e.g., monitoring, enforcement, adjudication, management and coordination). In selecting a preferred method(s) for establishing adequate state control over each parcel examined under the process described above, the state shall give priority consideration to the least costly method(s) of attaining the minimum level of long-term control required. Generally, with the possible exception of buffer areas required for support facilities, the level of control(s) required for buffer areas will be considerably less than that required for key land and water areas. This acquisition plan, after receiving the approval of NOAA, shall serve as a guide for negotiations with landowners. A final boundary for the reserve shall be delineated as a part of the final management plan;

- (8) A resource protection plan detailing applicable authorities, including allowable uses, uses requiring a permit and permit requirements, any restrictions on use of the research reserve, and a strategy for research reserve surveillance and enforcement of such use restrictions, including appropriate government enforcement agencies;
- (9) If applicable, a restoration plan describing those portions of the site that may require habitat modification to restore natural conditions:
- (10) If applicable, a resource manipulation plan, describing those portions of the Reserve buffer in which long-term pre-existing (prior to designation) manipulation for reasons not related to research or restoration is occurring. The plan shall explain in detail the nature of such activities, shall justify why such manipulation should be permitted to continue within the reserve buffer; and shall describe possible effects of this manipulation on key land and water areas and their resources:
- (11) A proposed memorandum of understanding (MOU) between the state and NOAA regarding the Federal-state relationship during the establishment and development of the National Estuarine Research Reserve, and expressing a long-term commitment by the state to maintain and manage the Reserve in accordance with section 315 of the Act, 16 U.S.C. 1461, and applicable regulations. In conjunction with the MOU, and where possible under state law, the state will consider taking appropriate administrative or legislative action to ensure the long-term protection and operation of the National Estuarine Research Reserve. If other MOUs are necessary (such as with a Federal agency, another state agency or private organization), drafts of such MOUs must be included in the plan. All necessary MOU's shall be signed prior to Reserve designation; and
- (12) If the state has a federally approved coastal management program, a certification that the National Estuarine Research Reserve is consistent to the maximum extent practicable with that program. See §§921.4(b) and 921.30(b).
- (b) Regarding the preparation of an EIS under the National Environmental Policy Act on a National Estuarine Research Reserve proposal, the state and NOAA shall collect all necessary information concerning the socioeconomic and environmental impacts associated with implementing the draft management plan and feasible alternatives to the plan. Based on this information, the state will draft and provide NOAA with a preliminary EIS.
- (c) Early in the development of the draft management plan and the draft EIS, the state and NOAA shall hold a scoping meeting (pursuant to NEPA) in the area or areas most affected to solicit public and government comments on the significant issues related to the proposed action. NOAA will publish a notice of the meeting in the Federal Register at least 15 days prior to the meeting. The state shall be responsible for publishing a similar notice in the local media.
- (d) NOAA will publish a Federal Register notice of intent to prepare a draft EIS. After the draft EIS is prepared and filed with the Environmental Protection Agency (EPA), a Notice of Availability of the draft EIS will appear in the Federal Register. Not less than 30 days after publication of the notice, NOAA will hold at least one public hearing in the area or areas most affected by the proposed national estuarine research reserve. The hearing will be held no sooner than 15 days after appropriate notice of the meeting has been given in the principal news media by the state and in the Federal Register by NOAA. After a 45-day comment period, a final EIS will be prepared by the state and NOAA.

Appendix 2

Memorandum of Understanding among Five New York State Agencies

MEMORANDUM OF UNDERSTANDING

This Memorandum serves as an expression of intent among five parties-in-interest hereinafter called the Signatories: the New York State Department of Environmental Conservation (Lead Agency), the New York State Office of General Services, the Palisades Interstate Park Commission, the New York State Office of Parks, Recreation and Historic Preservation, and the New York State Department of State.

Witnesseth:

WHEREAS, New York State has received a grant from the United States Secretary of Commerce for acquisition, development and operation of certain portions of the Hudson River Estuary (see Appendix A) as the Hudson River National Estuarine Sanctuary (the Sanctuary), and

WHEREAS, the purpose of such grant is to create new opportunities for coordinated Hudson River research and public education (the Program), and

WHEREAS, such Program has wide public support, and

WHEREAS, the Signatories have already evidenced support for such Program through the formation in 1981 of a Hudson River Estuarine Sanctuary Steering Committee which has met regularly to coordinate the efforts of the Signatories in establishing the Sanctuary,

NOW THEREFORE, in consideration of the mutual benefits to be derived from implementing this Program, the Signatories agree to the following:

- 1. The lands described in Appendix $\bf A$ are hereby designated as the Hudson River Estuarine Sanctuary.
- 2. There shall be a Management Plan for the Sanctuary, which Management Plan shall provide a framework for conducting research and educational programs. The Management Plan shall be developed by the Estuarine Sanctuary staff and reviewed by the Steering Committee. Such Management Plan shall set forth compatible and non-compatible uses for each site in the Sanctuary. The Management Plan shall not take effect except upon unanimous approval of the Signatories. The Management Plan shall be reviewed annually and shall be revised as needed, but no revisions shall take place except upon unanimous approval of the Signatories.
- No land ownership and management prerogatives in the Sanctuary shall be changed except as specified in the Management Plan.
- 4. The purpose of the Program is the protection of such lands for use as a natural field laboratory in which to gather data and make studies of the natural and human processes occurring within the hudson River estuary.

- The Signatories shall adhere to the Management Plan in their land ownership and management activities within the Sanctuary.
- 6. Multiple uses of such lands are encouraged to the extent such uses are compatible with the Program and its purpose as expressed in the Management Plan. These areas are being managed to facilitate ecological research and education. Uses and/or levels of use, which are not compatible with the use of the Sanctuary as a natural field laboratory, shall be prohibited or limited to the greatest extent feasible, by the agency having jurisdiction.

7. Management Structure

- a. There shall be a Sanctuary Steering Committee, comprised of one member from each of the Signatories, which shall review the recommendations of Sanctuary Advisory Committees and shall submit them to the agencies having jurisdiction over lands in the Sanctuary. The Steering Committee shall review the Management Plan annually and shall advise the Lead Agency regarding its implementation. The chairman of each Sanctuary Advisory Committee and a representative of the National Oceanic and Atmospheric Administration shall serve as non-voting, ex-officio representatives to the Steering Committee.
- b. There shall be three Sanctuary Advisory Committees appointed by the Lead Agency, in consultation with the Steering Committee, which shall meet regularly to discuss the progress of the Sanctuary and to make recommendations to the Steering Committee.
- c. The Lead Agency shall implement the Program by hiring and directing Estuarine Sanctuary staff, supervise and coordinate implementation of the provisions of the Management Plan, and by receiving and acting upon the recommendations of the Steering Committee.
- d. The Estuarine Sanctuary staff, hired by and reporting to the Lead Agency, is immediately responsible for Program coordination with the agencies having jurisdiction over respective Sanctuary sites.
- 8. No projects shall be carried out on Sanctuary lands without the approval of the agency having jurisdiction over such lands. Such agency shall maintain all facilities built on its lands in furtherance of a project, and shall cooperate with Sanctuary staff in carrying out the Program.
- The Lead Agency and the Department of State shall confer regularly to ensure coordination between the Estuarine Sanctuary Program and the Coastal Management Program.
- 10. This Memorandum shall not be construed so as to preclude additional transfers of property among the Signatories, or to preclude additions of appropriate lands to the Estuarine Sanctuary.

11. This Memorandum shall continue in effect in perpetuity; additional Signatories may join by unanimous approval of existing Signatories, and the Memorandum may be amended or terminated by majority vote of the Signatories at any time. Nothing in this Memorandum shall, however, preclude the unilateral withdrawal of any of the Signatories. In such latter eventuality is understood that the lands of such withdrawing Signatory would be dedesignated from the Sanctuary, and it is understood that the federal Office of Management and Budget will take appropriate action with respect to grant funds as may be indicated by its regulations.

	Signed,
	Department of Emvironmental Conservation
Date \$4/82	Title First & good Com
Date 8/5/82	Office of General Services Black Tank Tandt Title Deputy Communication
Date (7 7 7	Palisades Interstate Park Commission By Title
Date 2/2/82	Office of Parks, Recreation and Historic Preservation By June P. June Title Deputy Commissioner
	Department of State By Unina N
Date_ 3- 2- 32	Title Theorem & Neorth Telescon Services

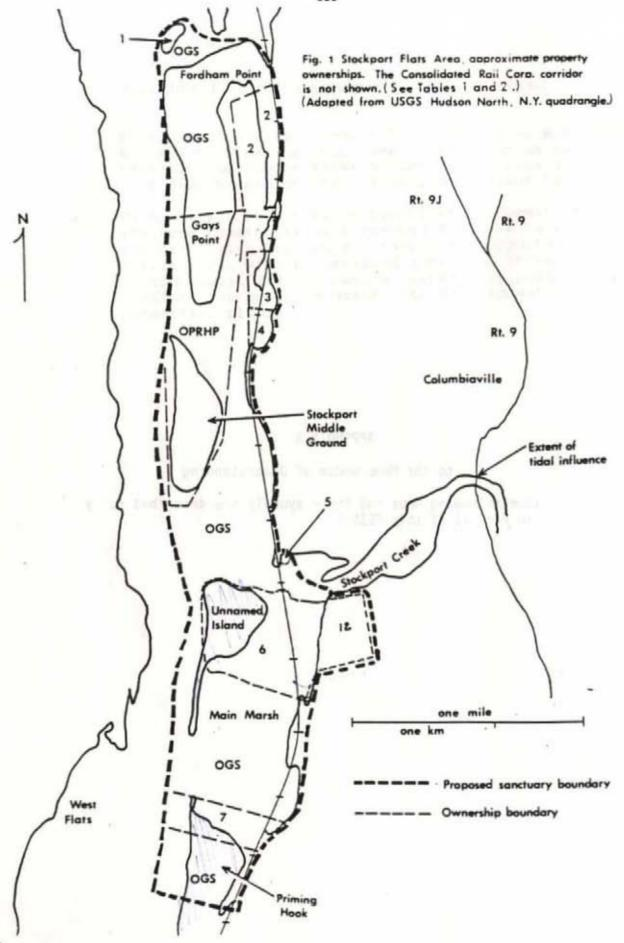
ADDENDUM TO 1982 MEMORANDUM OF UNDERSTANDING

- By act of Congress in the 1986 Coastal Zone Management Act Reauthorization, the name of the program was changed from Hudson River National Estuarine Sanctuary to Hudson River National Estuarine Research Reserve.
- 2. By April 15, 1992 vote of the Steering Committee, local advisory committees were removed from the Reserve's administrative structure. Many other opportunities for public input will be provided under the State Environmental Quality Review, especially public scoping sessions and meetings during the development of site management plans.

APPENDIX A

to the Memorandum of Understanding

(The following maps and their symbols are described fully in Part II of this FEIS.)



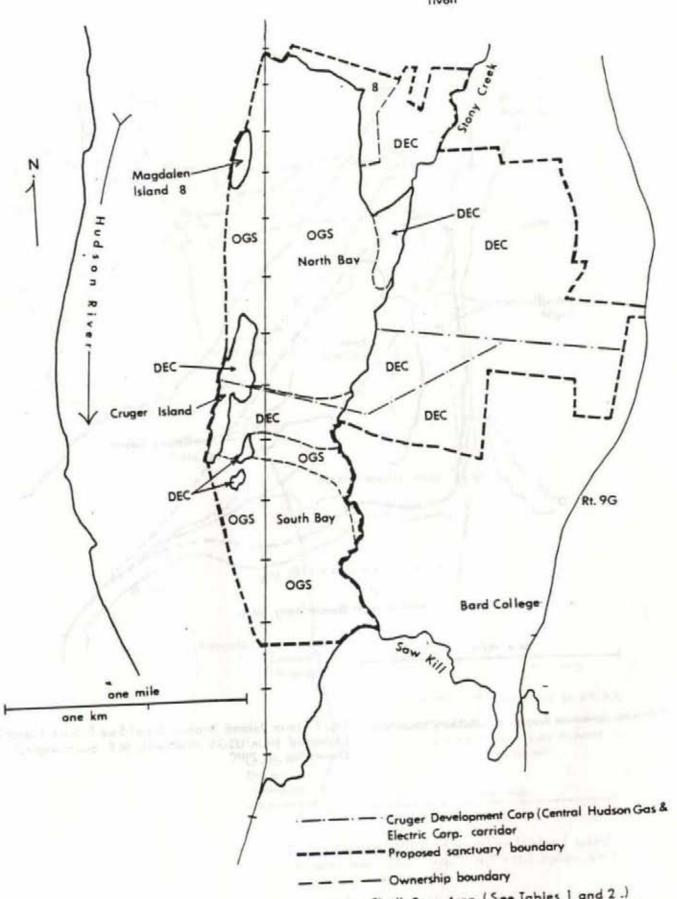
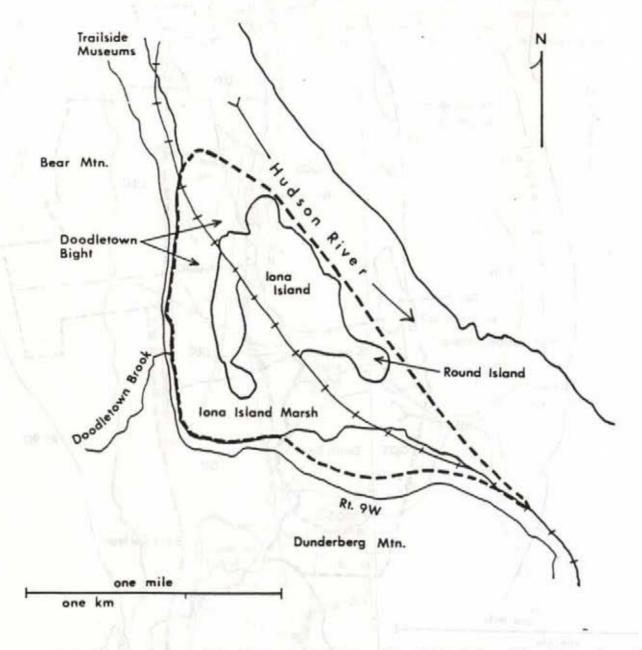


Fig. 2 Tivoli Bays Area. (See Tables 1 and 2.) (Adapted from USGS Saugerties, N.Y. quadrangle.)



---- Proposed sanctuary boundary

Fig. 3 Iona Island Marsh Area (See Tables 1 and 2.) (Adapted from USGS Peekskill, N.Y. quadrangle.) Ownership all PIPC

Fig. 4 Piermont Marsh Area. (See Tables 1 and 2.) (Adapted from USGS Nyack, N.Y.—N.J. quadrangle.)

Appendix 3

Memorandum of Understanding between NYS DEC and NOAA

MEMORANDUM of AGREEMENT

Between

NATIONAL OCEANIC and ATMOSPHERIC ADMINISTRATION

And

NEW YORK STATE DEPARTMENT of ENVIRONMENTAL CONSERVATION

Detailing the State-Federal Roles in the Management of the Hudson River National Estuarine Research Reserve

This Memorandum of Agreement (Agreement) states the provisions for the cooperative management of the Hudson River National Estuarine Research Reserve (the Reserve) in the state of New York, between the New York State Department of Environmental Conservation hereinafter called "the Department" and the National Oceanic and Atmospheric Administration's Office of Ocean and Coastal Resource Management hereinafter called "NOAA".

WHEREAS, this Agreement supersedes the previous Memorandum of Understanding between the New York State Department of Environmental Conservation and NOAA regarding the Hudson River National Estuarine Research Reserve made on 09/26/1989.

WHEREAS, the State of New York has determined that the waters and related coastal habitats of the Hudson River Estuary provide unique opportunities for study of natural and human processes occurring within the estuarine ecosystems of the state, to contribute to the science of estuarine ecosystem processes, enhance environmental education opportunities, and provide scientific information for effective coastal zone management in the State of New York; and

WHEREAS, the State of New York has determined that the resources of the Reserve and the values they represent to the citizens of New York and the United States will benefit from the management of these resources as part of the National Estuarine Research Reserve System (Reserve System); and

WHEREAS, the National Oceanic and Atmospheric Administration has concurred with that finding and pursuant to its authority under Section 315 of the Coastal Zone Management Act of 1972, as amended (CZMA, 16 U.S.C. 1461) and in accordance with implementing regulations at 15 CFR 921.30 has designated the Hudson River National Estuarine Research Reserve; and

WHEREAS, the Department, as the agency designated by the Governor of New York, is responsible for managing the Reserve and acknowledges the value of state-federal cooperation for the long-term management of the Reserve in a manner consistent with the purpose of their designation; and

WHEREAS, the management plan describes the goals, objectives, strategies/actions, administrative structure, and institutional arrangements for the Reserve, including this Agreement and others;

NOW THEREFORE, in consideration of the mutual agreements herein, NOAA and the Department agree to the following:

ARTICLE I: STATE-FEDERAL ROLES IN RESERVE MANAGEMENT

A. Department Role in Reserve Management

The Department shall:

- Be responsible for compliance with all federal laws and regulations, and ensure that the Reserve management plan is consistent with the provisions of the CZMA and implementing regulations;
- Ensure protection of the natural and cultural resources of the Reserve, and ensure enforcement of the provisions of state law, including rules and regulations of the New York State Coastal Management Program;
- Ensure adequate, long-term protection and management of lands included within the Reserve boundary;
- Apply annually for budget, and allocate funds received for Reserve operations, research and monitoring, education and stewardship; and, as necessary, land acquisition and Reserve facility construction;
- Conduct and coordinate research and monitoring programs that encourage scientists from a variety of institutions to work together to understand the ecology of the Reserve ecosystem to improve coastal management;
- Conduct and maintain programs that disseminate research results via materials, activities, workshops, and conferences to resource users, state and local agencies, school systems, general public, and other interested parties;

NOS Agreement Code: MOA-2008-065/7701 NY Agreement # CA00321

- Provide staff, and endeavor to secure state funding for the manager, education coordinator, and research coordinator positions;
- Secure facilities and equipment required to implement the provisions within the Reserve management plan;
- Ensure adequate funding for facilities operation and maintenance;
- Maintain effective liaison with local, regional, state, and federal policy makers, regulators, and the general public;
- Serve as principal contact for issues involving proposed boundary changes and/or amendments to the Reserve management plan;
- Respond to NOAA's requests for information, particularly cooperative agreement
 and grant progress reports and evaluation findings, including necessary actions
 and recommendations, made pursuant to Section 312 of the CZMA; and
- Expend funds in accordance with federal and state laws, the Reserve management plan, and annual funding guidance from NOAA.

B. Federal Role in Reserve Management

NOAA's Office of Ocean and Coastal Resource Management shall:

- Administer the provisions of Sections 315 and 312 of the CZMA to ensure that the Reserve operates in accordance with goals of the reserve system and the Reserve management plan;
- Review and process applications for financial assistance from the Department, consistent with 15 CFR 921, for management and operation, and as appropriate, land acquisition and facility construction;
- Advise the Department of existing and emerging national and regional issues that have bearing on the Reserve and reserve system;
- Maintain an information exchange network among reserves, including available research and monitoring data and educational materials developed within the reserve system; and
- To the extent possible, facilitate use of NOAA resources and capabilities in support of Reserve goals and programs.

C. General Provisions

- Nothing in this Agreement or subsequent financial assistance awards shall obligate either Party in the expenditure of funds, or for future payments of money, in excess of appropriations authorized by law.
- Upon termination of this Agreement or any subsequent financial assistance awards to the Department, any equipment purchased for studies to further this Agreement will be disposed of in accordance with 15 CFR 24.32.
- A free exchange of research and assessment data between the Parties is encouraged and is necessary to ensure success of cooperative studies.

D. Other Provisions

Nothing in this Agreement diminishes the independent authority or coordination responsibility of either Party in administering its respective statutory obligations. Nothing in this Agreement is intended to conflict with current written directives or policies of either Party. If the terms of this Agreement are inconsistent with existing written directives or policies of either Party entering this Agreement, then those portions of the Agreement which are determined to be inconsistent with such written directives and policies shall be invalid; but the remaining terms not affected by the inconsistency shall remain in full force and effect. At the first opportunity for revision of this Agreement, all necessary changes shall be made by either an amendment to this Agreement or by entering in a new superseding agreement, whichever is deemed expedient to the interested Parties. Should disagreement arise on the interpretation of the provisions and/or amendments of this Agreement that cannot be resolved by negotiations at the operating level of each Party, the area(s) of disagreement shall be stated in writing by each Party and promptly presented to a mutually approved mediator for non-binding mediation. If the Parties cannot agree on the choice of a mediator or if the mediation does not resolve the dispute to the mutual approval of the Parties, the Parties are free to pursue any other legal remedies that are available.

ARTICLE II: REAL PROPERTY ACQUIRED FOR PURPOSE OF THE RESERVE

As well as acknowledging the rest of the requirements set forth at 15 CFR 921, the Department specifically acknowledges and will fully comply with conditions set forth at 15 CFR 921.21 (e), which specify the legal documentation requirements concerning the use and disposition of real property acquired for Reserve purposes with federal funds under Section 315 of the CZMA.

ARTICLE III: PROGRAM EVALUATION

The Office of Ocean and Coastal Resource Management Division of NOAA will schedule periodic evaluations of Department performance in meeting the terms of this Agreement, financial assistance awards, and the Reserve management plan. Where findings of deficiency occur, NOAA may initiate action in accordance with the designation withdrawal or interim sanctions procedures established by the CZMA and applicable regulations at 15 CFR 921.40-41.

ARTICLE IV: EFFECTIVE DATE, REVIEW, AMENDMENT AND TERMINATION

- A. This Agreement is effective on the date of the last signature on this Agreement and shall be in effect for ten (10) years, unless terminated sooner as provided in Article IV.C., below.
- B. This Agreement will be reviewed at least every three years by both Parties and may only be amended by the mutual written consent of both Parties.
- C. This Agreement may be terminated by mutual consent of both Parties, or by NOAA if NOAA withdraws designation of the Reserve within the reserve system, pursuant to applicable provisions of the CZMA and its implementing regulations as described under 15 CFR 923 Subpart L, or if NOAA finds that the Department fails to comply with this Agreement. The Agreement may be terminated by the Department with or without cause. Should this Agreement be terminated, reimbursement of unexpended funds from financial assistance awards shall be determined on a pro rata basis according to the amount of work done by the Parties at the time of termination. Additionally, reimbursement for land purchased and facilities constructed with NOAA funds shall be consistent with terms and special award conditions of financial assistance awards.
- D. If any clause, sentence, or other portion of this Agreement shall become illegal, null, or void for any reason, the remaining portions of this Agreement shall remain in full force and effect.
- E. No waiver of right by either Party of any provision of this Agreement shall be binding unless expressly confirmed in writing by the Party giving the waiver.

NOS Agreement Code: MOA-2008-065/7701 NY Agreement # CA0033/

Accepted and Approved for the U.S. Department of Commerce National Oceanic and Atmospheric Administration National Ocean Service

BY: (M) (M)
David M. Kennedy

Director

Office of Ocean and Coastal Resource

Management

Nancy W. Lussier

State of New York

Office of Management and Budget

Accepted and Approved for the

New York State Department of

Environmental Conservation

Services

DATE: 3/23/09

DATE: april 1,2009

Appendix 4

Agency Roles in the Administration and Operation of the Hudson River NERR

APPENDIX 4

AGENCY ROLES in the ADMINISTRATION and OPERATION of the HUDSON RIVER NERR

Agency Roles

Operation and management of the Hudson River National Estuarine Research Reserve (HRNERR) programs and sites occurs through the cooperative efforts of five state agencies and the National Oceanic and Atmospheric Administration (NOAA). State agencies involved are the New York State Department of Environmental Conservation (DEC), the lead agency; the NYS Office of Parks, Recreation, and Historic Preservation (OPRHP); the NYS Department of State (DOS); the NYS Office of General Services (OGS), and the Palisades Interstate Park Commission (PIPC).

Management structure for the reserve was established in a comprehensive 1982 Memorandum of Understanding (MOU) among the five state agencies. The MOU established multilateral intent to support and implement the reserve program. It also established common policies for management of lands in the reserve:

The purpose of the program is to protect lands in the reserve for use as a natural field laboratory in which to gather data and make studies of the natural and human processes occurring within the Hudson River Estuary.

The state agencies involved shall adhere to the management plan in their land ownership and management activities in the reserve.

Multiple uses of lands in the reserve are encouraged to the extent that they are compatible with the program and the reserve's purpose as expressed in the management plan. These areas are being managed to facilitate ecological research and education. Uses and/or levels of use which are not compatible with use of the reserve as a natural field laboratory shall be prohibited or limited to the greatest extent feasible by the agency having jurisdiction.

No projects shall be carried out on reserve land without the approval of the agency having jurisdiction over such lands. Such agency shall maintain all facilities built on its land in furtherance of a project and shall cooperate with reserve staff in carrying out the program.

National Oceanic and Atmospheric Administration (NOAA)

The National Oceanic and Atmospheric Administration (NOAA) has lead responsibility within the U.S. Department of Commerce for administering the NERR program. Once a reserve has been designated, NOAA's role is to provide oversight and partial funding for development, land acquisition, operations and management, research, monitoring and education and interpretation. NOAA also conducts periodic evaluations of program operation and management under the Coastal Zone Management Act (CZMA) Section 312.

NOAA may provide financial assistance to coastal states to acquire, develop and operate national estuarine research reserves and to support educational and interpretive activities. Research and monitoring funds are available to all qualified public and private individuals and institutions. More detailed information on these awards can be found in the Federal Register 15 CFR Part 921. Availability of funds in all categories is contingent upon annual congressional appropriations for federal assistance to states under Section 315 of the CZMA.

NOAA conducts periodic performance evaluations of a reserve at least once every three years, and evaluations may be conducted more frequently if necessary. These evaluations are required by sections 312 and 315 of the CZMA and follow the evaluation procedures described in Section 312. Evaluations may assess all aspects of reserve operation and management, or they may focus on selected issues. Evaluations also may examine whether a reserve is in compliance with National Estuarine Research Reserve System (NERRS) designation regulations and whether the operations and management of the reserve are consistent with the mission and goals of NERRS and the NOAA state MOU.

NOAA officials conduct the performance evaluations, and, when appropriate, NOAA may request federal and non-federal experts to participate in the evaluations. Performance evaluations are conducted according to procedural and public participation provisions of CZMA regulations.

If performance evaluations reveal that the operation and management of the reserve is deficient or the research is inconsistent with NERRS research guidelines, the eligibility of the reserve for federal financial assistance may be suspended until the situation is remedied. If major deficiencies are not remedied within a reasonable amount of time, NOAA may initiate a process to withdraw the designation of the reserve.

New York State Department of Environmental Conservation (NYSDEC)

The overall administration and coordination of the reserve program is the responsibility of NYSDEC, the proprietary agency for parts of three reserve sites. NYSDEC was created in 1970 under New York State Environmental Conservation Law (ECL) primarily by bringing together the natural resource management function of the former Conservation Department with certain environmental protection functions that were formerly in the Health Department. Title 3 of the ECL details the general functions, powers, duties and jurisdictions of the department and commissioner. Services are delivered through nine regional headquarters and numerous sub-offices.

NYSDEC's environmental protection and natural resources management services are organized in the Albany central office into the Offices of Natural Resources, Environmental Quality and Hazardous Waste Remediation. The Office of Natural Resources, headed by a deputy commissioner and an assistant commissioner, includes the divisions of Fish, Wildlife and Marine Resources, Lands and Forests and Minerals. All of NYSDEC's land-management activities are conducted by the Natural Resources program. Most statewide water, air, solid waste, hazardous waste, fish and wildlife, wetlands, marine resources and forestry permits are administered by NYSDEC's Division of Regulatory Affairs. Since 1990, the reserve program has been housed in NYSDEC's Division of Fish, Wildlife and Marine Resources, in the Bureau of Marine

Resources, under the Marine Habitat Protection Section. Reserve staff report through the NYSDEC Region 3 Natural Resources supervisor.

As lead agency, NYSDEC is the principal state contact with NOAA for the reserve program, as well as the recipient agency for NOAA capital development, operations, education and monitoring awards. NYSDEC hires and directs reserve staff and carries out the reserve programs in education, research and monitoring, resource protection and stewardship and estuary training; operates the Norrie Point Environmental Center headquarters; prepares the reserve management plan; coordinates implementation of the reserve management plan; maintains records related to grants; prepares reports, and reviews management-plan policies. NYSDEC participates in the development and implementation of management plans and manages land under its jurisdiction in conformance with this plan. NYSDEC is responsible for assisting other agencies in developing and reviewing management plans related to reserve lands they maintain and effecting changes in these plans through input from reserve staff. NYSDEC actions undertaken within New York's coastal zone area must be consistent with state coastal management policies.

NYSDEC administers the following state lands within the reserve: 595 acres at Stockport Flats, 752 acres at Tivoli Bays and 71 acres at Piermont Marsh.

New York State Office of Parks, Recreation and Historic Preservation (OPRHP)

The New York State Office of Parks, Recreation and Historic Preservation (OPRHP) was established in 1970 under New York State Parks, Recreation, and Historic Preservation Law. Article 3 of this law details the powers and authority of the office and the commissioner. The prime responsibility of OPRHP is to operate and maintain a system of parks and historic sites and to meet recreational needs of the public. Overall, OPRHP's administrative and operational functions are focused on four main program areas: administration, park operations, recreational services and historic preservation. The agency also is responsible for administering the Navigation Law throughout the state. OPRHP is organized into 12 regions statewide, including one that includes New York lands in the Palisades Interstate Park.

OPRHP's responsibility in the reserve is to manage lands under its jurisdiction at Tallman Mountain State Park, Bear Mountain State Park and Hudson River Islands State Park in conformance with this management plan and to participate in management planning. The OPRHP Taconic Region also partners with NYSDEC in the operation and maintenance of the Norrie Point Environmental Center, an OPRHP building located in the Margaret Lewis Norrie State Park.

OPRHP administers 193 acres of state lands at Stockport Flats, in addition to lands described below under the Palisades Interstate Park Commission (PIPC).

Palisades Interstate Park Commission (PIPC)

The Palisades Interstate Park Commission (PIPC) manages more than 80,000 acres of park land in northern New Jersey and southeastern New York, which comprise one of the 12 OPRHP regions. The PIPC is a private governing body established by interstate compact and supported by public funds from both states. Legal authority to administer PIPC lands in New York derives from the Parks, Recreation, and Historic Preservation Law and the interstate compact.

PIPC's responsibility to the reserve is to manage lands under its jurisdiction in conformance with this management plan and to participate in management planning. PIPC administers state lands at two reserve sites, including 556 acres at Iona Island and 871 acres at Piermont Marsh.

Office of General Services (OGS)

The New York State Office of General Services (OGS) was created in 1960 as a successor to the State Land Office. The Division of Land Utilization within OGS operates under the provisions of the New York State Public Lands Law. Through the division, OGS conducts public auctions of real property and issues permits related to real property conveyances, as well as grants, leases, and easements for the sale and use of state lands acquired for all state purposes except transportation. OGS has jurisdiction over all sovereign lands that are now or were formerly under water, including a considerable acreage in the reserve, some of which will be transferred to NYSDEC and OPRHP.

OGS administers the following state lands within the reserve: 532 acres at Stockport Flats, 820 acres at Tivoli Bays and 75 acres at Piermont Marsh.

Department of State (DOS)

The New York State Coastal Management Program (CMP), administered by the Department of State's Division of Coastal Resources and Waterfront Revitalization, was established pursuant to the federal Coastal Zone Management Act of 1972 and the State Waterfront Revitalization and Coastal Resources Act of 1981 (WRCRA). These acts call for the coordinated and comprehensive exercise of governmental authority over land and water uses in the coastal zone for the purpose of preserving and using coastal resources and promoting economic development. In part, the acts provide that all state and federal actions in the coastal zone will comply with 44 coastal policies. These policies are set forth in the State Coastal Management Program Final Environmental Impact Statement. The coastal policies, attendant guidelines and existing federal and state environmental and resource management laws provide the objectives and standards for the program.

The WRCRA requires that "actions directly undertaken by state agencies within the coastal area...shall be consistent with the coastal policies of this Article." This provision of law together with the State Environmental Quality Review Act--a statewide environmental review law for state and local actions--ties together the programs of state agencies by binding their decision-making actions to the coastal policies.

DOS is involved in implementation of this management plan through staff participation on management-planning teams. DOS's review of federal and state actions and their consistency

determinations help insure that the objectives of the reserve management plan are not preempted by federal agency actions. Also, DOS designated all four reserve sites as significant coastal fish and wildlife habitats. Detailed narratives of natural resources and features exist for these habitats. These narratives are used for consistency determinations, and they include recommendations for resource protection and listings of activities that would negatively affect these resources.

Appendix 5

Staff Duties and Organizational Charts for the Hudson River NERR

APPENDIX 5

STAFF DUTIES and ORGANIZATIONAL CHARTS for the HUDSON RIVER NERR

RESERVE STAFF ROLES

Management Staff

Reserve Manager (1 FTE, NYS Civil Service position, NYS funding) - Manage Hudson River National Estuarine Research Reserve's (HRNERR) education, research and stewardship programs, develop and supervise staff, build and maintain partnerships, oversee facilities development and serve as primary liaison and spokesperson for the program.

Administrative and Stewardship Coordinator (1 FTE, contractual, NYS Hudson River Estuary Program funding) - Coordinate administration of federal, state and private grants related to reserve programs, including preparation of new grant applications and extension/change of budget requests and maintenance of fiscal tracking system. Also coordinate site stewardship, resource protection and maintenance activities at Nutten Hook, Stockport Flats and Piermont Marsh sites.

Research Staff

Research Coordinator (1 FTE, contractual, NOAA funding. NOTE: until 10-07, was a NYS Civil Service position funded by NYS General Fund) - Manage and develop research and monitoring programs, facilities and equipment; supervise research staff and promote partnerships, awareness of the research program and use of the scientific information by scientists, educators and managers.

Research Assistant (1 FTE, contractual, NOAA funding. NOTE: This position is now vacant because funding was reallocated to support the Research Coordinator) - Conduct the NERRS Systemwide Monitoring Program, including deployment and maintenance of field equipment, data collection, wet chemistry, weather station operation, annual review and submission of all data to NOAA, creation and maintenance of relational databases, data analysis, laboratory oversight and supervision of the part-time Research Assistant.

Research Associate (half-time, contractual, federal funding) - Assist the Research Assistant with all aspects of the water-quality monitoring program, including deployment and maintenance of field equipment, wet chemistry, weather station operation and data entry.

Education Staff

Education Coordinator (1 FTE, NYS Civil Service position, federal funding) - Manage and develop education and interpretive programs, facilities and equipment; supervise education staff, and promote partnerships, awareness of the education program and translation of scientific

information for general public, formal-education and informal-education audiences.

Education Assistant (1 FTE, contractual, NOAA funding) - Support and enrich HRNERR education programs; deliver canoe-program series and other programs for the general public, formal education groups and other special-interest groups; research and contribute to education exhibits and publications; maintain web sites; train and supervise SCA interns, and provide graphic-design expertise.

SCA Education Intern (10 months, contractual, 50% NYS and 50% NOAA funding) - Support HRNERR education programs and staff the Tivoli Bays Visitor Center.

SCA Education Intern (5 months, contractual, 50% NYS and 50% NOAA funding) - Support HRNERR education programs, especially the public field programs.

Training Staff

Estuary Training Program Coordinator (1 FTE, contractual, NOAA funding) - Develop and oversee the Coastal Training Program, including organization of a steering committee, market analyses and needs assessments, development of strategic and marketing plans and delivery of estuary training programs and products, including coastal decision-maker workshops, issue forums and guidance documents.

Stewardship Staff (See also Administrative Staff)

SCA Stewardship Intern (10 months, contractual, NOAA funding) - Support HRNERR stewardship programs, including invasive species education and management, visitor impact assessment and public outreach.

Site Stewards - Where feasible, site stewards will live at reserve sites in exchange for site patrolling and assistance with public outreach. Stewards, by patrolling sites and living on site, will provide a steady state presence to discourage inappropriate patterns of public use. A forest ranger currently lives at the Pinkowski House at Nutten Hook (part of the Stockport Flats component). The reserve manager has the primary role in selection of a site steward.

Hudson River Estuary Program Staff

Habitat Restoration Coordinator (1 FTE, contractual, NYS funding) - Assess habitat restoration opportunities in tidal wetlands, modified shorelines, tributary streams and submerged habitats; prepare restoration program guidelines and a plan for habitat restoration in the Hudson River estuary; provide technical assistance to agencies and municipalities, and evaluate the feasibility of restoring priority sites on the Hudson River Estuary.

Benthic Habitat Coordinator (1 FTE, contractual, NYS funding) - Coordinate the benthic mapping program, including determination of appropriate technologies to map benthic substrates and to define and characterize key estuarine habitats and their flora and fauna, coordination of the design of web-based access to benthic data, response to benthic data and information

requests and oversight of contracts related to mapping project.

Maintenance

Maintenance Assistant (half time, NYS Civil Service seasonal position, NYS funding) - Perform janitorial and light maintenance duties at Norrie Point Environmental Center. State agencies will be responsible for maintenance tasks identified in the management plan on lands over which the agency has jurisdiction or has been delegated authority through management agreement. These tasks may include custodial, landscape management, site posting and other related duties.

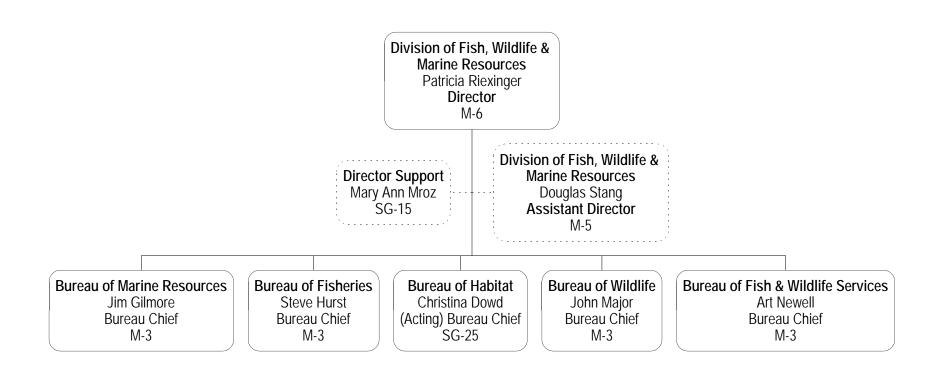
Volunteers

At a future date, a volunteer program may be started to help support interpretive activities at the Norrie Point Environmental Center, the Tivoli Bays Visitor Center and the NERR sites, as well as stewardship and resource protection activities undertaken by the reserve.

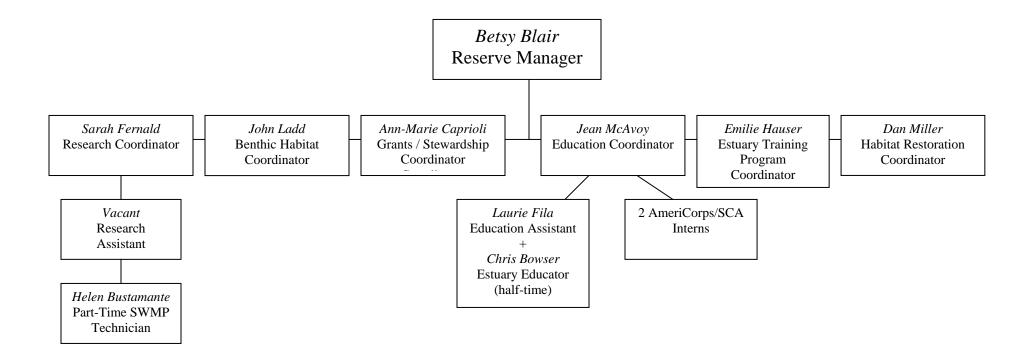
ORGANIZATIONAL CHARTS

The organization of the Hudson River NERR staff is depicted in the first attached organization chart. NYSDEC is a matrix of regional and program offices. On a regional basis, the Hudson River NERR, as the regional Marine program, reports to the NYSDEC Region 3 Office through the natural resources supervisor in the second attached chart. On a programmatic basis, the Hudson River NERR reports to the NYSDEC Division of Fish, Wildlife and Marine Resources through the Bureau of Marine Resources, in the last attached chart.

Division of Fish, Wildlife & Marine Resources



Hudson River National Estuarine Research Reserve



Appendix 6

Memorandum of Understanding between NYS DEC and NYS Office of Parks, Recreation, and Historic Preservation Regarding Norrie Point Environmental Center

A. Original Memorandum (December, 2006)

B. First Amendment of MOU (June, 2009)

MEMORANDUM OF UNDERSTANDING

BETWEEN

THE NEW YORK STATE DEPARTMENT OF ENVIRONMENTAL CONSERVATION

AND Office of Parks, Recreation and Historic Preservation

MEMORANDUM OF UNDERSTANDING

THIS AGREEMENT made by and between the People of the State of New York, acting by and through the Commissioner of the New York State Department of Environmental Conservation, with offices at 625 Broadway, Albany, New York, 12233 (hereinafter "DEC") and the People of the State of New York, acting by and through the Commissioner of Parks, Recreation and Historic Preservation, with offices at Agency Building 1, Empire State Plaza, Albany, New York 12238 (hereinafter "PARKS").

WITNESSETH:

WHEREAS, PARKS has jurisdiction over certain lands in the Town of Hyde Park, County of Dutchess and State of New York, known as the Norrie Point Inn within the Margaret Lewis Norrie State Park as described in Schedule A attached hereto; and,

WHEREAS, pursuant to Section 3.09(2) of the Parks, Recreation and Historic Preservation Law ("PRHPL"), PARKS is authorized to directly or indirectly operate and maintain New York State historic sites, parks, parkways and recreational facilities by contract, lease or license; and,

WHEREAS, pursuant to PRHPL Section 3.09(6), PARKS' mission includes encouraging, promoting, and engaging in cooperative recreational, educational, historic and cultural activities, projects and programs undertaken by any federal, state or local governmental agency or private philanthropic or non-profit interest for the benefit of the public; and,

WHEREAS, PARKS and DEC recognize the need and desirability for public ownership and use of the Norrie Point Inn property as a component of the statewide and regional park system, and as an environmental center for Hudson River Estuary studies; and,

WHEREAS, DEC has formally expressed its desire, ability and intent to fund the renovation of the Norrie Point Inn, and operate and maintain facilities for research, education, stewardship, and recreational purposes, as described in the Concept and Operations Plan ("Plan") in Schedule B, hereinafter attached and hereby made a part of this Agreement; and,

WHEREAS, DEC is willing to convey, and have PARKS expend, \$1,700,000 for the renovation, development and improvement of the Norrie Point Inn pursuant to the Plan.

NOW, THEREFORE, in consideration of the mutual covenants and conditions hereinafter set forth, PARKS and the DEC hereby agree as follows:

1. TERM:

- a. This instrument shall not take effect until it has been approved by both parties and shall remain in effect for a period of Twenty (20) years, with an option for DEC to renew the agreement for an additional Fifteen (15) years.
- b. During the initial 20 years of the Agreement, PARKS shall only exercise its right to terminate this Agreement if DEC is in default of a material term of this Agreement. Before exercising its right to terminate this Agreement, PARKS agrees to give the DEC notice of the default and a reasonable period of time to cure the default.
- c. During the initial 20 years of the Agreement, DEC shall only exercise its right to terminate this Agreement if PARKS is in default of a material term of this Agreement. Before exercising its right to terminate this Agreement, DEC agrees to give PARKS notice of the default and a reasonable period of time to cure the default.

2. DEC RIGHTS:

- a. The Norrie Point Inn will serve as a joint facility with both a DEC and OPRHP presence. Other than the apartment, classroom, and office space as delineated as PARKS jurisdiction on Schedule A (hereinafter "Parks Property"), the DEC shall have the right to use, occupy and possess the property as shown on Schedule A (hereinafter the "Subject Property"), for the term of this Agreement for research, education, stewardship, and recreational uses in accordance with Schedule B, subject to the terms and conditions of this Agreement. DEC shall occupy the building on or around October 1, 2006, or whenever the building receives a certificate of compliance.
- This Agreement shall not be assigned, transferred or otherwise disposed of without the prior written approval of PARKS.
- c. With the prior consultation and written approval of PARKS, which shall not be unreasonably withheld, DEC may establish fees for access to or for use of the Subject Property.

3. DEC REPRESENTATIONS:

a. The DEC agrees that all future actions involving the change of use, development, improvement or structural alteration of the Subject Property shall require the prior written approval of PARKS, which shall not be unreasonably withheld. Such prior written approval shall not be required for routine maintenance of the Subject Property by the DEC.

- b. The DEC agrees to provide PARKS with \$1,700,000 of the cost for renovating the Norrie Point Inn according to Schedule B. Funds will be provided by DEC to PARKS via a sub-allocation. A portion of these funds (\$825,000) must be expended by September 30, 2006. The remaining funds (\$875,000) must be expended by May 31, 2007. Funding shall be used for roof repairs, demolition of existing exhibits, installation of new interior partition walls, rehabilitation of existing laboratory, refinishing of interior surfaces, reconfiguration of front and rear entrances, installation of accessible restrooms, and upgrading of building mechanical, electrical, and plumbing systems.
- c. The DEC shall procure, at the DEC's own cost and expense, any and all permits, licenses and approvals necessary for the legal operation of the Subject Property, and shall be solely liable for any costs or fees associated therewith.
- d. The DEC, in its building operation, shall not alter any historic elements of the Subject Property, without prior assessment by and consultation with the PARKS Field Services Bureau and written approval by PARKS.

4. PARKS REPRESENTATIONS:

- a. PARKS shall develop in consultation with DEC and submit to DEC for its review and approval, which shall not be unreasonably withheld, all plans for the construction, installation and modification of all facilities and improvements to the Subject Property. PARKS shall be responsible for compliance with applicable Building Code requirements and shall provide copies of all building permits and approvals to DEC.
- b. PARKS shall act as lead agency for meeting the requirements of the State Environmental Quality Review Act (SEQR) in connection with the renovation of the Subject Property. The DEC shall not undertake any development of the Subject Property, apart from in-kind replacement and maintenance activities, until PARKS has complied with SEQR.
- c. PARKS shall provide DEC with financial reports every six months on the status of construction expenditures. Such reports shall include details on project expenditures by the following federal cost categories: equipment, supplies, contractual and construction. Reports shall be provided August 1, 2006 for January through June, 2006; February 1, 2007 for July through December, 2006; and August 1, 2007 for January through June, 2007.
- d. PARKS agrees that it will lease, let, and allow subleasing of the apartment and north classroom only to such tenants who it reasonably expects will not interfere or otherwise negatively impact on the DEC's use of the Subject Property. All agreements with respect to such uses or letting shall include language addressing activities and uses and the requirement to avoid such interference or negative impact.

5. PARKS RIGHTS:

 a. PARKS hereby retains all rights, over the Parks Property as described supra in paragraph 2a.

6. OPERATION AND MAINTENANCE:

- a. DEC and PARKS shall share the cost of and responsibility for the operation, maintenance, security and administration of the Norrie Point Inn in accordance with Schedule B. PARKS shall maintain the exterior of the Norrie Point Inn in a safe condition suitable for passive recreation or for other uses as may be agreed to by the parties.
 - b. DEC shall maintain the interior of the Subject Property and any externally located research equipment that supports DEC research or educational programs in a safe condition suitable for research, education, public visitation according to Schedule B.

7. IMPROVEMENTS AND ALTERATIONS:

- a. All improvements to the Norrie Point Inn, including the Subject Property, which are structural in nature or attach to the realty, shall become the property of PARKS upon installation. Other improvements, the removal of which will not cause damage or which are not attached to the realty, shall be removed by the DEC upon termination or expiration of this Agreement.
- b. It is understood and agreed by and between the parties that during the initial term of this Agreement and any extensions thereof, that, with the prior written approval of PARKS, which shall not be unreasonably withheld, DEC may make minor alterations or installations, including but not limited to carpeting, window treatments, exhibits, telephone or other communications lines.
- 8. USE OF SUBJECT PROPERTY: The Subject Property shall be used primarily for recreational, educational, research and conservation purposes. Other compatible uses will be considered on a limited basis. Traditional passive recreational uses of the Property by the public shall not be unduly restricted or prohibited.

9. RECORD KEEPING AND ACCOUNTING:

- a. The DEC and PARKS shall each maintain separate accounting and fiscal records of all receipts and expenditures of funds in connection with the operation, maintenance and administration of the Norrie Point Inn.
- b. If and when user fees are established for use of the Subject Property and the classroom as arranged by the DEC, these shall be deposited in a PARKS special account dedicated to operation of the Norrie Point Environmental Center.

10. ACCESS:

- a. Duly authorized officers or employees of PARKS shall have access to the Subject Property at all times for the purpose of making repairs and improvements and to ensure compliance with all terms of this Agreement. PARKS, in exercising its rights under this Clause, shall not unreasonably interfere with DEC's access, use and occupancy of the Subject Property.
- b. PARKS will provide DEC with sufficient sets of keys for access to the building and any systems it may need to operate and maintain the Subject Property.
- 11. UTILITY EASEMENTS: PARKS and the DEC acknowledge that utility easements may need to be granted to utilities in the future to serve the needs of the Subject Property and other purposes. PARKS agrees to cooperate with the DEC to provide the necessary documents, easements and grants as permitted by law. PARKS furthers agrees to require that such installations are constructed in such a way that prevents damage to improvements installed by the DEC, or to mitigate any unavoidable damage to DEC improvements by requiring restoration of such DEC improvements as part of the work.
- 12. SIGNAGE: The Subject Property shall be known as the Norrie Point Environmental Center within the Margaret Lewis Norrie State Park. All signs, publications and other materials shall identify the Subject Property as owned by PARKS and operated by the DEC under a cooperative agreement with PARKS. The Parties agree that the name of the Subject Property may be changed upon mutual consent of the parties. Exhibit A shall serve as a guide for the production of signs.
- 13. NOTICES: All notices pertaining to this Agreement shall be in writing delivered to the parties by hand, by commercial express courier service, by United States Express Mail, or by certified United States mail, postage prepaid, addressed to the parties at the addresses set forth below or such other address as the parties may designate by notice. All notices shall be deemed given when received. Notices shall be addressed as follows:

To DEC:

Director of Operations
NYS Department of Environmental Conservation
625 Broadway
Albany, NY 12233
ATT: Michael Turley, and
Reserve Manager

NYS Department of Environmental Conservation

Before fall, 2006: Bard College Field Station, Annandale, NY 12504

After fall, 2006:

Norrie Point Environmental Center, Staatsburg, New York 12580

To PARKS:

NYS Office of Parks, Recreation & Historic Preservation

P.O. Box 308

Staatsburg, NY 12580 Attn: Regional Director

14. GENERAL:

- a. The parties agree, to the extent permitted by applicable laws and regulations, whenever the consent or approval of a party is required by this Agreement to not unreasonably withhold or delay any consent or approval required by this Agreement.
- b. Should the parties deem any provision(s) of Schedule B unacceptable, or should future modifications of Schedule B be warranted, the parties shall cooperate to the utmost to negotiate provisions satisfactory to each. Upon written approval by both parties, the revised Schedule B shall supersede the attached Schedule B.
- 15. Executory Clause: In accordance with Section 41 of the State Finance law, DEC shall have no liability under this Memorandum of Understanding to Parks or to anyone else beyond funds appropriated and available for this Memorandum of Understanding.

Signature Page Follows

IN WITNESS WHEREOF, the parties have caused these presents to be executed on the day, month and year appearing below their respective signatures.

NYS Depa	artment of Environmental Conservation
Ву	any Ofuse
Name:	Nancy Lussier
Title:	Director of Management and Budget Services
Date:	UKC 1 9 2006
	k State Office of Parks, Recreation
Ву (Kerlinde
Name:	Christopher Pushkarsh
Title:	Executive Deputy Commissioner
_	17 -00

SCHEDULE A

DESCRIPTION OF THE NORRIE POINT INN

The former Norrie Point Inn exists within the Margaret Lewis Norrie State Park in the Town of Hyde Park, in Dutchess County, New York. The building is a large stone Civilian Conservation Corps-era building that was built on a south- and east-facing promontory on the Hudson River. The structure was expanded in the 1970s, and now includes approximately 11,000 square feet.

Figure 1 depicts the Norrie Point Inn. The north classroom, PARKS office, and apartment shall be the domain of PARKS, and the remainder shall be the domain of DEC. In addition, DEC shall have exclusive use of the garages and outbuildings immediately north of the Norrie Point Inn to use for storage of field equipment, boats, and other research and educational equipment.

FIGURE 1 - PAGE 9

SCHEDULE B

CONCEPT AND OPERATIONS PLAN FOR THE NORRIE POINT ENVIRONMENTAL CENTER

I. INTRODUCTION

The New York State Department of Environmental Conservation (DEC) will partner with the New York State Office of Parks, Recreation, and Historic Preservation (PARKS) to renovate the Norrie Point Inn and operate the Norrie Point Environmental Center (the ENVIRONMENTAL CENTER) in the Margaret Lewis Norrie State Park, Taconic Region for research, education, stewardship, and recreational purposes.

II. PURPOSE OF NORRIE POINT ENVIRONMENTAL CENTER

The ENVIRONMENTAL CENTER will be operated as a center for research and education activities designed to improve stewardship and science-based management of the Hudson River Estuary. The lead operating program will be DEC's Hudson River National Estuarine Research Reserve program (the Research Reserve), with its associated education, training, stewardship, research and monitoring functions. The ENVIRONMENTAL CENTER will be used to train managers and decision-makers who will better manage resources of the Hudson River Estuary and its watershed, engage teachers who will educate people about the estuary ecosystem and human setting, attract scientists who will perform work that is relevant to management, and provide opportunities to students and the public to learn about their important role in conservation of the estuary.

In addition, the site will remain a small conference center with river-related exhibits. It will also become part of a network of over 27 facilities in the National Estuarine Research Reserve System, one of over 20 Hudson River Estuary Program Learning Centers, and an affiliate of the Beacon Institute for Rivers and Estuaries.

III. RENOVATION

The renovation will include roof repairs, structural repairs necessitated by water and ice damage, demolition of existing exhibits, installation of new interior partition walls, replacement of degraded exterior siding, rehabilitation of existing laboratory, refinishing of interior surfaces, reconfiguration of front and rear entrances, installation of accessible restrooms, installation of a classroom, installation of telephone and other communications lines, and the replacement of building mechanical, electrical, and plumbing systems.

Associated renovation and repair work on the sea wall and patio shall be accomplished as funding permits.

The Norrie Point Inn was extensively enlarged in the late 1970s and since that time there has not been a sustained program to fund additional capital improvement. This renovation will address long-standing problems caused by initial design deficiencies and deferred maintenance. Replacing the roof system(s) and modernizing the mechanical systems is the primary focus of the proposed rehabilitation. A secondary component of the project will address interior space improvements with a focus on improving building function and modernizing component systems required to facilitate an improved environmental education program.

Due to the historic classification of the building, the proposed renovations will preserve the remaining architecturally significant Civilian Conservation Corps-era building features. The concept plan for this building received a determination of "no adverse effect" by the New York State Historic Preservation Office (SHPO).

Within the limits of the project budget, the project team will also seek to incorporate green building features and requirements of Executive order No.111 that may be interpreted as part of the Reserve's education and training activities.

After the completion of construction drawings and specifications, the Project will be bid competitively in accordance with requirements of New York State Finance Law. At the conclusion of the bid process, the most qualified low bidder will be selected and a contract for the work will be executed.

After the award of a construction contract, a PARKS Taconic Region staff person will be assigned primary responsibilities for the management of construction phase services. It is anticipated that construction phase services will include shop drawing review/approval, meeting coordination, payment application administration, contract/contractor negotiations, field and change order processing, and on-site inspections. The Construction Service Manager (or Director's Representative) will be responsible for coordinating all aspects of the project through completion and involving the Project Team as needed during the process.

IV. OPERATIONS PLAN

A. ADMINISTRATION

1. DEC Role

- Pay for operational expenses as listed below.
- Develop lease arrangements, except for apartment leasing and rear classroom, subject to the approval of PARKS.
- Oversee lessees' compliance with lease agreements, except for apartment and classroom.
- Handle reservations for conference rooms.
- Deposit revenue generated from the facility into PARKS' special account.

2. PARKS Role

 Establish a special account for receiving payments and fees collected by PARKS, associated with use of Norrie Point Environmental Center.

- Approve leases.
- Administer apartment and classroom lease.
- Deposit revenue generated from the apartment and classroom leases into PARKS' special account.
- Pay operating expenses from the special account.

B. PROGRAM DEVELOPMENT

1. DEC Role

- Develop and operate Research Reserve programs & partnerships.
- Develop and fund Research Reserve exhibits.
- Assist PARKS in identifying an entity to lease the north classroom for educational purposes related to the Hudson River Estuary focus of the Center.

2. PARKS Role

 Identify an entity to lease the north classroom for educational purposes related to the Hudson River Estuary.

C. OPERATIONS & MAINTENANCE

1. DEC Role

- Provide for janitorial services, at DEC expense, in the DEC occupied area.
- Maintain interior of structure as a clean, well-ordered space.

2. PARKS Role

- Handle snow removal.
- Handle landscape and lawn care.
- Maintain potable water source.
- Maintain on-site septic system.
- Maintain sea wall, dock, and other exterior surfaces and walkways.
- Maintain parking lot surface.
- Maintain electrical and water service to the building.
- Maintain garage and outbuildings immediately north of the Norrie Point Inn.
- Maintain exterior of Norrie Point Inn.
- Pay monthly services for trash removal from PARKS' special account.
- Require Lessees of the Classroom and apartment to provide for janitorial services, at Lessees expense, in the Lessees occupied area.

D. SECURITY

DEC Role

- Secure and lock windows and doors at end of day, and set intrusion alarm.

2. PARKS Role

- Patrol Norrie Point as part of routine Mills-Norrie Park oversight.
- Maintain the electronic security system and upgrade as necessary.
- Assume full cost of security system operating expenses and pay expenses from PARKS' special account and from another funding source if special account is not sufficient.

E. UTILITIES

1. DEC Role

- Contract with and pay directly to companies for DEC telephone, internet and cable services.
- Assume responsibility for shared costs of oil, propane and electricity as outlined below.

2. PARKS Role

- Contract with and pay directly to companies for PARKS telephone, internet and cable services. These services will not be paid from the PARKS' special account.
- Pay monthly charges for electricity, oil and propane for the facility from the PARKS' special account. PARKS will bill DEC for their share of the operating expenses as outlined below.
- Will not charge DEC or Lessees for potable water use.

F. SHARED OPERATING EXPENSE RESPONSIBILITY

Item	DEC	PARKS
Oil	*	*
Propane	*	*
Electricity	*	

^{*} Responsibility will be based on the percentage of occupied floor space.

Continued on next page

V. FUTURE RENOVATION PLAN

PARKS and DEC will collaborate on the planning for and fund-raising for any future renovations to the Norrie Point Environmental Center and its environs, to potentially include:

Expansion of Existing Building to Accommodate Program Growth -- The existing structure is not adequate to accommodate additional partnerships or program growth, and it may be advantageous to develop space for these uses. This would most likely be accomplished by expanding the existing second story to cover more of the building.

Creation of Living Quarters for Visiting Researchers, Trainees, and Students - Short-term living quarters will be a substantial asset for attracting teachers and resource managers from throughout the Hudson River Estuary to attend multi-day professional development workshops. The Research Reserve also envisions attracting young professionals, post-secondary students, interns, and fellows to undertake projects at the Reserve, and housing is a key inducement.

<u>Additional Research Laboratories</u>, <u>Based on Demand</u> – Renovations to the main laboratory will be sufficient to enable 4-6 people to work simultaneously. However, in the event of future growth in demand for lab facilities, a location and funding for additional facilities may be sought.

Outdoor Storage and Facilities – Future developments may include repairs or new construction to enable storage for canoes and kayaks, and the associated field equipment; racks for drying wet gear; a shed for boats, such as the Reserve's Boston whaler and Carolina skiff; a covered work area on deck to accommodate 30 people; a fish cleaning station on the deck with water supply to support classroom field trips and public fishing.

EXHIBIT A

Norrie Point Environmental Center

Operated by

New York State Department of Environmental Conservation

Through a Cooperative Agreement with the

New York State Office of Parks, Recreation and Historic Preservation

State of New York George E. Pataki, Governor

NYSDEC	OPRHP
Denise Sheehan,	Bernadette Castro,
Commissioner	Commissioner

MEMORANDUM OF UNDERSTANDING

Between

NEW YORK STATE OFFICE OF PARKS, RECREATION & HISTORIC PRESERVATION

And

NEW YORK STATE DEPARTMENT OF ENVIRONMENTAL CONSERVATION

THIS AMENDMENT to an existing Memorandum of Understanding is made by and between the NYS Department of Environmental (hereinafter referred to as "DEC") having offices at 625 Broadway, Albany, NY 12233, and the NYS Office of Parks, Recreation and Historic Preservation (hereinafter referred to as "PARKS") with offices at Agency Building #1, Empire State Plaza, Albany, NY 12238.

WITNESSETH:

WHEREAS, DEC and PARKS entered into a Memorandum of Understanding (MOU) designated as AM05902 in December 2006, for the improvement, operation and maintenance of a portion of Margaret Lewis Norrie State Park known as the Norrie Point Inn; and

WHEREAS, the MOU anticipated that additional funds would become available for additional improvements to the property; and

WHEREAS, DEC has secured additional Federal funds for these purposes and wishes to transfer such funds to PARKS for implementation; and

WHEREAS, Article 3 stated that all future actions involving the change of use, development, improvement or structural alteration of the Subject Property shall require written approval;

NOW THEREFORE, the MOU is hereby amended as follows:

Article 1 is hereby amended to add the following sentence:

a. This Agreement may be amended upon written mutual consent of both parties.

Article 3 is hereby amended to add:

b.1. The DEC agrees to sub-allocate to PARKS an additional \$300,000 to implement selected recommendations of the NYS Energy Research Development Agency's Energy Audit Report for the Norrie Point Environmental Center, for a contract total of \$2,000,000. PARKS will use the funds to insulate the structure, make repairs to the building envelope, install renewable energy features, including solar photovoltaic cells, and install other energy saving devices, including window shades. PARKS agrees to secure reimbursement of the maximum allowable amount from NYSERDA for costs related to installation of the alternative energy components of the improvements.

All other terms and conditions of AM05902, as amended, will remain in full force and effect.

IN WITNESS WHEREOF, this instrument shall not take effect until it has been approved by both parties.

SIGNATURE

AGENCY SIGNATURE

Appendix 7

Letter of Agreement between the NYS DEC and the Village of Tivoli Regarding the Tivoli Bays Visitor Center

COOPERATIVE AGREEMENT

BETWEEN

THE NEW YORK STATE DEPARTMENT OF ENVIRONMENTAL CONSERVATION

AND THE VILLAGE OF TIVOLI

THIS Cooperative Agreement (CA00049), by and between the New York State
Department of Environmental Conservation, hereinafter referred to as "DEC" and the Village of
Tivoli, hereinafter referred to as "Village", provides for the establishment of a cooperative effort
to maintain the Tivoli Bays Visitor Center, hereinafter referred to as "Center", in the Watts
DePeyster Fireman's Hall in the Village of Tivoli.

Witnesseth

WHEREAS, the Village owns and operates the Watts DePeyster Fireman's Hall, and

WHEREAS, DEC's Hudson River National Estuarine Research Reserve, hereinafter referred to as Hudson River Reserve, a program supported by NOAA (National Oceanic and Atmospheric Administration) has occupied the Center and its interpretive exhibits about the Hudson River and the Tivoli Bays at the Watts DePeyster Fireman's Hall since 1996, and

WHEREAS, the Village has provided public access to the Center and its interpretive exhibits, and has maintained the Center, including all electrical and heating utilities, regular maintenance, and all repairs, and

WHEREAS, a major goal of the Hudson River Reserve program is to improve public knowledge of the Hudson River ecosystem, including the Tivoli Bays Reserve, and

WHEREAS, the DEC seeks to install an updated exhibit known as "Doorway to the Bays" at the Center at the Watts DePeyster Fireman's Hall, and

WHEREAS, the DEC intends to continue its efforts to provide staffing, as available, and to update or renew the exhibit as needed for the term of this Agreement, and

WHEREAS, the updated exhibit will continue to share space with the Village's historic

hosecart, and the Village and its library will continue to have access to the closet within the exhibit space for their reasonable storage needs, and

WHEREAS, the Village has acquired land and created the Tivoli Commons Access Trail that leads from the Center to the DEC Tivoli Bays Reserve lands, and

WHEREAS, the DEC and the Village find it mutually beneficial to formalize a long-standing cooperative relationship by entering into this Agreement:

NOW, THEREFORE, in consideration of the mutual benefits to be gained by this cooperative effort, the parties agree as follows:

ARTICLE I: Tivoli Bays Visitor Center

DEC agrees to fund the development of a new exhibit for the Center which is scheduled for completion in the summer of 2003. The Center occupies a 650 sq. ft. room in the historic Watts DePeyster Fireman's Hall, which is listed on the State and National Registers of Historic Sites and is protected by an Environmental Quality Bond Act Covenant.

ARTICLE II: Term

The term of this Agreement shall be five years, with up to three renewals of five years each upon mutual written agreement.

ARTICLE III: Responsibilities of Parties

- (a) DEC responsibilities:
- 1. DEC will require that any exhibit contractors for the Center name the Village as an additional insured on the contractor's liability insurance.
- 2. The DEC self retains as to liability, and will remain liable for damages to the extent provided by law. DEC, to the extent authorized by state law, particularly the Court of Claims Act, shall be responsible for any final judgment of a court of competent jurisdiction which is based upon DEC's negligence or the negligence of its employees, while acting within the course and scope of their employment. In accordance with State Finance Law Section 41, said responsibility of the DEC is limited to the availability of lawful appropriations.

- 3. DEC will maintain an inventory of Center contents that lists the value of each item, and will update the inventory and provide a copy to the Village annually. DEC will ensure that all equipment subject to this Agreement will have tags affixed indicated DEC ownership. DEC will provide instruction to the Village regarding the requirements referred to in Section 111(b)(4).
- 4. DEC acknowledges that the Village will retain use of the room for special events, provided these events do not damage or disrupt the exhibits, and will coordinate scheduling of events with DEC's contact person:

Betsy Blair, Manager (or successor or designee)
Hudson River NERR
NYS DEC
c/o Bard College Field Station
Annandale, NY 12504
845-758-7010

- (b) Village responsibilities:
- The Village will allow access to the Center at no charge by the public and to the DEC's exhibit contractors on a mutually agreeable schedule.
- 2. The Village will continue to be responsible for the maintenance of the Watts DePeyster Fireman's Hall, including the Center, including housekeeping, grounds maintenance, snow removal, building security and the following utilities: water, waste removal, sewer, electricity, heating, and ventilation.
- 3. The Village will identify DEC's role as project sponsor and the National Oceanic and Atmospheric Administration's role as project underwriter of the Center in any press releases, signs, announcements, literature, or any other communications about the Center.
- 4. The Village acknowledges that equipment purchased by the Hudson River Reserve using public funds shall remain DEC property and be subject to the provisions of the federal or state funding source(s) concerning the use and disposition of property.
- 5. The Village will provide liability insurance for the Center at the following levels: \$3 million aggregate and \$1 million per incident. The Village will also carry fire insurance for the building and exhibit, and insurance against theft or loss of the exhibits, equipment, books, and artifacts that comprise the Center. The Village shall provide DEC with a Certificate of Insurance showing DEC and New York State as additional insureds. The Certificate shall provide for a thirty (30) day written notice to DEC in the event of cancellation or material change of coverage. Damage that occurs as a result of DEC negligence will be the responsibility of New York State. These insurance requirements may be satisfied by a general policy carried by the

Village with respect to its properties, with limits and coverage as set forth above, and such policy may be carried through the New York Municipal Insurance Reciprocal or equivalent.

- 6. The Village shall indemnify and save harmless the people of the State of New York, the DEC, its officers, employees, agents, and assigns from all claims, suits, actions, damages, and costs of every name and description resulting from the tortious performance of the services of the Village under this Agreement, and such indemnity shall not be limited by reason of remuneration of any insurance coverage herein provided.
- (c) To the maximum extent permitted by insurance policies or coverages which may be owned or held by the Village or DEC, the Village and DEC, for the benefit of each other, waive any and all rights of subrogation which might otherwise exist.

ARTICLE III: Representatives

Betsy Blair, Reserve Manager (or successor)and Marc Molinaro, Mayor of Tivoli (or successor) are the authorized representatives and will be responsible for the administration of this Cooperative Agreement.

ARTICLE IV: Amendment and/or Termination

- (a) This Cooperative Agreement may be amended with the written approval of both parties.
- (b) Either DEC or the Village may terminate this Agreement for convenience with one year's notice. If the Village terminates without cause, within the initial five-year term of this Agreement, unless the Village agrees to provide reasonably acceptable alternative space at the Village Hall or otherwise in the vicinity of the Village's entrance to walkway to the Bays, the Village will reimburse DEC for the cost of producing the "Doorway to the Bays" exhibit, which DEC represents to be \$140,000, at a diminishing rate that shall be 50% within 24 months, 25% between 25 and 36 months, and 10% between 37 and 60 months, and zero after 61 months.
- (c) Either party may terminate the Agreement for cause. The terminating party will issue a written notice to cure, giving notice of the material breach, and an opportunity to cure of not less than 60 days. Upon a failure to cure within the stated time, or a failure to demonstrate a good faith effort to do so, as determined by the party giving notice, the Agreement may be terminated upon written notice.
- (d) In the event of termination under paragraph (b) or (c), the DEC shall have not less than 60 days to remove the exhibit

ARTICLE V: Notices

All notices required under this agreement shall be mailed by registered or certified mail, return receipt requested to the following addresses:

To the DEC:

New York State Department of Environmental Conservation Division of Fish, Wildlife and Marine Resources 625 Broadway, Albany, New York 12233

cc:

Reserve Manager NYS DEC Bard College Field Station Annandale, NY 12504

To the Village:

Village of Tivoli 86 Broadway, P.O. Box 387 Tivoli, NY 12583

SIGNATURE PAGE

IN WITNESS WHEREOF, the parties hereto have executed this AGREEMENT on the day and year appearing below their respective signatures.

VILLAGE of TIVOLI	STATE of NEW YORK
XIDOW XILLION	Manuel Cherry
(Abthorized Signature)	(Authorized Signature)
Marcus J. Molinaro	PHORECOR OF MANAGEMENT & BUT
(Printed Name and Title)	(Printed Name and Title)
POB0x397	
(Address)	(Address)
T1401, N) 412583	
(City, State, Zip)	(City, State, Zip)
Dated: Airy 8, 2003	Dated: 7/31/03
STATE OF NEW YORK	
COUNTY OF DITCHESS	
On this 8 day of Jory , 2003, 1	before me personally came Marcus Molinaro, to me
	depose and say that he resides at 9 459 Lane
Tylou	, New York, that he is the Mayor of the
Village of Tivoli, the village described here	ein and which executed the foregoing instrument; and
that he signed his NAME thereto by order	of the Village Board.
	100
Gang A	. D. Temo
Notary Public - State	e of New York

NOTARY PUBLIC, STATE OF NEW YORK
No. 5007004
Qualified in Dutchess County
Commission Expires Jan. 19, 20

Appendix 8 Access Details for Hudson River NERR Sites

APPENDIX 8

Access Details for Hudson River NERR Sites

Stockport Flats Access

Lands that comprise the Stockport Flats/Nutten Hook component of the Hudson River National Estuarine Research Reserve (HRNERR) include nearly five miles of shoreline, marshes, islands and peninsulas primarily accessible by boat. The Stockport Flats/Nutten Hook component includes three broad land-ownership/public-use groupings. These are treated separately below and include Nutten Hook, the Hudson River Islands State Park and the Stockport Marshes and Upland Buffer.

<u>Nutten Hook</u> - Nutten Hook is accessible from land via two roads with at-grade railroad crossings. Ferry Road, at the south end of the site, is equipped with an electronic gate and signal. NYS DOT requested to local Columbia County school districts that they not traverse the Ferry Road crossing with school buses as the crossing does not have a sufficient clear zone to safely accommodate a full-sized school bus entering from or exiting to State Route 9J. Ice House Road to the north is a private-grade crossing without signals. Although Ice House Road is currently closed to public traffic due to a hazardous rail crossing (no signal and high-speed trains), there is off-road parking for three cars. Pedestrians may walk onto the site, taking care when crossing the tracks. A small parking area (2-3 cars) is available on Ferry Road, past the row of houses. Visitors may access Nutten Hook via foot trails from Ferry Road.

Permitted uses at Nutten Hook include: nature study, hiking, canoeing, boating and picnicking. Hunting, trapping and fishing also are permitted with a valid state license; a state fishing license is required on tributaries to the Hudson River. Prohibited activities are those identified as threats to the site's sensitive natural and cultural resources and include: camping, swimming, mountain biking, building fires and operating all-terrain vehicles and personal watercraft. Collection of plants, animals, artifacts or any other materials is strictly controlled and requires one or more state and/or reserve permits.

<u>Hudson River Islands State Park</u> - The Hudson River Islands State Park includes Stockport Middle Ground and Gay's Point, both of which may be reached by boat. Several off-site boat launches exist in the vicinity of the site, including public launches at Hudson (four miles south of Stockport Creek on the east shore, open dawn to 10 PM), Catskill (eight miles south on the west shore, open dawn to dusk), Coxsackie (directly across from Nutten Hook, open dawn to dusk) and Athens (seven miles south of Coxsackie).

The section of the Hudson River Islands State Park within the reserve is accessible only by boat. Two L-shaped floating platforms on the west shore of Gay's Point provide docking for six boats; these are in place during the summer season and through September. Primitive toilets, fire rings, grills, picnic tables and a picnic shelter are available at Gay's Point.

Permitted uses at the Hudson River Islands State Park include: nature study, hiking, canoeing, boating, picnicking, camping, and having fires in picnic grills only. Hunting and fishing also are

permitted with a valid state license and a NYS Parks hunting permit issued at Schodack Island State Park. A state fishing license is required on tributaries to the Hudson River. Prohibited activities include: trapping, swimming, mountain biking and operating all-terrain vehicles and personal watercraft. Collection of plants, animals, artifacts or any other materials is strictly controlled and requires one or more state and/or reserve permits. All statewide rules and regulations administered by the Office of Parks, Recreation and Historic Preservation (OPRHP) on public use of land apply.

<u>Stockport Marshes and Upland Buffer</u> - Areas comprising the Stockport Marshes and upland buffer include: the mouth of Stockport Creek, the deltaic island west of the railroad bridge, the dredge spoil island and its associated tidal swamp south of the creek mouth and the large tidal freshwater marsh that lies between Priming Hook and the dredge spoil island. Most of the area is owned by DEC, with a sizeable amount of acreage under the jurisdiction of OGS.

The principal road and boat access point for the site exists just north of the mouth of the Stockport Creek, one mile west of Route 9 at the end of Station Road. Parking space exists for 15 cars east of the railroad line, adjacent to a DEC-maintained ramp for launching small, trailered and car-top boats into Stockport Creek. Access from this ramp to the river channel is limited at low tide, with average water depths of less than six inches, and it is not advisable to launch large, trailered boats due to limited water depths in general and low clearance under the railroad bridge at high tides.

Souther Road, which runs between Route 9 and Station Road, also provides visual access to the site at an overlook maintained by the Town of Stockport. Excellent south and west views from the 130-foot bluff may be had of Stockport Middle Ground and the mouth of Stockport Creek. The parking area associated with the boat ramp at the creek's mouth also provides visual access to a broad sweep of the river for visitors who come to enjoy the view or to bird watch.

The Stockport Marshes and upland buffer are open to the public year-round, dawn to dusk, for a variety of public activities, including nature observation, education, research and recreational activities that do not affect the integrity of the ecosystem and natural resources. Pedestrian access across the railroad bridge spanning Stockport Creek is prohibited and extremely dangerous. The boat launch at the creek mouth is open 24 hours, although its use is tidally restricted. Permitted uses include: nature study, hiking, canoeing, boating and picnicking. Hunting, trapping and fishing also are permitted with a valid state license; a state fishing license is required on tributaries to the Hudson River. Prohibited activities include: camping, swimming, mountain biking, building fires and operating all-terrain vehicles and personal watercraft. Collection of plants, animals, artifacts or any other materials is strictly controlled and requires one or more state and/or reserve permits.

Tivoli Bays Access

The Tivoli Bays are accessible by car via three public roads. A DEC parking area on Route 9G provides parking for up to ten cars and access to a trailhead. A second entrance on Kidd Lane, about a half-mile west of Route 9G, permits vehicle access to a trailhead, the site's network of internal roads and the Stony Creek car-top boat launch. Cruger Island Road provides access to

three small parking areas and to an unimproved trail to Cruger Island via Cruger Neck.

Canoe access to the site is via the Stony Creek canoe launch or the Cruger canoe launch. Small boats and canoes may be launched from the Village of Tivoli's public launch, the Glasco canoe launch at the sewage treatment plant or launches in Saugerties. Small boats (hand-powered only) and canoes entering from the river must travel under any of five small bridges in the railroad berm to gain access to Tivoli north and south bays. Clearance under these bridges is limited at high tides.

The Tivoli Bays Reserve site is contiguous with the Tivoli Bays Wildlife Management Area (WMA), and public use of the site is governed by state WMA regulations, pursuant to Environmental Conservation Law, Article 11. Permitted uses at Tivoli Bays include: nature study, hiking, canoeing, picnicking and mountain biking. Hunting, trapping and fishing are permitted during legal seasons, except as restricted by posted notice. Prohibited activities include: camping (except under permit by the natural resources supervisor), swimming, having fires and operating mechanically powered vessels (except as specifically permitted by posted notice), all-terrain vehicles and personal watercraft. Collection of plants, animals, artifacts or any other materials is strictly controlled and requires one or more state and/or reserve permits.

Also prohibited is vehicular use of roads posted against such use and off-road travel or use of motorcycles, motor scooters, mopeds, trail bikes, snowmobiles or any other motorized vehicles, except as specifically permitted by posted notice. Internal roads are closed to vehicle access during winter and early spring.

Public access is generally prohibited on private lands within the reserve boundary, which are encumbered by conservation easements, including lands at the northern end of Tivoli Bay and the shore lands of Montgomery Place on Tivoli South Bay. The latter are accessible only when accompanied by reserve staff, who must obtain permission in advance.

Iona Island Access

Iona Island can be reached by car via a two-lane causeway from Route 9W across Salisbury Meadow. Parking for 15 cars is available west of the railroad on either side of the access road. An at-grade railroad crossing without signals provides access to the remainder of Iona Island and to Round Island. Access to the marshes of Salisbury Meadow is by canoe launched from the east end of the causeway. Access to Doodletown Bight and adjoining marshes north of the causeway is by canoe portaged from the wetlands south of the road or by small boat from the main stem of the river.

Excellent views of Iona Island can be seen from a number of vantage points, notably the overlook across the river on Route 6/202, which has parking for at least 15 cars. The elevation of this pull-off and the sweeping views of Iona and Round Islands make it a premier spot for observing the resting and feeding behaviors of wintering bald eagles. Several overlooks within Bear Mountain State Park also offer splendid views of Iona Island and its marshes.

Iona Island lands east of the railroad crossing are not accessible to the public at this time under regulations by the Palisades Interstate Park Commission (PIPC). Lands west of the railroad crossing are accessible and offer limited views of the marsh. A foot trail and boardwalk traverse part of the marsh and offer limited views to the public. Canoe access to the marsh is limited to reserve-guided field trips which are approved and permitted in advance by the manager of the Bear Mountain State Park. In an effort to avoid conflict with breeding bird season, these field trips are conducted only from July to September.

Piermont Marsh Access

Access to DEC lands at Piermont Marsh is via Paradise Avenue in the Village of Piermont. Parking for several dozen cars is available a short distance to the east at the beginning of Piermont Pier. DEC lands also can be reached from the pier, which extends one mile into the river and provides the northern boundary of the reserve although it is not part of it. Pedestrians can see exceptional views of the marsh, shallows and Tappan Zee.

Access to PIPC-held lands at Piermont is via a bike and foot trail in Tallman Mountain State Park along the marsh edge. A scenic overlook within the park from the north picnic area provides visual access to a large portion of the marsh. Both Piermont Pier and the bike/foot trail are level, firm ground and generally accessible to people with disabilities. Parking is available in the Village of Piermont parking area on Paradise Avenue, adjacent to the ball field and near the swimming pool in the park.

Both DEC and PIPC lands are closed during hours of darkness. All regulations on public use of state-owned tidal wetlands apply. Permission is needed from the Village of Piermont for group activities on and vehicular access to Piermont Pier.

Permitted uses at Piermont Marsh include: nature study, hiking, canoeing, boating, picnicking at day-use facilities located in adjacent Tallman Mountain State Park and mountain biking along the Tallman Mountain bike trail. Fires also are permitted but only in picnic grills. Fishing is permitted with a valid state fishing license required on tributaries to the Hudson River. Prohibited activities include: camping, swimming, hunting, trapping and operating all-terrain vehicles and personal watercraft. Collection of plants, animals, artifacts or any other materials is strictly controlled and requires one or more state and/or reserve permits.

Appendix 9

Resource Protection Authorities and Regulations Affecting Hudson River NERR Sites

Appendix 9

Resource Protection Policies and Regulatory Authorities Affecting Hudson River NERR Sites

Geology

Surface and subsurface features possessing unique geological characteristics will be protected to preserve those characteristics from unwarranted disturbance or destruction. Visitor access to these features will be controlled to insure their protection and the safety of the visitor.

Pertinent statutes, regulations and/or guidelines:

Environmental Conservation Law (ECL) Article 8 - New York State Environmental Quality Review Act

New York State Parks, Recreation, and Historic Preservation Law, Section 09-05 (lands under OPRHP and PIPC jurisdiction)

Soils

Excavation, mining or removal of loam, gravel, rock, sand, clay, coal, petroleum or minerals or alteration of topography will not be permitted except:

- As related to the collection of geological, geophysical or archaeological data under a research permit
- As necessary to restore dredge spoil islands, pre-disturbance hydrologic flows and natural vegetation communities
- As related to maintenance dredging of the Hudson River Federal Navigation Channel

Areas subject to user impact, such as trails, will be developed and maintained to minimize damage to and loss of soils through application of best-management practices. Particular care will be taken to minimize soil disturbances in the intertidal zone in and along non-tidal wetlands and watercourses and in forests and other plant communities on slopes of more than 10 percent adjoining or draining directly into tributary streams or estuarine environments.

Efforts will be made to stabilize human-induced erosion of shorelines through replanting of native supra- and intertidal vegetation. Shoreline stabilization sites will be closely monitored to determine colonization success. Generally, attempts will not be made to stabilize areas that are eroding from natural causes unless it is necessary to protect resources of unusual value. Eroding areas may not be restored if it is determined that rare and endangered species or other special

resources depend on the erosion. No dredge spoils will be deposited in the Hudson River National Estuarine Research Reserve (HRNERR.

Pertinent statutes, regulations and/or guidelines:

Best Management Practices for controlling non-point source pollutants

Executive Law, Article 42 - Waterfront Revitalization and Coastal Resources Act (WRCRA) (Policy 37)

Soil and Water Conservation District Law

Watershed/Hydrology

There will be no human activities or uses of reserve sites that are significantly detrimental or adverse to the maintenance, improvement or conservation of existing surface and ground water supplies and quality. Efforts will be made to maintain and, where necessary, improve existing water quality through consistency reviews and substantive comment on projects outside the reserve. These efforts will seek to prevent or mitigate potential impacts on reserve water quantity and quality.

Spill contingency plans will be incorporated into management planning to ensure a high level of protection for tidal habitats within the reserve. These plans will be reviewed by DEC's Spill Response Unit staff and approved by the reserve manager.

There will be no further restrictions of water movements in either the estuarine environment or in upland streams, ponds and pools. Streambeds and channels will be preserved in their natural state. Efforts will be made to maintain railroad bridges and culverts clear of obstructions. Water control structures, dams, impoundments, breakwaters and canals will not be built, with the exception of minor (and generally temporary) structures for the purpose of scientific research and monitoring. No activities will be conducted on reserve sites that will significantly alter natural water level, reduce flow or both.

Permission for exceptions to this policy may be granted on a case-by-case basis, generally for approved applied research or wetland restoration projects. Restoration of tidal circulation may be pursued (with appropriate environmental quality reviews) where additional culverts or larger railroad bridge openings are needed to restore or maintain functional values of the reserve's tidal wetlands.

Pertinent statutes, regulations, and/or guidelines:

ECL Article 15, Title 5 - Protection of Water

ECL Article 17, Title 8 - State Pollution Discharge Elimination System

ECL Article 24 - Freshwater Tidal Wetlands Act

ECL Article 25 - Tidal Wetlands Act

Federal Clean Water Act. Section 404

Pesticides and Herbicides

The use of pesticides and herbicides will be minimized to prevent contamination of reserve environments and will be used only as part of an approved management-plan activity. Persistent chemicals will not be used. Chemicals will be used only where their use results in no significant impact on non-target organisms, as judged by agency natural resources staff in consultation with the reserve manager.

Railroads and other right-of-way owners will be encouraged to use integrated pest management techniques in or near reserve sites or hand or mechanical harvesting.

Pertinent statutes, regulations and/or guidelines:

ECL Article 33

ECL Article 9, Title 13 - Forest Insect and Disease Control

Air Quality

Activities that have the potential to cause air pollution exceeding New York State air-quality standards are forbidden in the reserve.

Pertinent statutes, regulations and/or guidelines:

ECL Article 19 - Air Pollution Control

Executive Law, Article 42 - WRCRA (Policy 41)

Wetlands

All tidal and non-tidal wetlands located within or along reserve boundaries shall be protected in a natural condition. Wetlands include swamps, freshwater and brackish marshes, unvegetated intertidal sand and mud flats and submerged shallows to a depth of six feet at low tide. For the purpose of this policy, there is no minimum size limit for wetland definition. Generally, no wetland, pond or waterway shall be filled. On a limited basis, the reserve manager will consider

exceptions to this policy; for instance, under circumstances that require wetland filling to assure the integrity of the reserve. Any such activities will be subject to the requirements of the State Environmental Quality Review Act (SEQRA) and other applicable authorities.

Efforts will be made to restore wetlands that have been filled, altered as a result of human activities or invaded by non-native species or Phragmites to the extent feasible, practicable and beneficial for the maintenance and protection of special biological resources. Detailed restoration plans are described for each reserve site later in this chapter.

Pertinent statutes, regulations and/or guidelines:

ECL Article 15, Title 5 - Protection of Water (all sites)

ECL Article 25 (Piermont Marsh)

ECL Article 24 (Iona Island, Tivoli Bays, Stockport Flats)

Federal Clean Water Act. Section 404 and 401

Executive Law, Article 42 - WRCRA (Policies 7, 35 and 44)

Vegetation Management

Management efforts will seek to maintain the upland and wetland ecosystems in natural states that are within the natural range of variability exhibited by similar, relatively undisturbed ecosystems in the region. Vegetation management policy will vary according to land use types at reserve sites. In no cases will clear cutting be allowed.

Sensitive areas, such as wetlands, stream and wetland buffers, steep slopes, scenic landscapes and other areas in need of protection from inappropriate or excessive use, will have a limited management policy. Upland vegetation management will be limited to pruning and cutting to promote safety on roads and trails, maintain or establish trails or conduct research that will have limited or no impact on tidal wetlands. Forest resources will be conserved and protected to provide wetland and tributary stream buffers, wildlife habitat and corridors, erosion control and a variety of other beneficial functions. Wetland vegetation management may require public use controls to prevent damage. Vegetation management activities to restore degraded wetlands may be employed as specified and consistent with other policies in this management plan.

For areas where there is a yield of forest or wildlife and/or dispersed recreation, such as hiking, bird watching or hunting, management strategies will be more active. Vegetation may be managed through selective thinning to control exotic invasions or to improve species diversity and stand health to restore upland ecosystems. Old fields may be maintained through mowing or controlled burns to provide habitat for a variety of species requiring open-field habitats.

Areas within reserve sites requiring a high degree of protection, such as natural areas, rare species habitats and historical and archaeological sites, will be governed by the attributes and management needs of the unique resource(s) within these areas. In some areas, the resource(s) may dictate aggressive control of vegetation (e.g., Nutten Hook Ice House); in others, vegetation management will be minimized.

For areas within reserve sites containing developed land, a variety of vegetation management strategies may be undertaken to maintain active areas, including mowing, pruning and selective thinning.

For all sites within the reserve, control of outbreaks of forest insect pests, such as gypsy moth and hemlock woolly adelgid, will be at the discretion of the agency with jurisdiction, provided control methods conform to the pesticides and herbicides policy. In general, outbreaks will be allowed to run their natural course; however, controls may be used to protect important ecological areas. In addition, for all sites, land managers, in consultation with reserve staff, will develop site-specific strategies for responding to catastrophic events such as floods or hurricanes, including prescription of salvage and clean-up activities.

Pertinent statutes, regulations, and/or guidelines:

Forest Harvesting Best Management Practices (all sites)

ECL Article 9

Executive Law, Article 42 - WRCRA (Policy 7)

Wildlife

Wildlife is defined as the wild, introduced and/or exotic vertebrate and invertebrate animals that appear as residents, transients or migrants at reserve sites. In general, balanced wildlife populations will be promoted through the protection of habitats and environmental quality in the reserve, rather than the implementation of species management plans. Occasionally, wildlife management plans will be required for species that are considered to be a threat to the ecological integrity of existing native communities within the reserve or for rare and endangered species which would be at risk without management. In these instances, reserve staff and wildlife managers will work cooperatively with the involved state agency to develop such a plan.

Public access to key habitats for endangered species of wildlife will be restricted during critical periods to minimize disturbance of affected populations. Research, education and/or management (including harvesting) activities must be conducted under a valid New York State Scientific Collector's permit or New York State hunting, fishing or trapping license. Commercial harvesting of fish and wildlife is addressed in the industrial and commercial activities section of this plan.

Pertinent statutes, regulations, and/or guidelines:

ECL Article 11 - Fish and Wildlife

ECL Article 13 - Marine and Coastal Resources

Executive Law, Article 42 - WRCRA (Policies 8 and 35)

Endangered and/or Threatened Species and Communities

Areas within reserve sites identified by the New York Natural Heritage, the Nature Conservancy or others as possessing endangered, threatened or rare elements--including plant and animal species or communities and other regionally rare elements and taxa--shall be managed to preserve and protect these resources, generally by restricting public access to these areas. Specific management strategies may be required to address life history and habitat requirements. The presence of such elements shall not necessarily preclude all other continued or proposed uses of an area. The flora and fauna at reserve sites will be surveyed, monitored and managed in conjunction with the New York Natural Heritage Program and other involved agency staff.

Pertinent statutes, regulations, and/or guidelines:

Federal Endangered Species Act

ECL Article 11, Title 5

ECL Article 9, Title 15 - Removal of Evergreen Trees and Protected Plants

Exotic and Invasive Species

Exotic and invasive plant and animal species will be discouraged to the extent practicable in core tidal wetland areas. Reserve staff and other involved agency partners will consider ways to minimize the spread of these species through reduction of existing populations and recruitment sources and incorporate such actions into research and monitoring efforts where feasible. Efforts will be made to avoid the creation of habitat conditions conducive to their spread, such as disturbed soils.

Pertinent statutes, regulations and/or guidelines: *ECL Article 11, Title 5*

Structures, Roads and Trails

In all but developed sections of reserve sites, no new buildings, facilities, structures, piers, roads or trails will be constructed, except those accessory to research, education, administration and naturalistic uses of the reserve site. Bird blinds and tree stands are considered to be temporary structures linked to traditional hunting activities that are allowed unless prohibited by regulations. In developed areas, other construction may be considered, provided it is accessory to the use of the lands for recreation, visitor centers, administration and/or maintenance. Such construction may be undertaken by the jurisdictional agency only after the environmental impact of any such construction is assessed under the SEQRA, as appropriate, and the action is approved for consistency with the management plan.

Removal of existing structures will be assessed for environmental impact. With the exception of the illegally constructed squatters' cabins at Stockport, there will be no compulsion to remove existing structures.

Pertinent statutes, regulations and/or guidelines:

ECL Article 8 - New York State Environmental Quality Review Act

National Historic Preservation Act

ECL Article 9, Title 3 - Use of Lands and Forests

Signs and Billboards

Display of signs, billboards or other advertisements will not be permitted on or above reserve sites except to identify the state jurisdiction; to provide notice of the designation as part of the Hudson River National Estuarine Research Reserve (HRNERR); to post rules and regulations; to indicate trail locations and destinations, and/or to interpret the natural and cultural history of the site(s).

Pertinent statutes, regulations and/or guidelines:

ECL Articles 3, 9, 11, and 49

Fire

Accidental and natural fires will be controlled where feasible in accordance with applicable state regulations. No fires shall be permitted at reserve sites, with the exception of controlled burns in accordance with DEC prescribed-burns regulations that are part of an approved habitat management action. Fires also may be permitted in fireplaces or grills in developed sections of reserve sites.

Pertinent statutes, regulations and/or guidelines:

OPRHP Rules and Regulations, Part 377

ECL Article 9, Title 11 - Forest Fire Control Trash, Rubbish and Waste

New York State has a carry-in/carry-out policy on public land. No soil, trash, ashes, garbage, debris, vehicles, appliances, hazardous waste or other offensive materials shall be dumped or deposited on reserve sites. Any such materials that have been deposited illegally will be removed expeditiously. Efforts will be made by enforcement personnel to trace the source of such materials and to compel their removal. Railroads and right-of-way owners will not dispose of railroad ties or other debris in the reserve.

Pertinent statutes, regulations and/or guidelines:

OPRHP Rules and Regulations, Part 375

ECL Article 9, Title 3 - Use of Lands and Forests (DEC lands)

Vehicles

No motorized vehicles will be operated within the reserve, except on access roads where expressly permitted by the jurisdictional agency. All-terrain vehicles are prohibited on all OPRHP and PIPC lands and in DEC wildlife management areas. Motorized boats are not permitted in the Tivoli Bays, except as specifically permitted by posted notice. Personal watercraft are not permitted at any reserve site.

Pertinent statutes, regulations and/or guidelines:

OPRHP Rules and Regulations, Part 375

ECL Article 11

Archaeological and Historical Resources

Reserve sites will be inventoried, as resources permit, to locate sites and objects possessing prehistoric and/or historic significance, and plans to protect such sites and objects shall be incorporated into management planning. Research, educational and management activities which may affect significant sites or objects shall require review and approval by appropriate authorities.

Pertinent statutes, regulations and/or guidelines:

National Archaeological Resource Protection Act

National Historic Preservation Act

OPRHP NYS Park, Recreation, and Historic Preservation Law

New York State Education Law 233

ECL Article 9, Title 3 - Use of Lands and Forests

ECL Article 45 - State Nature and Historical Preserve Trust (Tivoli Bays)

Executive Law, Article 42 - WRCRA (Policy 23)

Collection of Natural, Historical and/or Cultural Resources

No plant, animal, mineral or fossil specimens or historic and prehistoric artifacts may be collected at the reserve without applicable state or federal permits, including a reserve research permit. Use of metal detectors is prohibited. The gathering of natural materials for camouflaging hunting blinds is generally allowed but discouraged; it is also prohibited where posted.

Pertinent statutes, regulations and/or guidelines:

National Archaeological Resource Protection Act

NYS Education Law 233

ECL Article 9, Title 3 - Use of Lands and Forests

Habitat Manipulation

Habitat manipulation activities for research purposes will not be permitted if those activities or their resulting short- and long-term consequences have the potential to compromise the representative character and integrity of the reserve or to adversely affect reserve resources.

According to NOAA regulations, habitat manipulation for resource management purposes is not permitted within the reserve except for:

- Protection of public health
- Preservation of sensitive, natural, cultural or historical resources which have been listed or are eligible for protection under relevant state or federal authorities
- Restoration of degraded areas to improve the representative character and integrity of the reserve
- Development or improvement of access, consistent with other policies in this section

Manipulations for the purposes of restoration may be allowed under policies for soil, hydrology, wetlands, vegetation, wildlife and fire management, and these may provide opportunities for research.

Pertinent statutes, regulations and/or guidelines:

National Estuarine Research Reserve System Regulations, CFRR, Part 921

National Environmental Policy Act

Executive Law, Article 42 - WRCRA (Policy 7)

Industrial and Commercial Activities

Private and commercial activities are generally not allowed in the reserve; however, approvals may be obtained where the commercial activity is in conjunction with or in support of reserve activities, including such activities as natural history courses, authorized concessions for reserve events or vegetation management. No restrictions apply to activities associated with the exercise of navigation rights, such as commercial fishing and kayaking.

Pertinent statutes, regulations and/or guidelines:

ECL Article 9 - Fish and Wildlife

ECL Article 13 - Marine and Coastal Resources

Executive Law, Article 42 - WRCRA (Policy 7)

Appendix 10 Public Comments and Responses

APPENDIX 10 PUBLIC COMMENTS AND RESPONSES

Management Plan Review Process

This Revised Management Plan was developed with input gathered from a variety of sources. The planning was informed by many interactions and conversations with citizens, partners, and colleagues at New York State agencies, NOAA, and other national estuarine research reserves on a wide variety of topics. Although too numerous to name here, many key partners are identified in chapters 4 through 8. Needs assessments performed by the Hudson River Estuary Training Program and reviews by members of the NOAA Coastal Training Program Oversight Committee shaped and improved the training program. Ongoing work with the Hudson River Estuary Program and its subcommittees, especially the River Habitats Subcommittee and the Fish Habitats Working Group, have similarly shaped the research and monitoring programs.

In addition, comments on a draft of the plan were solicited and received from staff of NOAA and the state agencies that administer the lands within the Reserve. These comments were addressed and resulted in the Draft Revised Management Plan. A 30-day public comment period was announced in the Federal Register and the Poughkeepsie Journal, and the draft plan was made available on a web site. In addition, the Reserve emailed notice of the opportunity to review this document to over 80 state agency staff, partners and conservation interests, and citizens. All comments were addressed appropriately.